## WEDNESDAY, FEBRUARY 28, 1973

WASHINGTON, D.C.

Volume 38 ■ Number 39

Pages 5323-5447

#### PART I

(Part II begins on page 5385)



## HIGHLIGHTS OF THIS ISSUE

This listing does not affect the legal status of any document published in this issue. Detailed table of contents appears inside.

SUBSCRIBERS ARE ASKED TO FURNISH INFORMA-TION ABOUT DELIVERY DATES OF FEDERAL REGISTER. 5383

ENVIRONMENT—EPA list of impact statements for period from 1–19 through 1–31–73.	d 5366
PRESERVATION OF HISTORIC PLACES—Interior Dept. e. pands National Register for grants-in-aid program an adopts procedures for compliance (2 documents)	d
LAW BOOKS—FTC proposed guides on advertising an marketing requirements; comments by 5–29–73	d 5351
OFFICIAL DRUG NAMES—FDA adopts changes and add tions; effective 3–30–73	5343
CONSTRUCTION GRANTS—EPA procedures applicable to wastewater treatment for FY 1973; effective 2–28–73	5329
RADIATION CONTROL—FDA proposals on standards an policies concerning assembly of diagnostic X-ray equipment (2 documents); comments by 4–30–73.	)-
BIOLOGICAL PRODUCTS—FDA requests data on certai vaccines and toxoids (2 documents)	n 58, 5359
FALLOUT SHELTERS—DoD regulations on development use, marking and stocking at departmental installations.	5344
FOOD ADDITIVES—FDA establishes tolerances for residues of phosalone for dried prunes and raisins; effective 2–28–73	e
ASCS LOANS AND PURCHASES—USDA rules on non compliance with program; effective 2-28-73	

(Continued Inside)

#### HIGHLIGHTS-Continued

FEED GRAIN DONATIONS TO CERTAIN INDIAN TRIBES— USDA announcement	5357
PESTICIDE CHEMICALS-	
EPA proposes tolerance residues for ethephon on cran- berries	5365
EPA notice of petition withdrawal.	5366
EPA establishes tolerance residues for phosalone and cycloheximide on certain fruits (2 documents); effective 2–28–73.	5 5337
EPA exempts Bacillus thuringiensis from tolerance requirement; effective 2–28–73	5337
AVIATION RADIO SERVICES—FCC proposal to permit the use of certain frequency bands by ship and survival craft stations and EPIRB's; comments by 4–6–73	5368
LIFESAVING EQUIPMENT—DoT proposal to require EPIRB's on certain inspected vessels; comments by 4–30–73	5338
ENVIRONMENT—AEC notice of rule making hearing on	5351

#### MEETINGS-

VA: Special Medical Advisory Group; 3-26 and 27-73	5372
DoD: Wage Committee 3-6, 3-13, 3-20 and 3-27-73	5355
U.S. Air Force Academy Advisory Council, Plenary Session, 3–8 and 9–73	5355
USDA: Descanso District Grazing Advisory Board, 3-6-73	5356
Candor Advisory Committee, 4-11-73	5356
Interior Dept.: Western Regional Advisory Committee, 3-9-73	5356
Minute Man National Historical Park Advisory Com- mission, 3–10–73	5355
NASA: Life Science Committee, 3–12 and 13–73 EPA: Petrochemical Industry Advisory Committee, 3–	5369 5368
22-73 HEW: National Advisory Committee meetings for the month of March	5359
General Research Support Program Advisory Committee, 3–1 and 2–73	5360
Cancer Treatment Advisory Committee, 3–1 and 2–73	5360
DoT: Youths Highway Safety Advisory Committee; 3-3-73	5361

# federal register



Published daily, Monday through Friday (no publication on Saturdays, Sundays, or on official Federal holidays), by the Office of the Federal Register, National Archives and Records Service, General Services Administration, Washington, D.C. 20408, under the Federal Register Act (49 Stat. 500, as amended; 44 U.S.C., Ch. 15) and the regulations of the Administrative Committee of the Federal Register (1 CFR Ch. 1). Distribution is made only by the Superintendent of Documents, U.S. Government Printing Office, Washington, D.C. 20402.

The Pederal Register provides a uniform system for making available to the public regulations and legal notices issued by the Executive Branch of the Federal Government. These include Presidential proclamations and Executive orders and Federal agency documents having general applicability and legal effect, documents required to be published by Act of Congress and other Federal agency documents of public interest.

The Pederal Register will be furnished by mail to subscribers, free of postage, for \$2.50 per month or \$25 per year, payable in advance. The charge for individual copies is 20 cents for each issue, or 20 cents for each group of pages as actually bound. Remit check or money order, made payable to the Superintendent of Documents, U.S. Government Printing Office, Washington, D.C. 20402.

There are no restrictions on the republication of material appearing in the Federal Register.

# Contents

STREET, STUDY STATE

CHARLEST PARTY CONTROL STATE OF THE STATE OF					
ADVISORY COUNCIL ON HISTORIC PRESERVATION		COMMERCE DEPARTMENT		FEDERAL RESERVE SYSTEM	
Notices		See National Oceanic and Atmos-		Notices	
National Register of Historic	4	pheric Administration.		Acquisitions of banks:	
Places; protection of properties;		DEFENSE DEPARTMENT		First International Bancshares,	5369
procedures for compliance	5388	See also Air Force Department.		Florida Bancorp, Inc	5369
AGRICULTURAL STABILIZATION AI	ND	See also All Porce Department.		FEDERAL TRADE COMMISSION	
CONSERVATION SERVICE	10	Rules and Regulations		Proposed Rule Making	
Rules and Regulations		Development, use, marking and	E244	Proposed guides for the law book	
Authority to make payments when		stocking of fallout shelters Test and evaluation of defense	5344	industry; opportunity to present	
there has been a failure to com-		systems	5346	written views, suggestions, ob-	
ply fully with the program	5340	Notices		jections, or pertinent informa-	core
AGRICULTURE DEPARTMENT		Department of Defense Wage		tion	5351
See also Agricultural Stabilization		Committee; closed meetings	5355	FISH AND WILDLIFE SERVICE	
and Conservation Service; Ani-		ENVIRONMENTAL PROTECTION LO	FNOV	Rules and Regulations	
mal and Plant Health Inspec- tion Service; Forest Service;		ENVIRONMENTAL PROTECTION AG	ENCY	Back Bay National Wildlife Ref- uge, Va.; public access, use, and	
Packers and Stockyards Admin-		Rules and Regulations		recreation	5339
istration; Rural Electrification		State and local assistance; grants		FOOD AND DRUG ADMINISTRATION	1
Administration.		for construction of treatment	5329	Rules and Regulations	
Notices		Tolerances for pesticide chemicals	0020	Food additives permitted in food	
Certain Indian tribes located in New Mexico; feed grain dona-		in or on raw agricultural com-		for human consumption:	
tions	5357	modities:	CHEST.	Bromated vegetable oil	5342
	THE STATE OF	CycloheximidePhosalone	5336	PhosaloneOfficial names of drugs; additions,	5343
AIR FORCE DEPARTMENT Notices		Viable spores of microorganism	9991	deletions, and changes in listing	
United States Air Force Academy;		Bacillus thuringiensis Ber-		of names	5343
meeting	5355	liner	5337	Proposed Rule Making	
ANIMAL AND PLANT HEALTH INSPEC		Notices		Control of electronic product radi-	
SERVICE SERVICE	CHON	Amchem Products, Inc.; filing of		ation; assembly of diagnostic X-ray systems	5349
Rules and Regulations		petition regarding pesticide	122.00	Rebuilding and reassembly of di-	0049
Overtime services relating to im-		chemical Ciba-Geigy Corp.; withdrawal of	5365	agnostic X-ray equipment	5349
ports and exports: commuted		petitions regarding pesticide		Notices	
traveltime allowances	5340	chemical and food additive	5366	Biological products; safety, effec-	
ATOMIC ENERGY COMMISSION		Environmental impact statements;		tiveness, and labeling review; request for data information:	
Proposed Rule Making		availability of agency com- ments	5366	Bacterial vaccines and toxoids	
Environmental effects of trans-		Petrochemical Industry Advisory	0000	with standards of potency,	
portation of fuel and waste		Committee; meeting	5368	single or in combination	5358
from nuclear power reactors;	5051	FAULDONIA PARTY CONTRACTOR CONTRACTOR		Viral vaccines, single or in com- bination, and rickettsial vac-	
Notices	5351	ENVIRONMENTAL QUALITY COUNCI	L	cines	5359
Consolidated Edison Co. of New		Notices		FOREST SERVICE	No. of the last of
10rk, Inc.; order extending		Environmental impact statements:		Notices	
completion date	5361	public availability	5362	Meetings:	
Northern States Power Co : estab-		FEDERAL AVIATION ADMINISTRATIO	ON	Condor Advisory Committee	5356
lishment of Atomic Safety and		Rules and Regulations		Descanso District Grazing Ad-	FOFA
Licensing Board	5361	Control zones and transition areas,		visory Board	5356
CIVIL AERONAUTICS BOARD		alterations (2 documents)	5341	GENERAL SERVICES ADMINISTRATIO	ON
Notices		Terminal control area, designa-	- Die	Rules and Regulations	
Hearings, etc.:		tion Transition areas, alteration or	5342	Public contracts and property	
Allegheny Airlines, Inc.; cor-	YESES	designation (2 documents)	5342	management; implementation of Federal Information Proc-	
Continental Air Lines, Inc.; cor-	5361	Entre of the Control		essing Standards Publications	
*CCHOIL	5362	Proposed Rule Making			5337
and Air Lines of Spoin	5362	Control area; alteration	5350	GEOLOGICAL SURVEY	
International Air Transport As- sociation; correction	5000	FEDERAL COMMUNICATIONS		Notices	
Western Air Lines, Inc.	5362 5362	COMMISSION		Stanislaus River Basin, California;	
COAST GUARD	5002	Nationa		cancellation of powersite:	
		Notices Program - length commenciates			5355
Rules and Regulations		Program - length commercials; statement of commission posi-		HEALTH, EDUCATION, AND WELFAR	E
Lifesaving equipment; inflatable		43	5368	DEPARTMENT	
Notices	5338	FEDERAL REGISTER OFFICE	1000000	See Food and Drug Administra-	
Baltimore & Ohio Pattern		Notices		tion; Health Services and Men- tal Health Administration; Na-	
		Delivery of the Federal Register;		tional Institutes of Health,	
ing proposed bridge alteration	5361	request for information	5383	(Continued on next page)	
				5325	
				3020	

#### CONTENTS

HEALTH SERVICES AND MENTAL HEALTH	MANPOWER ADMINISTRATION	NATIONAL PARK SERVICE Notices	
	Rules and Regulations	Meetings:	
National advisory bodies; meet-	Disaster unemployment assist- ance, definition of week of un- employment 5342	Minute Man National Historical Park Advisory Commission 535	55
ings 5359	The second secon	Western Regional Advisory	
INTERIOR DEPARTMENT	NATIONAL AERONAUTICS AND SPACE ADMINISTRATION	Committee 535 National Register of Historic	
See also Advisory Council on His- toric Preservation; Fish and	Notices	Places; listing 538	36
Wildlife Service; Geological Survey: Land Management	Life Sciences Committee; meet- ing 5369 Space Science and Applications	NATIONAL TECHNICAL INFORMATION SERVICE	
Bureau; National Park Service.	Steering Committee; establish-	Notices Government-owned inventions;	-22
Notices Statements of changes in financial	ment of Ad hoc Subcommittee for Evaluation of Pioneer Venus	availability for licensing 533	57.
interests: John E. Ford, Jr. 5356	Flight Experiment Proposals 5370	PACKERS AND STOCKYARDS ADMINISTRATION	
E. E. Wall 5356	NATIONAL CREDIT UNION ADMINISTRATION	Notices	
INTERSTATE COMMERCE COMMISSION	Rules and Regulations	Perkins Auction et al.; proposed posting of stockyards; correc- tion 53	277
Notices	Insured loans to student mem- bers in eligible higher education	RURAL ELECTRIFICATION 53	31
Assignment of hearings 5372 Fourth section applications for	or vocational institutions; tech- nical change 5341	ADMINISTRATION	
relief 5372 Motor carriers:	NATIONAL HIGHWAY TRAFFIC SAFETY	Notices Associated Electric Cooperative,	
Alternate route deviation no- tices 5373	ADMINISTRATION Rules and Regulations	Inc.; final environmental state- ment 53	57
Applications and certain other proceedings 5373	Consumer information; defini-	SECURITIES AND EXCHANGE	
Board transfer proceedings 5375	Lamps, reflective devices, and	COMMISSION Notices	
Filing of intrastate applica-	associated equipment 5338 Notices	Hearings. etc.:	70
Temporary authority applica- tions (2 documents) 5375, 5380	Youths Highway Safety Advisory	Corporate Enterprises, Inc 53 Delmarva Power & Light Co 53	71
Nationwide Auto Transporters,	Committee; public meeting 5361	SELECTIVE SERVICE SYSTEM	
Inc.; notice of filing of petition 5381	NATIONAL INSTITUTES OF HEALTH	Notices	
St. Johnsbury and Lamoille County Railroad; rerouting and diversion of traffic	Notices Meetings:	Random selection sequence for in- duction of registrants; lottery	371
diversion of trainc osoa	Cancer Treatment Advisory	drawing	96
LABOR DEPARTMENT	General Research Support Pro-	TRANSPORTATION DEPARTMENT See Coast Guard; Federal Aviation	
See Manpower Administration.	gram Advisory Committee 5360	Administration; National High- way Traffic Safety Administra-	
LAND MANAGEMENT BUREAU	NATIONAL OCEANIC AND ATMOSPHERIC	tion.	
Rules and Regulations	ADMINISTRATION	VETERANS ADMINISTRATION	
Washington; withdrawal for na- tional forest rock pit 5338	Notices Groundfish fisheries; closure of	Notices	070
Notices	season 5357	Special Medical Advisory Committee:	372
Wyoming; opening lands to small tract application 5358	John William Aker; loan appli- cation 5357		372

## List of CFR Parts Affected

The following numerical guide is a list of the parts of each title of the Code of Federal Regulations affected by documents published in today's issue. A cumulative list of parts affected, covering the current month to date, appears following the Notices section of each issue beginning with the second issue of the month. In the last issue of the month the cumulative list will appear at the end of the issue.

A cumulative guide is published separately at the end of each month. The guide lists the parts and sections

7 CFR 354	5340	16 CFR PROPOSED RULES:		41 CFR 101–32	5337
791	5340	256	5351	43 CFR	
10 CFR		20 CFR		Public Land Orders:	E220
Proposed Rules:	5951		5342	46 CFR	5338
12 CFR	2221	21 CFR 121 (2 documents) 5342,	E949	160	5338
(12) (12) (12)	5341	138		49 CFR	
14 CFR		PROPOSED RULES: 278 (2 documents)	5349	571	20000000
71 (5 documents) 5341, PROPOSED RULES:	5342	32 CFR		575	5338
71	5350	188	5344 5346	50 CFR 28	5339
		40 CFR			
		355336,	5329 5337		

## REMINDERS

(The items in these lists were editorially compiled as an aid to FEDERAL REGISTER users. Inclusion or exclusion from these lists has no legal significance. Since these lists are intended as reminders, they do not include effective dates, comment deadlines, or hearing dates that occur within 14 days of publication.)

#### Rules Going into Effect Today

Page No. and Date

HEW-Revised Form HEW 315, negotiated cost-reimbursement contract, for use by educational institutions and non-25387; profit organizations..... 11-30-72

SEC-Disclosure of unusual charges and credits to income 2446; 1-26-73

#### Next Week's Hearings

#### MARCH 5, 1973

EPA-Proposed transportation control plan for the Los Angeles area. Held 2194 in Los Angeles, Calif... 1-22-73; 3085, 2-1-73

DoT-National Transportation Safety Board investigation of plane crash which occurred near Miami, Fla., on December 29, 1972. Held at Miami 2784, 1-30-73; Springs, Fla. 4430, 2-14-73

#### MARCH 6, 1973

TARIFF-Unfair competition in the importation of certain writing instruments and nibs therefor 1-9-73

#### MARCH 8, 1973

EPA-Proposed transportation control plan for the Los Angeles area. Held in Riverside, Calif 2194, 1-22-73; 3085, 2-1-73

COAST GUARD-Proposed alteration of Seaboard Coast Line Railroad Co. Bridge, Savannah, Ga. Held in Sa-3423; 2-6-73 vannah, Ga

#### MARCH 10, 1973

EPA-Proposed transportation control plan for the Los Angeles area. Held in Long Beach, Calif. 2194. 1-22-73; 3085, 2-1-73

#### Next Week's Deadlines for Comments MARCH 6, 1973 on Proposed Rules

#### MARCH 5, 1973

EPA-Emission Control, Action Programs, preparations, adoption, and submittal of implementation plans 3083; 2-1-73

FAA-Establishment of new control zone at Livermore Municipal Airport. Livermore, Calif .... 3201: 2-2-73 Parachute jumping; authorization requirement 23458; 11-3-72 Transition areas:

Alteration in Fort Smith, Ark., ter-3200; 2-2-73 minal areas. Designation at Henryetta, Okla. 3201; 2-2-73

FDA-Exemption of certain artists' supplies from hazardous substances 799: 1-4-73 list.

FTC—Preservation of consumers claims and defenses... 892; 1-5-73 HEW-Special types and methods of procurement from Indians 3072:

2-1-73 HEW-Education Office-Basic Education Opportunity Grants Program; family contribution schedule 3228; 2-2-73

HEW-Social and Rehabilitation Service-Dependent children of unemployed fathers under the AFDC program. 3200; 2-2-73 First published at 49; 1-3-73

JUSTICE—BNDD—Bulk manufacturer of Pantopon, also known as mixed alkaloids of opium; application 3195; 2-2-73

LABOR-Affirmative Action Program; nonconstruction activities of construction contractors 3071; 2-1-73

. LAWRENCE SEAWAY DEVELOP-MENT CORP.—Revision of seaway regulations and rules 3087; 2-1-73

VA-Definition of "wife" and "widow" for purpose of dependents' educational assistance 3203; 2-2-73

AGRI-APHIS-Chitterling product. 1746: 1-18-73

COAST GUARD-Drawbridge operations: Menominee River, Wis..... . 2466: 1-26-73

Spa Creek, Md ..... 2644; 1-26-73

FDA-Prescription drugs; bioavailability requirements ...... 885; 1-5-73

LABOR-OSHA-Approved State plans for enforcement of State Standards concerning other Federal jurisdic tions 4412; 2-14-73

#### MARCH 7, 1973

AEC-Nuclear Energy Liability Policy; financial protection requirements and 3336: indemnity agreements... 2-5-73

EPA-Approval and promulgation of implementation plans 3526; 2-7-73

#### MARCH 9, 1973

ASCS-Marketing quota review committee areas of venue in several 3986; 2-9-73 States

CCC-Dry edible beans; loan and purchase program for 1973 crop.... 3607; 2-8-73

-Peanuts; loan and purchase pro-4408: 2-14-73 gram.....

FAA-Alteration of control zone and transition area at Emporia, Kans. 3525; 2-7-73

-Designation of transition area at Marshall, Tex ...... 3525; 2-5-73

FDA-Quality standards for bottled water 1019; 1-8-73

FHA-Civil rights compliance review-3516; 2-7-73

NOAA—Northwest Atlantic commercial 3517; 2-7-73 fisheries.....

# **Rules and Regulations**

This section of the FEDERAL REGISTER contains regulatory documents having general applicability and legal effect most of which are keyed to and codified in the Code of Federal Regulations, which is published under 50 titles pursuant to 44 U.S.C. 1510.

The Code of Federal Regulations is sold by the Superintendent of Documents. Prices of new books are listed in the first FEDERAL REGISTER issue of each month.

# Title 40—Protection of Environment CHAPTER I—ENVIRONMENTAL PROTECTION AGENCY SUBCHAPTER D—GRANTS

# PART 35—STATE AND LOCAL ASSISTANCE Grants for Construction of Treatment Works

The Federal Water Pollution Control Act Amendments of 1972 authorize the award of construction grants for waste treatment works which constitute a contractual obligation of the United States for payment of the Federal share of the construction costs of such projects. Regulations to implement this grant/contract authority are hereby promulgated,

Previous construction grant regulations (40 CFR 35.800 et seq.) are applicable to previously awarded construction grants and will remain in effect. The new regulations hereby promulgated establish policies and procedures applicable only to construction grant awards from fiscal year 1973 and later contractual obligation authority.

A summary of the grant process for contract authority grants is contained within the regulations (40 CFR 35.903). While new procedures and requirements are established pursuant to title II of the new statute, an effort has been made to conform the new grant system to the former method of awarding grants to provide for as smooth a transition as possible and also to permit funding without delay of meritorious applications already forwarded to State and EPA Regional Offices,

Section 201(g)(3) of the new Act requires that no grant be awarded after July 1, 1973 unless the applicant satisfactorily demonstrates that the sewer collection system discharging into the works is not subject to excessive infiltration and section 201(g) (4) authorizes Pederal assistance for sewer system evaluation studies necessary to determine whether there is excessive infiltration. Procedures to permit Federal assistance under these requirements as a part of the usual construction grant process are incorporated in these regulations and will be applicable to grants awarded after June 30, 1973.

Separate regulations will be promulgated to implement the provisions of section 206 of the Federal Water Pollution Control Act Amendments of 1972.

Interested parties are encouraged to submit written comments, views, or data concerning the interim regulations promulgated hereby to the Director, Grants Administration Division, Environmental Protection Agency, Washington, D.C. 20460, All such submissions received on or before April 30, 1973 will be consid-

ered prior to promulgation of final construction grant regulations. Suggestions for changes to EPA regulations promulgated in this Subchapter are solicited on a continuous basis pursuant to 40 CFR 30.106.

Effective date. The interim construction grant regulations promulgated hereby shall become effective on February 28, 1973. All Environmental Protection Agency contract grant authority construction grants pursuant to Public Law 92–500 shall be subject to these interim grant regulations. It is necessary that these regulations take effect prior to a 30-day period after promulgation because of the necessity to expedite award of construction grants in order to meet water quality requirements,

## WILLIAM D. RUCKELSHAUS, Administrator.

FEBRUARY 23, 1973.

Part 35 of title 40 is amended by reserving Subpart D and adding Subpart E which contains the material formerly codified as Subpart D (37 FR 26282, Dec. 8, 1972).

#### Subpart D-[Reserved]

#### Subpart E—Grants for Construction of Treatment Works—Federal Water Pollution Control Act Amendments of 1972

35,900	Purpose.
35.901	Authority.
35.903	Summary of construction grant
	program.
35.905	Definitions.
35.905-1	The Act.
35.905-2	Combined sewer.
35.905-3	Construction.
35.905-4	Excessive infiltration/inflow.
35.905-5	Infiltration.
35.905-6	Inflow.
35.905-7	Infiltration/inflow.
35.905-8	Interstate agency.
35.905-9	Municipality.
35.905-10	Project,
35.905-11	Sanitary sewer.
35.905-12	State.
35.905-13	State agency.
35.905-14	Storm sewer.
35.905-15	Treatment works.
35.908	Advanced technology and accele-
	rated construction techniques,
35.910	Allocation of funds,
35.910-1	Allotment.
35.910-2	Reallotment.
35.915	State determination and certifica-
	tion of project priority.
35.920	Grant application,
35.920-1	Eligibility.
35.920-2	Procedure.
35.920-3	Contents of application.
35.925	Limitations on award.
35.925-1	Facility planning.
35.925-2	State plan.
35.925-3	Priority certification.
35.925-4	State allocation.
35.925-5	Applicant's funding capability.
95 005 R	Darmite

	35.925-11	User charge system.
ĕ	35.925-12	Sewage collection systems.
Ø	35.925-13	Alternative techniques and tech-
ö		nology.
	35.927	Sewer system evaluation.
	35.928	User charger system [Reserved]
	35.930	Grant award.
	35.930-1	Types of grants,
	35.930-2	Grant amount.
	35.930-3	Grant term.
	35.930-4	Project scope.
	35.930-5	Grant percentgae.
	35,935	Grant conditions.
	35.951-1	Nonrestrictive specifications.
	35.935-2	Procurement.
	35.935-3	Bonding and insurance.
	35.935-4	State and local laws.
	35.935-5	Davis-Bacon and related statutes.
	35.935-6	Equal employment opportunity.
	35.935-7	Access.
	35.935-8	Supervision.
	35.935-9	Project completion.
	35.935-10	Copies of contract documents.
	35.935-11	Project changes.
	35.935-12	Operation and maintenance.
	35.940	Determination of allowable costs.
	35.940-1	Allowable costs.
	35.940-2	Unallowable costs.
	35.940-3	Costs allowable, if approved.
	35.940-4	Indirect costs.
	35.940-5	Disputes.
	35.945	Grant payments.
	35.950	Suspension or termination of grants.
	35.955	Grant amendments to increase grant amounts.
		rry: Secs. 201 through 205, 207, 210 12, and 501(a) of the Act.
		Cubanto Panantal

#### Subpart D—[Reserved]

Subpart E—Grants for Construction of Treatment Works—Federal Water Pollution Control Act Amendments of 1972

#### § 35.900 Purpose.

35.925-7

35.925-9

35.925-10

Design.

Civil rights.

Environmental review.

Operation and maintenance pro-

This subpart supplements the EPA general grant regulations and procedures (Part 30 of this chapter) and established policies and procedures for grants to assist the construction of publicly owned waste treatment works in compliance with the Federal Water Pollution Control Act.

#### § 35.901 Authority.

This subpart is promulgated pursuant to sections 201 through 205, 207, 210 through 212, and 501(a) of the Act.

## § 35.903 Summary of construction grant program.

(a) The construction of federally financed waste treatment works generally is accomplished in three steps—(1) preliminary plans and studies, (2) preparation of construction drawings and specifications, and (3) fabrication and build-

35.925-6

ing of a complete and operable treatment works. Although in most cases completion of preliminary plans and studies will be a prerequisite to award of a grant, in order to allow State and Federal officials an adequate basis to determine the merits of proposed projects, the EPA Regional Administrator may award a grant for completion of preliminary plans and studies (the first step). A grant for a project will include an initial payment for the Federal share of the unreimbursed allowable costs of completed work (e.g. preliminary plans and studies, preparation of final construction drawings and specifications); if such prior costs are within the scope of the proposed project and the grant amount certified by the State agency. In no case may a grant be awarded unless the proposed project has received a priority certification which accords with an approved State system for determining the priority of needed treatment works.

- (b) The scope of a project may include one or more construction steps and will be determined by the definition of the project in the grant application submitted to the State agency, by the scope of the project for which State priority certification is given, and finally by the scope of the project for which the Regional Administrator awards a grant. Funding of a complete treatment works may (but need not) be "split" into a project or grant for each step. The State is responsible for determining the amount and timing of Federal assistance to each municipality for which treatment works funding is needed.
- (c) Upon award of a grant under this subpart, the grantee may submit a request for payment for the unpaid Federal share of allowable project costs incurred prior to the award, and the grant shall constitute a contractual obligation of the United States to pay the Federal share of allowable project costs up to the amount approved in the grant agreement (including amendments).
- (d) No grant may be awarded under this subpart for a project for the building and erection of a treatment works (Step 3) if initiation of the project construction has occurred, that is, if a notice to proceed has been issued under a construction contract for any portion of the project work or, if notice to proceed is not required, if the construction contract has been executed.
- (e) Applications for grants and grant amendments must first be submitted to the State agency, and the State agency may then forward to the appropriate EPA Regional Administrator complete project applications or grant amendments which have been certified by the State agency as entitled to priority.
- (f) Sewage collection systems for new communities, new subdivisions, or newly developed urban areas must be addressed in the planning of such areas and must be included as a part of the development costs of the new construction in these areas; they are not to be covered under the construction grant program.

#### \$ 35,905 Definitions.

As used in this subpart, the following words and terms shall have the meaning set forth below:

#### § 35.905-1 The Act.

The Federal Water Pollution Control Act, as amended by the Federal Water Pollution Control Act Amendments of 1972 (Public Law 92-500).

#### § 35.905-2 Combined sewer.

A sewer intended to serve as a sanitary sewer and a storm sewer.

#### § 35.905-3 Construction.

Any one or more of the following: Preliminary planning to determine the feasibility of treatment works, engineering, architectural, legal, fiscal, or economic investigations or studies, surveys, designs, plans, working drawings, specifications, procedures or other necessary actions, erection, building, acquisition, alteration, remodeling, improvement, or extension of treatment works, or the inspection or supervision of any of the foregoing items. The phrase "initiation of construction," as used in this subpart, means the issuance of a notice to proceed, or, if none is required, the execution of a construction contract.

#### § 35.905-4 Excessive infiltration/inflow.

The quantities of infiltration/inflow which can be economically eliminated from a sewer system by rehabilitation, as determined by a cost-effectiveness analysis that (for the design life of the treatment works) compares correcting the infiltration/inflow conditions with increasing the treatment works capacity to provide the required waste water treatment for the quantities of infiltration/inflow.

#### § 35.905-5 Infiltration.

The water entering a sewer system and service connections from the ground, through such means as, but not limited to, defective pipes, pipe joints, connections, or manhole walls. Infiltration does not include, and is distinguished from,

#### § 35.905-6 Inflow.

The water discharged into a sewer system and service connections from such sources as, but not limited to, roof leaders, cellar, yard, and area drains, foundation drains, cooling water discharges, drains from springs and swampy areas, manhole covers, cross connections from storm sewers and combined sewers, catch basins, storm waters, surface run-off, street wash waters, or drainage. Inflow does not include, and is distinguished from, infiltration.

#### § 35.905-7 Infiltration/inflow.

The total quantity of water from both infiltration and inflow without distinguishing the source.

#### § 35.905-8 Interstate agency.

An agency of two or more States established by or pursuant to an agreement or compact approved by the Congress, or Protection Agency to encourage and.

any other agency of two or more States, having substantial powers or duties pertaining to the control of water pollution

#### § 35.905-9 Municipality.

A city, town, borough, county, parish district (but excluding a school district), association, or other public body (including an intermunicipal agency of two or more of the foregoing entities) created by or pursuant to State law, or an Indian tribe or an authorized Indian tribal organization, having jurisdiction over disposal of sewage, industrial wastes, or other wastes, or a designated and approved management agency under section 208 of the act.

#### § 35.905-10 Project.

The scope of work for which Federal assistance is awarded by a grant pursuant to this Subpart.

#### § 35.905-11 Sanitary sewer.

A sewer intended to carry only sanitary and industrial waste waters from residences, commercial buildings, industrial plants, and institutions.

#### § 35.905-12 State.

A State, the District of Columbia, the Commonwealth of Puerto Rico, the Virgin Islands, Guam, American Samoa. and the Trust Territory of the Pacific Islands.

#### § 35.905-13 State agency.

The State water pollution control agency designated by the Governor having responsibility for enforcing State laws relating to the abatement of pollution.

#### § 35.905-14 Storm sewer.

A sewer intended to carry only storm waters, surface run-off, street wash waters, and drainage.

#### § 35.905-15 Treatment works.

Any devices and systems used in the storage, treatment, recycling, and reclamation of municipal sewage or industrial wastes of a liquid nature to implement section 201 of the act, or necessary to recycle or reuse water at the most economical cost over the estimated life of the works, including intercepting sewers, outfall sewers, sewage collection systems. pumping, power, and other equipment and their appurtenances; extensions, improvements, remodeling, additions, and alterations thereof; elements essential to provide a reliable recycled supply such as standby treatment units and clear well facilities; and any works, including site acquisition of the land that will be an integral part of the treatment process of is used for ultimate disposal of residues resulting from such treatment; or any other method or system for preventing, abating, reducing, storing, treating, separating, or disposing of municipal waste, including storm water run-off, or industrial waste, including waste in combined storm water and sanitary sewer systems.

#### § 35.908 Advanced technology and accelerated construction techniques.

It is the policy of the Environmental

where possible, to assist in the development of advanced technology and accelerated construction techniques for the construction of waste treatment works. New technology may be developed or demonstrated with the assistance of EPA research or demonstration grants awarded under title I of the act. New technology which has been successfully demonstrated under comparable conditions may be utilized in the construction of treatment works under this subpart. In addition, the Regional Administrator, with the concurrence of the appropriate Assistant Administrator(s), may award a comprehensive grant (§ 30.205 of this chapter) to include the application or demonstration of new technology assisted under title I of the act in any portion of a treatment works constructed principally with assistance under this subpart. pursuant to this subchapter and such conditions and procedures for EPA assistance as the Director, Grants Administration Division, may approve.

#### § 35.910 Allocation of funds.

#### § 35.910-1 Allotment.

(a) The Administrator shall allot among the States, funds authorized to be appropriated pursuant to section 207, in the ratio that the estimated cost of constructing all needed publicly owned treatment works in each State bears to the estimated cost of construction of all needed publicly owned treatment works in all of the States. For fiscal years ending June 30, 1973, and June 30, 1974, sums not to exceed \$2 billion and \$3 billion, respectively, have been determined to be the actual amounts authorized to be appropriated within the corresponding maximum amounts specified in section 207 and will be allotted on a ratio determined on the basis of Table III of House Public Works Committee Print No. 92-50. Computation of a State's ratio shall be carried out to the nearest tenthousandth percent (0.0001 percent) and allotted amounts will be rounded to the nearest thousand dollars. The applicable percentages to be used in computing State allotments for fiscal years 1973 and 1974 are as follow

and to tottows;	
State	Per-
	centage
Alabama	. 3612
	. 2252
THE RESIDENCE OF THE PERSON OF	. 1346
THE RESERVE OF THE PERSON OF T	. 3536
Compornia	9. 8176
	. 3166
Commercial to	1. 6810
- NAME WILLS	. 6565
	. 7114
	3.6264
Hawaii	. 9730
Idaho	. 3303
Dilnoin Indiana	. 2177
IndianaIowa	6, 2489
Iowa	3.3662
Kansaa	1.1557
Kentucky	. 3742
Louisiana	. 6599
Maine	.9428
Maryland	. 9675
Manachusett	4.2582
Massachusetts Michigan	3.7576
Minnesota	7.9814
Minnesota Missisalppi	2.0319
	. 3935
Montana	1.6556
Montana	. 1662

Taxan Call II had been seen	Per-
State	centage
Nebraska	.3708
Nevada	. 2877
New Hampshire	. 8306
New Jersey	7. 7040
New Mexico	, 2108
New York	11,0578
North Carolina	. 9229
North Dakota	. 0467
Ohlo	5. 7737
Oklahoma	. 4608
Oregon	. 8494
Pennsylvania	5, 4214
Rhode Island	. 4889
South Carolina	. 6455
South Dakota	. 0948
Tennessee	1.1605
Texas	2, 7694
Utah	. 1408
Vermont	. 2218
Virginia	2.9143
Washington	. 8906
West Virginia	. 4999
Wisconsin	1.7415
Wyoming	. 0263
Guam	.0872
Puerto Rico	. 8845
Virgin Islands	. 0893
American Samoa	.0048
Trust Territory of Pacific	. 0378
	A COLUMN TO A COLU

(b) Based upon the applicable percentages, the sums allotted to the States for fiscal years 1973 and 1974 are as follows:

State	Fiscal year 1973	Fiscal year 1974
Alabama	7, 224, 000	10, 836, 000
Alaska	4, 504, 000	6,756,000
Arizona	2, 692, 000	4, 038, 000
Arkunsas	7, 072, 000	10, 608, 000
California	196, 352, 600	294, 528, 000
Colorado	6, 332, 000	0, 498, 000
Connecticut	33, 620, 000	50, 430, 000
Delaware	13, 130, 000	19, 695, 000
District of Columbia	14, 228, 000	21, 342, 000
Florida	72, 528, 000	108, 792, 000
Hawaii	19, 460, 600	29, 190, 000
Idaho	6, 606, 000	9, 909, 000
Illinois	124, 978, 000	6, 531, 000 187, 467, 000
Indiana	67, 324, 000	100, 986, 000
Iown	23, 114, 000	34, 671, 000
Kansas	7, 484, 000	11, 226, 000 19, 707, 000
Kentucky	13, 198, 000	19, 797, 000
Louisiana	18, 856, 000	28, 284, 000
Maine	19, 350, 000	29, 025, 000
Maryland	85, 164, 000	127, 746, 000 112, 728, 000
Massachusetts	78, 182, 600	112, 728, 900
Michigan	159, 628, 000	239, 442, 000
Minnesota	40, 638, 000	60, 957, 000
Mississippi	7,870,000	11,865,000
Missouri	33, 112, 000 3, 334, 000	49, 608, 000
Nebraska	7, 416, 000	4, 986, 000 11, 134, 000
Nevada	5,754,000	8, 631, 000
New Hampshire	16, 618, 000	24, 927, 000
New Jersey	154, 080, 000	231, 120, 000
New Mexico	4, 216, 000	6, 324, 000
New York	221, 156, 000	331, 734, 600
North Carolina	18, 458, 000	27, 687, 600
North Dakota	134,000	T 401 DOO-
Ohlo	115, 474, 600	173, 211, 000
Oklahoma	9, 216, 000	13, 824, 000
Oregon Pennsylvania	16, 988, 000	25, 482, 000
Rhode Island	108, 428, 000 9, 778, 000	162, 642, 000
South Carolina	12, 910, 000	14, 667, 000 19, 365, 000
South Dakota	1, 896, 000	2,844,000
Tennessee	23, 210, 000	34, 815, 000
Texas	55, 388, 000	83, 082, 000
Utah	2,816,000	6, 224, 000
Vermont	4, 436, 600	6, 654, 000
Virginia	48, 286, 000	87, 429, 000 26, 718, 000
Washington	17, 812, 000	26, 718, 000
West Virginia	9,998,000	14,997,000
Wisconsin	34, 830, 000	52, 245, 000
Wyoming	535,000	804,000
Guam.	1,744,000	2, 616, 000
Puerto Rico	1,786,000	26, 535, 600 2, 679, 600
American Samos	96,000	144,000
Trust Territory of		244,000
Pacific	756,000	1, 134, 000
The state of the s		-1 -0 -1 000
Total	2,000,000,000	3,000,000,000

- (c) Allotments for fiscal years which begin after the fiscal year ending June 30, 1974, shall be made only in accordance with a revised cost estimate required to be submitted to and approved by Congress.
- (d) Allotments shall be made not later than the January first preceding the beginning of the fiscal year for which authorized, except for the allotment for fiscal year 1973 which is made herein.

#### § 35.910-2 Reallotment.

- (a) Sums allotted to a State under § 35.910-1 shall be available for obligation on and after the date of such allotment and shall continue to be available to such State for a period of 1 year after the close of the fiscal year for which such sums are authorized. Funds remaining unobligated at the end of the allottent period will be immediately reallotted by the Administrator, generally on the basis of the ratio used in making the last allotment.
- (b) Any sums which have been obligated under section 203 of the Federal Water Pollution Control Act Amendments of 1972 (Public Law 92–500) and which are released by the payment of the final voucher for the project shall be immediately credited to the State to which such sums were last allotted. Such released sums shall be added to the amounts last allotted to such State and shall be immediately available for obligation in the same manner and to the same extent as such last allotment.
- (c) Reallotted sums shall be added to the last allotments made to the States and shall be in addition to any other funds otherwise allotted.

## § 35.915 State determination and certification of project priority.

Construction grants will be awarded from allotments available pursuant to § 35.910 in accordance with a State system for the certification of priority for construction grant projects.

- (a) State priority system, Each State agency must submit for the approval of the Regional Administrator a description of the State priority system, including the criteria used by the State in determining priority for construction grant projects. The Regional Administrator shall be notified of each significant revision to an approved State priority system no later than 30 days prior to the effective date of the revision. The Regional Administrator may disapprove the State priority system or any revision thereto, provided that he shall first notify the State in writing of the specific respects in which he has determined that the system, or the administration thereof. fails to meet the applicable requirements of sections 301 and 302 of the Act.
- (b) List of municipalities. The State agency shall prepare, in accordance with the approved State priority system, a list of municipalities, consisting of an inventory and ranking, in order of priority, of municipalities not meeting applicable requirements of sections 301 and 302 of the Act, and must submit such listing to the Regional Administrator prior to the award of a grant for any project after

June 30, 1973: Provided, (1) That the Regional Administrator may approve the list included with the annual State program plan submission (Part 35, Subpart B of this part); and (2) notwithstanding the foregoing, the Regional Administrator shall approve the list, or any portion thereof, which is prepared in accordance with any State plan approved pursuant to section 303(e)(3)(H) of the act for the certification of projects after the date of approval of such plan.

(c) Project list. The State agency shall submit for the approval of the Regional Administrator a listing of all projects for which Federal assistance will be requested, from current allotments, the priority for which shall be derived from the list of municipalities. Such project list shall set forth a tabulation of funding priorities and requirements including, as a minimum, the following information for each project: (1) Name of municipality; (2) brief description of type of project and anticipated scope of project; (3) the estimated total project cost; (4) estimated dates of initiation and completion of preliminary plans and studies; (5) estimated dates of completion of construction drawings and specifications; (6) estimated dates of initiation and completion of building and erection; and (7) estimated amount of EPA assistance required to complete the project, including identification of the 6-month period (July 1-December 31, January 1-June 30) when a grant award will be required. Such project list shall be submitted for the approval of the Regional Administrator annually as part of the State program submission pursuant to Part 35, Subpart B of this part, and may be revised as necessary, with the approval of the Regional Administrator upon compliance with the public participation requirements of paragraph (e) of this section: Provided, That the State agency may elect to rely upon the 1-year list submitted in accordance with § 35.575(f) to satisfy the foregoing project list requirements with respect to grants awarded prior to July 1, 1973.

(d) State priority certification for projects. The State agency must forward with each application submitted to the Regional Administrator a certification that the proposed project is entitled to priority in accordance with the State priority system, and requires the specified funding requested from allotments currently available. The State agency is responsible for defining the scope of treatment works projects and determining the time-when such projects are to receive Federal financial assistance.

(e) Public participation. The Regional Administrator may not approve a State priority system or revision thereof in effect after June 30, 1973, unless he determines that the State agency has afforded adequate opportunity for oral or written municipal and public comment upon the State priority system, the list of municipalities, and the project list, or revisions, prior to submission to the Regional Administrator.

§ 35.920 Grant application.

Grant applications will be submitted and evaluated in accordance with Part 30, Subpart B of this chapter.

#### § 35,920-1 Eligibility.

Municipalities, intermunicipal agencies, States, or interstate agencies may apply for grants.

#### § 35.920-2 Procedure.

Preapplication assistance, including, where appropriate, a preapplication conference, may be requested from the appropriate EPA Regional Office. An application must be submitted to the State agency for each proposed project. The State agency will submit to the Regional Administrator those applications for construction grants which are complete and which relate to projects which have received priority certification in accordance with § 35.915.

#### § 35.920-3 Contents of application.

(a) Project for preliminary plans and studies (Step 1). An application for a grant for preliminary plans and studies shall include but not be limited to:

(1) State priority certification in ac-

cordance with § 35.915;

(2) A brief description of the nature and scope of the proposed project;

(3) Required comments or approvals of relevant State, local, and Federal agencies (including "clearinghouse" requirements of OMB Circular A-95);

(4) An estimate of the proposed proj-

ect cost; and

(5) Proposed subagreements, or an explanation of the intended method of awarding subagreements for performance of any substantial portion of the project work.

(b) Project for preparation of construction drawings and specifications (Step 2). An application for a grant for preparation of construction drawings and specifications shall include but not be limited to:

(1) State priority certification in accordance with § 35.915;

(2) Sewer system evaluation in accordance with § 35.927:

(3) Feasibility report;

(4) Engineering report, including, but not limited to:

(i) Facility design data incorporating: (a) Results of sewer system evaluation:

(b) Estimated effluent quality, with respect to all parameters required by applicable effluent limitations and water quality standards; and

(c) Proposed method for ultimate dis-

posal of sludge.

(ii) Cost estimates for design and construction; and

(iii) Schedule for completion of design and construction.

- (5) Description of proposed user parge system in accordance with charge § 35.928;
- (6) Statement regarding availability of proposed site, if relevant;
- (7) Statement regarding ability of applicant to obtain discharge permit for proposed facility;

(8) Required comments or approvals of relevant State, local, and Federal agencies (including compliance with "clearinghouse" requirements of OMB Circular A-95):

(9) Environmental assessment, in accordance with Part 6 of this chapter unless the Regional Administrator determines, at the request of the applicant that there is insufficient data available to prepare such assessment, provided that the environmental assessment must then be submitted to the Regional Administrator at or prior to the time of submission of plans and specifications for the building and erection of a treatment works:

(10) Statement regarding the applicant's financial, legal, institutional, and managerial capabilities to insure the construction, operation, and maintenance of the treatment works;

(11) Statement regarding compliance with other applicable Federal statutory and regulatory requirements (see 40 CFR Part 30, Subpart C);

(12) Statement regarding compliance with title VI of Civil Rights Act of 1964;

(13) Statement regarding applicant's proposed operation and maintenance program:

(14) Proposed subagreements, or an explanation of the intended method of awarding subagreements for performance of any substantial portion of the project work.

(c) Project for building and erection of a treatment works (Step 3). An application for a grant for the building and erection of a treatment works shall include the items in paragraph (b) of this section, and in addition shall include two complete sets of the construction drawings and specifications, suitable for bidding purposes: Provided, That if any such information has been furnished with an earlier application, the applicant need only incorporate by reference and update or revise such information.

(d) Design/construct project. An application for a grant for a design/construct project shall include the items in paragraphs (b) and (c) of this section, except that, in lieu of construction drawings and specifications, the proposed performance specifications and other relevant design/construct criteria for the project shall be submitted.

#### § 35.925 Limitations on award.

Before approving a grant for any project for any treatment works, the Regional Administrator shall determine:

#### § 35.925-1 Facility planning.

That a current basin plan and regional or metropolitan plan as required in accordance with §§ 35.150-1 and 35.150-2 have been adopted (facility planning requirements will be an eligible construction grants cost as provided for in §§ 35.905-3 and 35.940-1(d)).

#### § 35.925-2 State plan.

That such works are in conformity with any applicable State plan approved in accordance with section 303(e) of the act.

#### § 35.925-3 Priority certification.

That such works have been certified by the State agency as entitled to priority in accordance with § 35.915, and that the award of a grant for the proposed project will not jeopardize the funding of any treatment works of higher priority.

#### § 35.925-4 State allocation.

That the award of the grant will not result in the total of all grants awarded to applicants of a State, including grant increases, to exceed the total of all allotments and reallotments available to such State pursuant to § 35.910.

#### § 35.925-5 Applicant's funding capability.

That the applicant has agreed to pay the non-Federal project costs.

#### § 35.925-6 Permits.

That the applicant has provided assurance acceptable to the Regional Administrator that any necessary discharge permit has been or will be obtained in accordance with section 402 of the act.

#### § 35.925-7 Design.

If the application is for a project which includes the building and erection of a treatment works (Step 3).

(a) That the design, size, and capacity of such works are cost effective and relate directly to the needs to be served by such works, including adequate reserve capacity;

(b) That such works will meet applicable effluent limitations and applicable water quality standards and attain not less than secondary treatment as defined by the Administrator pursuant to section 301(b)(1)(B) and 304(d)(1) of the act.

(c) That alternative waste treatment techniques have been studied and evaluated:

(d) And, if the grant is to be awarded from funds authorized for any fiscal year beginning after June 30, 1974, that such works will provide for the application of the best practicable waste treatment technology over the life of the works consistent with the purposes of title II of the act:

(e) And, if the grant is to be awarded after July 1, 1973, that each sewer system, including interceptor and collection sewers, discharging into such treatment works is not subject to excessive infiltration/inflow, in accordance with \$35.927; and

(f) That the design for the project meets or exceeds such guidelines as the Administrator has published concerning treatment works design.

## § 35.925-8 Environmental review.

That the applicant has complied with applicable NEPA requirements (Part 6 of this chapter).

## § 35.925-9 Civil rights.

That the applicant has complied with the applicable requirements of title VI of the Civil Rights Act of 1964.

## § 35.925-10 Operation and maintenance program.

That the applicant has made satisfactory provision for assuring proper and efficient operation and maintenance of the treatment works, including the employment of trained management and operations personnel.

#### § 35.925-11 User charge system.

That, prior to award of any grant after March 1, 1973, for a project which includes the building and erection of a treatment works (Step 3) the applicant (a) has adopted or will adopt a system of charges to assure that each recipient of waste treatment service will pay its proportionate share of the costs of operation and maintenance (including replacement); (b) has received firm written commitments satisfactory to the Regional Administrator for the payment to such applicant by the industrial users for their proportionate share of the Federal share of capital costs of the project allocable to the treatment of such industrial wastes to the extent attributable to the Federal share of the cost of construction; and (c) has legal, institutional, managerial, and financial capability to insure adequate construction. operation and maintenance of treatment works throughout the applicant's jurisdiction. Grants awarded prior March 2, 1973, are subject to § 35.835-5 requirements in lieu of the above.

#### § 35.925-12 Sewage collection systems.

That, if the project is for, or includes, sewage collection system work, such work is for replacement or major rehabilitation of an existing sewer system and is necessary to the total integrity and performance of the waste treatment works servicing such community, or is for a new sewer system in a community in existence on October 18, 1972, with sufficient existing or planned capacity to adequately treat such collected sewage.

## § 35.925-13 Alternative techniques and technology.

That, for grants made from fiscal year 1975 or later funds, for the erection, building, acquisition, alteration, remodeling, improvement, or extension of treatment works, the applicant (a) has studied and evaluated alternative waste management techniques to insure that the proposed works will provide for the application of the best practicable waste treatment technology over the life of the works; and (b) has, as appropriate, taken into account and allowed to the extent practicable for the application of technology, at a later date, which will provide for the reclaiming or recycling of water or otherwise eliminate the discharge of pollutants.

#### § 35.927 Sewer system evaluation.

Applicants for grants awarded after July 1, 1973, must demonstrate to the satisfaction of the Regional Administrator that each sewer system discharging into such treatment works is not subiect to excessive infiltration/inflow, through an infiltration/inflow analysis and where appropriate and approved by the Regional Administrator, a sewer system evaluation survey.

(a) Infiltration/inflow analysis. Each applicant for a grant must show that it has performed or will perform, in conjunction with preliminary plans and studies (Step 1), and analysis demonstrating the existence or nonexistence of excessive infiltration/inflow in each sewer system tributary to the treatment works. The analysis shall identify the presence, quantity, and type of infiltration/inflow conditions which exist in the sewer systems. Information to be obtained and evaluated in the analysis shall include but not necessarily be limited to the following:

 Flow data for all flows in the sewer system including overflows and bypassed flows.

(2) Location, frequency, and cause of overflow conditions in the collection/ treatment system caused by infiltration/ inflow

(3) Relationships of existing population and industrial contribution to flows in the sewer system.

(4) Geographical and geological conditions which may affect the present and future quantities or correction costs of the infiltration/inflow.

(5) A general discussion of age, length, type, materials of construction, and known physical condition of the sewer system.

For determination of possible excessive infiltration/inflow in the analysis, preliminary estimates shall be developed of the relative costs (for the design life of the treatment works), both for correcting the infiltration/inflow conditions, and increasing the treatment works capacity to provide the required degree of waste water treatment for the quantities of infiltration/inflow.

(b) Sewer system evaluation survey. If the infiltration/inflow analysis demonstrates that the sewer system may be subject to excessive infiltration/inflow, the analysis and a detailed plan for a systematic sewer system evaluation survey, which elucidates the tasks to be performed and the estimated costs, shall be submitted to the Regional Administrator.

(1) Upon approval of the survey proposal by the Regional Administrator, the grantee shall conduct the sewer system evaluation survey, which shall be a systematic examination of the sewer systems to determine the location, flow rate and cost of correction for each definable element of the total infiltration/inflow problem. The sewer system evaluation survey shall normally be completed prior to establishment of facility design data for the engineering report. The evaluation survey shall be conducted in accordance with such guidelines as the Administrator shall publish from time to time.

(2) The sewer system evaluation survey report shall state the specific location, condition, estimate of rate of flow and cost of rehabilitation for each defined element of infiltration/inflow

into the sewer system. The report shall summarize the quantities of defined infiltration/inflow and propose a program of rehabilitation to correct the excessive infiltration/inflow. The rehabilitation program for the sewer system shall be accomplished on a selective cost-effective basis for each defined element of infiltration/inflow.

(3) The sewer system evaluation survey report and rehabilitation program for the sewer system shall be submitted to the Regional Administrator for approval prior to initiation of construction for Step 3.

(c) Sewer use ordinance. Each applicant for a treatment works grant shall demonstrate to the satisfaction of the Regional Administrator that a sewer use ordinance or other legally binding requirement shall be enacted and enforced in each jurisdiction served by the treatment works before the completion of construction. The ordinance shall prohibit any new connections from inflow sources into the sanitary sewer portions of the sewer system and shall require that new sewers and connections from waste water sources to the sewer system are designed and constructed in accordance with such guidelines as the Administrator may publish from time to time.

(d) Force account and survey equipment costs. Reasonable force account and equipment purchases or rental costs for all or part of a sewer system evaluation survey conducted by an applicant in accordance with § 35.927(b) will be allowable costs if the Regional Administrator has given prior approval for the use of

(1) The applicant must demonstrate to the satisfaction of the Regional Administrator the necessary technical competence required to conduct all or part of the evaluation survey. The applicant must also demonstrate that the use of force account and purchased or rented survey equipment will be the most eco-

nomical method of conducting the evaluation survey.

§ 35.928 User charge system. [Reserved]

#### § 35.930 Grant award.

such forces and equipment.

Approval by the Regional Administrator of an application shall constitute a grant award for the project, and shall constitute a contractual obligation of the United States for the payment of the Federal share of the allowable project costs, as determined by the Regional Administrator, subject to execution of a grant agreement in accordance with § 30.305-2.

#### § 35.930-1 Types of grants.

(a) The Regional Administrator may award a grant for the following types of projects pursuant to § 35.925:

(1) Preliminary plans and studies (Step 1): Provided, That he determines that the applicant has submitted the items required pursuant to § 35.920-3(a) and the State agency has determined that the applicant is unable to complete the necessary preliminary plans and studies without Federal assistance;

(2) Preparation of construction drawings and specifications (Step 2): Provided, That he determines that the applicant has satisfactorily completed appropriate preliminary plans and studies and has submitted the items required pursuant to § 35.920-3(b);

(3) Building and erection of a treatment works (Step 3): Provided, That he determines that the applicant has satisfactorily completed appropriate preliminary plans and studies and has submitted the items required pursuant to § 35.920–3(c); or

(4) A combination of design (Step 2)

920-(c); or

and construction (Step 3) for a treatment works in the case of grants awarded after March 1, 1973:

(i) Where the Regional Administrator determines that compelling water quality enforcement considerations or serious public health problems warrant award of such a grant to assure expeditious construction of such treatment works, or

(ii) Where the Regional Administrator determines that award of such a grant will minimize administrative requirements in the case of projects not requiring a substantial amount of Federal assistance:

Provided, That the Regional Administrator determines that the applicant has satisfactorily completed appropriate preliminary plans and studies and has submitted the items required pursuant to § 35.920–3(b): And further provided, That any such grant award may be annulled unless detailed construction drawings and specifications are submitted to the Regional Administrator and approved prior to initiation of construction for the building and erection of the Project (Step 3).

(5) Design/construction of treatment works (Steps 2 and 3), Provided, That he determines that the applicant has satisfactorily completed appropriate preliminary plans and studies and has submitted the items required pursuant to § 35.920–3(d): And further provided, That any such grant award is subject to submission of detailed construction drawings and specifications to the Regional Administrator prior to initiation of and during construction.

#### § 35.930-2 Grant amount.

The amount of a grant shall be set forth in the grant agreement and may not exceed the amount of funds available from the State allotments and reallotments pursuant to § 35.910 and may not exceed the amount certified by the State agency in accordance with § 35.915. Grant payments will be limited to the Federal share of allowable project costs incurred within the grant amount or any increases in such amount effected through grant amendments in accordance with § 35.955, pursuant to the negotiated payment schedule included in this grant agreement.

#### § 35.930-3 Grant term.

The grant agreement shall establish 3 must furnish performance and plant the period within which the project ment bonds, each of which shall be in an must be completed, in accordance with amount not less than 100 percent of the

§ 30.305-1 of this chapter, subject to excusable delay.

#### § 35.930-4 Project scope.

The grant agreement must define the scope of the project for which Federal assistance is awarded under the grant. The grant agreement shall define the project as the construction of an identified complete treatment works.

#### § 35.930-5 Grant percentage.

The amount of any grant awarded under this subpart shall be 75 percent of the allowable cost of the project.

#### § 35.935 Grant conditions.

In addition to the EPA General Grant Conditions (Appendix A to Subchapter B of this title and Part 30, Subpart C of this chapter), each grant for treatment works involving building and erection (Step 3) shall be subject to the following conditions:

#### § 35.935-1 Nonrestrictive specifications.

No specification for bids or statement of work in connection with such works shall be written in such a manner as to contain proprietary, exclusionary, or discriminatory requirements other than those based upon performance, unless such requirements are necessary to test or demonstrate a specific thing or to provide for necessary interchangeability of parts and equipment, or at least two brand names or trade names of comparable quality or utility are listed and are followed by the words "or equal."

#### § 35.935-2 Procurement.

Construction work will be performed by the fixed-price (lump sum) or fixedrate (unit price) method, or a combination of these two methods, unless the Regional Administrator gives advance written approval to use some other method of contracting. The cost-plus-a percentage of cost method of contracting shall not be used. Adequate methods of advertising for and obtaining competitive sealed bids will be employed prior to award of the construction contract. The award of the contract will be made to the responsible bidder submitting the lowest responsive bid, which shall be determined without regard to State or local law whereby preference is given on factors other than the specification requirements and the amount of bid. The grantee must promptly transmit to the Regional Administrator copies of bid protests, decisions on such protests, and related correspondence. The Regional Administrator will cause appropriate review of grantee procurement methods to be made.

#### § 35.935-3 Bonding and insurance.

On contracts for the building and erection of treatment works (Step 3) exceeding \$100,000, each bidder must furnish a bid guarantee equivalent to 5 percent of the bid price. In addition, the contractor awarded either a design/construct contract or a construction contract for Step 3 must furnish performance and payment bonds, each of which shall be in an amount not less than 100 percent of the

contract price and shall remain in effect for 1 year beyond the date of the final inspection and acceptance of the treatment works. Construction contracts less than \$100,000 shall be subject to State and local requirements relating to bid guarantees, performance bonds, and payment bonds. In all cases, the contractor must maintain adequate fire and extended coverage, where appropriate, workmen's compensation, public liability and property damage, and "all-risk" builders risk insurance (including blasting, where appropriate) during the construction phase of the contract.

#### § 35.935-4 State and local laws.

The construction of the project, including the letting of contracts in connection therewith, shall conform to the applicable requirements of State, territorial, and local laws and ordinances to the extent that such requirements do not conflict with Federal laws and this Subchapter.

## § 35.935-5 Davis-Bacon and related statutes.

The grantee must consult with the Regional Administrator prior to issuance of invitation for bids concerning compliance with Davis-Bacon and related statutes required pursuant to § 30.403 (a), (b), and (c) of this chapter.

#### § 35.935-6 Equal employment opportunity.

Generall, contracts involving Step 3, of \$10,000 and above, are subject to equal employment opportunity requirements under Executive Order 11246, including rules, regulations and orders issued thereunder. The grantee must consult with the Regional Administrator concerning equal employment opportunity requirements prior to issuance of invitation for bids where the cost of construction work is estimated to be more than \$1,000,000, or where required by the grant agreement.

#### § 35.935-7 Access.

Any construction contract must provide that representatives of the Environmental Protection Agency and the State will have access to the work whenever it is in preparation or progress and that the contractor will provide proper facilities for such access and inspection. The contract must also provide that the Grants Officer, the Comptroller General of the United States, or any authorized representative shall have access to any books, documents, papers, and records of the contractor which are pertinent to the project for the purpose of making audit, examination, excerpts, and transcriptions thereof.

## § 35.935-8 Supervision.

The grantee will provide and maintain competent and adequate engineering supervision and inspection of the project to insure that the construction conforms with the approved plans and specifications.

#### § 35.935-9 Project completion.

The grantee agrees to expeditiously construct and complete the project or cause it to be constructed and completed in accordance with the grant agreement and plans and specifications approved by the Regional Administrator.

#### § 35.935-10 Copies of contract documents.

In addition to the notification of project changes pursuant to § 30.900-1 of this chapter, a copy of any construction contract or modification thereof (including subcontracts) and of revisions to plans and specifications must be promptly submitted to the Regional Administrator.

#### § 35.935-11 Project changes.

In addition to the notification of project changes required pursuant to § 30 .-900-1 of this chapter, prior approval by the Regional Administrator and the State agency is required for project changes which may (a) substantially alter the design and scope of the project, (b) alter the type of treatment to be provided, (c) substantially alter the location, size, capacity, or quality of any major item of equipment; or (d) increase the amount of Federal funds needed to complete the project: Provided, That prior EPA approval is not required for changes to correct minor errors, minor changes, or emergency changes. No approval of a project change pursuant to § 30.900 of this chapter or this section shall commit or obligate the United States to any increase in the amount of the grant or payments thereunder unless an approved request has been made. The preceding sentence shall not preclude submission or consideration of a request for a grant amendment pursuant to § 30.901 of this chapter.

## § 35.935-12 Operation and maintenance.

The grantee agrees that the treatment works will be maintained and operated in accordance with such requirements as the Administrator may publish from time to time and in accordance with appropriate methods, techniques, and practices for economic, efficient, effective maintenance and operation of such treatment works consistent with the design of such works, including, but not limited to, (a) an operation and maintenance manual for each facility, (b) an emergency operating and response program, (c) properly trained management. operations and maintenance personnel, (d) adequate budget for operation and maintenance, (e) operational reports, and (f) provisions for laboratory testing adequate to determine influent and effluent characteristics and removal efficiencies.

## § 35.940 Determination of allowable costs.

The grantee will be reimbursed, upon request, in accordance with § 35.945, for the Federal share of all necessary costs within the scope of the approved project

and determined to be allowable in accordance with § 30.701 of this chapter, this subpart, and the grant agreement.

#### § 35.940-1 Allowable project costs.

Allocable project costs of the grantee which are reasonable and necessary are allowable. Necessary costs may include, but are not limited to:

(a) Costs of salaries, benefits, and expendable material incurred by the

grantee.

(b) Costs under construction contracts.

(c) Professional and consultant services.

(d) Facility planning directly related to the treatment works.

(e) Sewer system evaluation (§ 35.927).
(f) Project feasibility and engineering reports (§ 35.920-3(b) (3) and (4)).

(g) Relocation and land acquisition costs required pursuant to the Uniform Relocation Assistance and Real Property Acquisition Policies Act of 1970, 42 U.S.C. 4621 et seq., 4651 et seq., and regulations issued thereunder, Part 4 of this chapter.

(h) Environmental assessment (§ 35,-920-3(b)(9)), including costs of public

notices and hearings.

Preparation of construction drawings, specifications, estimates, and construction contract documents.

(j) Landscaping.

(k) Supervision of construction work.
(l) Removal and relocation or replace-

ment of utilities, for which the grantee is legally obligated.

(m) Materials acquired, consumed, or expended specifically for the project.
 (n) A reasonable inventory of labora-

tory chemicals and supplies necessary to initiate plant operations.

(o) Development and preparation of an operation and maintenance manual.

(p) Project identification signs (§ 30.604-4 of this chapter).

#### § 35.940-2 Unallowable costs.

Costs which are not necessary for the construction of a treatment works project are unallowable. Such costs include, but are not limited to:

(a) Basin or areawide planning not

directly related to the project;

(b) Bonus payments not legally required for completion of construction in advance of a contractual completion date;

(c) Personal injury compensation or damages arising out of the project, whether determined by adjudication, arbitration, negotiation, or otherwise:

(d) Fines and penalties resulting from violations of, or failure to comply with, Federal, State, or local laws;

(e) Costs outside the scope of the approved project:

(f) Interest on bonds or any other form of indebtedness required to finance the grantee's share of project costs;

(g) Ordinary operating expenses of local government, such as salaries and expenses of a mayor, city council members, or city attorney, except as provided in § 35.940-4;

(h) Site acquisition (for example, sewer rights-of-way, sewer treatment plant sites, sanitary landfills and sludge disposal areas), except as otherwise provided in § 35.940-3(a).

#### § 35.940-3 Costs allowable, if approved.

Certain direct costs are sometimes necessary for the construction of a treatment works and are allowable if reasonable and approved by the Regional Administrator in the grant agreement or a grant amendment. Such costs include, but are not limited to:

(a) Land acquired after October 17, 1972, that will be an integral part of the treatment process or that will be used for ultimate disposal of residues resulting from such treatment (for example, land for spray irrigation of sewage effluent).

(b) Acquisition of an operable portion

of a treatment works.

(c) Rate determinations studies required pursuant to § 35.925-11.

#### § 35.940-4 Indirect costs.

Indirect costs of the grantee shall be allowable in accordance with an indirect cost agreement negotiated and incorporated in the grant agreement. An indirect cost agreement must identify those cost elements allowable pursuant to \$ 35,-940-1. Where the benefits derived from a grantee's indirect services cannot be readily determined, a lump sum for overhead may be negotiated based upon a determination that such amount will be approximately the same as the actual indirect costs that may be incurred.

#### § 35.940-5 Disputes.

The grantee should seek to resolve any questions relating to cost allowability or allocation at its earliest opportunity (if possible, prior to execution of the grant agreement). Final determinations concerning the allowability of costs shall be conclusive unless appealed within 30 days in accordance with the "Disputes" article (Article 7) of the EPA General Grant Conditions (Appendix A, Subchapter B of this title).

#### § 35.945 Grant payments.

The grantee shall be paid on a reimbursable basis for the Federal share of allowable costs incurred within the scope of an approved project: Provided, That such payments may not exceed the payment schedule and the grant amount set forth in the grant agreement and any amendments thereto.

(a) Initial payment. Upon award of a grant, the grantee may request payment for the unpaid Federal share of allowable project costs, e.g., preliminary plans and studies, sewer system evaluations, or preparation of final construction draw-

ings and specifications.

(b) Interim payments. The grantee may submit requests for payment for allowable costs incurred in accordance with the negotiated payment schedule included in the grant agreement. Upon receipt of a request for payment, the Regional Administrator shall cause to be disbursed from available appropriated funds such amounts as are necessary so that the total amount of Federal pay-

ments to the grantee for the project is equal to the Federal share of the actual or estimated allowable project costs incurred to date, as certified by the grantee in its most recent request for payment.

(c) Adjustment. At any time or times prior to final payment under the grant, the Regional Administrator may cause any request(s) for payment to be reviewed or audited. Each payment theretofore made shall be subject to reduction for amounts included in the related request for payment which are found, on the basis of such review or audit, not to constitute allowable costs. Any payment may be reduced for overpayments or increased for underpayments on preceding requests for payment.

(d) Refund, rebates, credits, etc. The Federal share of any refunds, rebates, credits, or other amounts (including any interest thereon) accruing to or received by the grantee with respect to the project, to the extent that they are properly allocable to costs for which the grantee has been paid under a grant, must be credited to the current State allotment or paid to the United States. Reasonable expenses incurred by the grantee for the purpose of securing such refunds, rebates, credits, or other amounts shall be allowable under the grant when approved by the Regional Administrator.

(e) Final payment. On receipt and approval of the request for payment designated by the grantee as the "final payment request" and upon compliance by the grantee with all applicable requirements of this part (including paragraph (d) of this section) and the grant agreement, the Regional Administrator shall cause to be disbursed to the grantee any balance of allowable cost which has not been paid to the grantee. The final payment request must be submitted by the grantee promptly following completion of the project work but in no event later than 1 year (or such longer period as the Regional Administrator may in his discretion approve in writing) from the date of such completion. Prior to final payment under the grant, the grantee must execute and deliver an assignment to the United States, in form and substance satisfactory to the Regional Administrator, of the Federal share of refunds, rebates, credits or other amounts (including any interest thereon) properly allocable to costs for which the grantee has been paid by the Government under the grant, and a release discharging the United States, its officers, agents, and employees from all liabilities, obligations, and claims arising out of the project or under the grant, subject only to such exceptions which may be specified in the release.

#### § 35.950 Suspension or termination of grants.

Grants may be suspended, in accordance with § 30.902 of this chapter and Article 4 of the General Grant Conditions (Appendix A to Subchapter B of this title), or terminated, in accordance with § 30.903 of this chapter and Article 5 of the General Grant Conditions (Appendix A to Subchapter B of this title):

Provided, That the State agency shall be concurrently notified in writing of any such suspension or termination action

#### § 35.955 Grant amendments to increase grant amounts.

Grant agreements may be amended in accordance with § 30.901 of this chapter with respect to project changes which have been approved in accordance with § 30.900 of this chapter: Provided, That no grant agreement may be amended to increase the amount of a grant unless the State agency has issued a priority certification for the grant increase from available State allotments and reallotments in accordance with § 35.915.

[FR Doc.73-3756 Filed 2-27-73;8:45 am]

#### SUBCHAPTER E-PESTICIDES PROGRAMS

#### PART 180-TOLERANCES AND EXEMP-TIONS FROM TOLERANCES FOR PESTI-CIDE CHEMICALS IN OR ON RAW AGRI-**CULTURAL COMMODITIES**

#### Cycloheximide

A petition (PP 2F1252) was filed by The Upjohn Co., Kalamazoo, Mich. 49001, proposing establishment of a tolerance (40 CFR Part 180) for residues of the plant regulator cycloheximide (3-[2-(3, 5-dimethyl - 2 - oxocyclohexyl) - 2 - hydroxyethyllglutarimide) in or on the raw agricultural commodity oranges at 0.05 part per million.

Subsequently, the petitioner amended the petition by increasing the proposed tolerance on oranges to 0.1 part per

million.

Based on consideration given data submitted in the petition and other relevant material, it is concluded that:

1. The plant regulator is useful for the purpose for which the tolerance is being established.

2. There is no reasonable expectation of residues in eggs, meat, milk, or poultry, and § 180.6(a) (3) applies.

3. The tolerance established by this order will protect the public health.

Therefore, pursuant to provisions of the Federal Food, Drug, and Cosmetic Act (sec. 408(d)(2), 68 Stat. 512; 21 U.S.C. 346a(d)(2)), the authority transferred to the Administrator of the Environmental Protection Agency (35 FR 15623), and the authority delegated by the Administrator to the Deputy Assistant Administrator for Pesticide Programs (36 FR 9038), Part 180 is amended by adding the following new section to Subpart C:

#### § 180.336 Cycloheximide; tolerances for residues.

A tolerance of 0.1 part per million is established for residues of the plant regulator cycloheximide (3-[2-(3,5-dimethyl-2-oxocyclohexyl) - 2 - hydroxyethyllglutarimide) in or on the raw agricultural commodity oranges.

Any person who will be adversely affected by the foregoing order may at any time on or before March 30, 1973, file with the Hearing Clerk, Environmental Protection Agency, Room 3902A, Fourth and M Streets SW., Waterside Mall, Washington, DC 20460, written objections thereto in quintuplicate. Objections shall

adversely affected by the order and specify with particularity the provisions of the order deemed objectionable and the grounds for the objections. If a hearing is requested, the objections must state the issues for the hearing. A hearing will be granted if the objections are supported by grounds legally sufficient to justify the relief sought. Objections may be accompanied by a memorandum or brief in support thereof.

Effective date. This order shall become effective on February 28, 1973.

(Sec. 408(d)(2), 68 Stat. 512; 21 U.S.C. 348(d)(2))

Dated: February 23, 1973.

HENRY J. KORP. Deputy Assistant Administrator for Pesticide Programs.

[FR Doc.73-3749 Filed 2-27-73;8:45 am]

## PART 180—TOLERANCES AND EXEMP-TIONS FROM TOLERANCES FOR PESTI-CIDE CHEMICALS IN OR ON RAW AGRI-CULTURAL COMMODITIES

#### Phosalone

A petition (PP 1F1155) was filed by Rhodia Inc., Chipman Division, 120 Jersey Avenue, New Brunswick, N.J. 08903, in accordance with provisions of the Federal Food, Drug, and Cosmetic Act (21 U.S.C. 346a), proposing establishment of tolerances for residues of the insecticide phosalone (S - (6 - chloro - 3 - (mercaptomethyl) - 2 - benzoxazolinone) O,O diethyl phosphorodithioate) in or on the raw agricultural commodities cherries at 10 parts per million; apricots, peaches, and plums (fresh prunes) at 6 parts per million; and nectarines at 3 parts per million.

Subsequently, the petitioner amended the petition by proposing tolerances for residues of phosalone in or on apricots, cherries, nectarines, peaches, and plums (fresh prunes) at 15 parts per million. (For a related document, see this issue of the Federal Register, page 5343.)

Based on consideration given the data submitted in the petition and other relevant material, it is concluded that:

- 1. The insecticide is useful for the purpose for which the tolerances are being established.
- 2. There is no reasonable expectation of residues in eggs, meat, milk, or poultry, and § 180.6(a) (3) applies.
- 3. The tolerances established by this order will protect the public health.

Therefore, pursuant to provisions of the Federal Food, Drug, and Cosmetic Act (sec. 408(d)(2), 68 Stat. 512; 21 U.S.C. 346a(d)(2)), the authority transferred to the Administrator of the Environmental Protection Agency (35 FR 15623), and the authority delegated by the Administrator to the Deputy Assistant Administrator for Pesticide Programs (36 FR 9038), § 180.263 is amended by adding the new paragraph "15 parts per million \* \* \*" before the paragraph "10 parts per million " " "", as follows:

residues.

15 parts per million in or on apricots. cherries, nectarines, peaches, and plums (fresh prunes).

Any person who will be adversely affected by the foregoing order may at any time on or before March 30, 1973, file with the Hearing Clerk, Environmental Protection Agency, Room 3902A, Fourth and M Streets SW., Waterside Mall, Washington, DC 20460, written objections thereto in quintuplicate. Objections shall show wherein the person filing will be adversely affected by the order and specify with particularity the provisions of the order deemed objectionable and the grounds for the objections. If a hearing is requested, the objections must state the issues for the hearing. A hear-ing will be granted if the objections are supported by grounds legally sufficient to justify the relief sought. Objections may be accompanied by a memorandum or brief in support thereof.

Effective date. This order shall become effective on February 28, 1973.

(Sec. 408(d)(2), 68 Stat. 512; 21 U.S.C. 346a (d)(2))

Dated: February 23, 1973.

HENRY J. KORP, Deputy Assistant Administrator for Pesticide Programs.

[FR Doc.73-3754 Filed 2-27-73;8:45 am]

#### PART 180-TOLERANCES AND EXEMP-TIONS FROM TOLERANCES FOR PESTI-CIDE CHEMICALS IN OR ON RAW AGRI-CULTURAL COMMODITIES

#### Viable Spores of the Microorganism **Bacillus Thurgiensis Berliner**

A petition (PP 2F1282) was filed by Abbott Laboratories, North Chicago, Ill. 60064, in accordance with provisions of the Federal Food, Drug, and Cosmetic Act (21 U.S.C. 346a), proposing establishment of an exemption from the requirement of a tolerance for residues of the microbial insecticide Bacillus thuringiensis Berliner in or on the raw agricultural commodities brussels sprouts, peas, soybeans, and walnuts.

Based on consideration given the data submitted in the petition and other relevant material, it is concluded that:

- 1. The microbial insecticide is useful for the purposes for which the exemption is being established.
- 2. The exemption established by this order will protect the public health.

Therefore, pursuant to provisions of the Federal Food, Drug, and Cosmetic Act (sec. 408(d)(2), 68 Stat. 512; 21 U.S.C. 346a(d)(2)), the authority transferred to the Administrator of the Environmental Protection Agency (35 FR 15623), and the authority delegated by the Administrator to the Deputy Assistant Administrator for Pesticide Programs (36 FR 9038), § 180,1011 is amended by revising paragraph (b), as follows:

show wherein the person filing will be § 180.263 Phosalone; tolerances for § 180.1011 Viable spores of the microorganism Bacillus thuringiensis Berliner; exemption from the requirement of a tolerance.

> (b) Exemption from the requirement of a tolerance is established for residues of the microbial insecticide Bacillus thuringiensis Berliner, as specified in paragraph (a) of this section, in or on the following raw agricultural commodities: Alfalfa, apples, artichokes, bananas, beans, broccoli, brussels sprouts, cabbage, cauliflower, celery, collards, cottonseed, cucumbers, eggplants, grapes, kale, lettuce, melons, mustard greens, oranges, peas, potatoes, soybeans, spinach, strawberries, sweet corn, tomatoes, turnip greens, and walnuts.

> Any person who will be adversely affected by the foregoing order may at any time on or before March 30, 1973, file with the Hearing Clerk, Environmental Protection Agency, Room 3902A, Fourth and M Streets SW., Waterside Mall. Washington, D.C. 20460, written objections thereto in quintuplicate. Objections shall show wherein the person filing will be adversely affected by the order and specify with particularity the provisions of the order deemed objectionable and the grounds for the objections. If a hearing is requested, the objections must state the issues for the hearing. A hearing will be granted if the objections are supported by grounds legally sufficient to justify the relief sought. Objections may be accompanied by a memorandum or brief in support thereof.

Effective date. This order shall become effective on February 28, 1973.

(Sec. 408(d)(2), 68 Stat. 512; 21 U.S.C. 346a (d)(2))

Dated February 23, 1973.

HENRY J. KORP. Deputy Assistant Administrator for Pesticides Programs.

[FR Doc.73-3750 Filed 2-27-73;8:45 am]

#### Title 41—Public Contracts and Property Management

#### CHAPTER 101-FEDERAL PROPERTY MANAGEMENT REGULATIONS

SUPCHAPTER E-SUPPLY AND PROCUREMENT

PART 101-32-GOVERNMENT-WIDE AU-TOMATED DATA MANAGEMENT SERV-

Implementation of Federal Information Processing Standards Publications (FIPS PUBS) Into Solicitation Documents

This revision corrects and adds appropriate standard terminology developed from Federal Information Processing Standards Publications (FIPS PUBS) initiated by the National Bureau of Standards, U.S. Department of Com-

The table of contents for Part 101-32 is amended by the addition of the following new entry:

101-32.1304-11 FIPS PUB 22, Synchronous Signaling Rates between Data Terminal and Data Communication Equipment. Subpart 101–32.13—Implementation of Federal Information Processing Standards Publications (FIPS PUBS) Into Solicitation Documents

 Section 101-32.1304-9(a) is revised to read as follows:

§ 101-32.1304-9 FIPS PUB 17, Character Structure and Character Parity Sense for Serial-By-Bit Data Communications in the Code for Information Interchange.

(a) FIPS PUB 17 specifies the method of transmitting the standard Code for Information Interchange, FIPS PUB 1, in the serial-by-bit, serial-by-character data transmission. The standard is applicable at the interface between data terminal equipment and data communications equipment. Data terminal equipment transmitting an approved Federal subset or superset of FIPS PUB 1 must comply with FIPS PUB 17. (Technical specifications of the standard are not included with FIPS PUB 17.)

2. Section 101-32.1304-10(a) is revised to read as follows:

§ 101-32.1304-10 FIPS PUB 18, Character Structure and Character Parity Sense for Parallel-By-Bit Data Communications in the Code for Information Interchange.

(a) FIPS PUB 18 specifies the channel assignment for transmitting the standard Code for Information Interchange FIPS PUB 1, in parallel-by-bit, serial-by-character data transmission. The standard is applicable at the interface between data terminal equipment and data communications equipment. Data terminal equipment transmitting an approved Federal subset or superset of FIPS PUB 1 must comply with FIPS PUB 18. (Technical specifications of the standard are not included with FIPS PUB 18.)

Section 101-32.1304-11 is added as follows:

§ 101-32.1304-11 FIPS PUB 22, Synchronous Signaling Rates between Data Terminal and Data Communication Equipment.

(a) FIPS PUB 22 specifies the rates of transferring binary encoded information in synchronous serial or parallel form between data processing terminal and data communication equipment that employ voice band communication facilities. (Technical specifications of the standard are not included with FIPS PUB 22.)

(b) The standard terminology for use in solicitation documents is:

All applicable equipment resulting from this solicitation that is employed with synchronous data communication equipment designed to operate on binary encoded information in either serial or parallel fashion over voice grade communication channels of nominal 4 kHz bandwidth must comply with FIPS PUB 22.

(Sec. 205(c), 63 Stat. 390; 40 U.S.C. 486(c))

Effective date. This regulation is effective on February 28, 1973.

Dated: February 22, 1973.

ARTHUR F. SAMPSON, Acting Administrator of General Services.

[FR Doc.73-3729 Filed 2-27-73;8:45 am]

Title 43-Public Lands: Interior

CHAPTER II—BUREAU OF LAND MANAGE-MENT, DEPARTMENT OF THE INTERIOR

APPENDIX-PUBLIC LAND ORDERS

[Public Land Order 5320]

[Oregon 7308 (Wash.)]

#### WASHINGTON

Withdrawal for National Forest Rock Pits

Correction

In FR Doc. 72-21284 appearing at page 26519 in the issue for Wednesday, December 13, 1972, the following changes should be made:

1. In the description of the Old Bon Jon Rock Pit No. 2849-4.1, the coordinates in the fifth line, now reading "NW¼NW¼", should read "NW¼NE¼ and NE¼NW¼".

2. In the description of the Canyon Creek Rock Pit No. 2926-6.7, in the first line, the letter "H." should read "T.".

Title 46-Shipping

CHAPTER I—COAST GUARD, DEPARTMENT OF TRANSPORTATION

SUBCHAPTER Q—SPECIFICATIONS ICGD 72-183 CR1

#### PART 160—LIFESAVING EQUIPMENT Inflatable Liferafts; Corrections

In FR Doc. 72-14107, appearing at page 17036 for the issue of Thursday, August 24, 1972, the following corrections should be made in Subpart 160.951:

1. Section 160.051-6(f) (3), Inflation cylinder valves and seals, appearing in the center column of page 17041, is corrected in the first sentence by changing "O-rings gaskets" to read "O-rings and gaskets."

2. Section 160.051-7(c)(8), Signals, appearing in the center column of page 17042, is corrected in the first sentence by changing "Subpart 180.021" to read "Subpart 160.021."

Dated: February 22, 1973.

C. R. BENDER, Admiral, U.S. Coast Guard, Commandant.

[FR Doc.73-3715 Filed 2-27-73;8:45 am]

Title 49-Transportation

CHAPTER V—NATIONAL HIGHWAY TRAF-FIC SAFETY ADMINISTRATION, DE-PARTMENT OF TRANSPORTATION

[Docket No. 71-21; Notice 7]

PART 571—FEDERAL MOTOR VEHICLE SAFETY STANDARDS

Lamps, Reflective Devices, and Associated Equipment; Correction

This notice corrects the amendment to 49 CFR 571.108 published on Pebruary 5, 1973 (38 FR 3331), that removed the designation "S5.1" and deleted paragraph S5.2 from Motor Vehicle Safety Standard No. 108.

The amendment inadvertently overlooked the fact that a new paragraph S5.3, concerning lens warpage, had been added to Standard No. 108 on January 4, 1973 (38 FR 743). The notice published on February 5, 1973, should have retained the designation of S5.1, deleted S5.2 and renumbered S5.3.

In consideration of the foregoing, section S5 of 49 CFR 571.108, Motor Vehicle Safety Standard No. 108, is amended by adding the designation "S5.1" to the first paragraph, and changing the designation of paragraph S5.3 to read "S5.2".

Effective date: February 28, 1973. Because the amendment corrects an error and creates no additional burden, good cause has been shown that an effective date earlier than 180 days after issuance is in the public interest.

(Secs. 103, 119, Public Law 89-563, 80 Stat. 718, 15 U.S.C. 1392, 1407; delegation of authority at 49 CFR 1.51)

Issued on February 21, 1973.

DOUGLAS W. TOMS, Administrator,

[FR Doc.73-3695 Filed 2-27-73;8:45 am]

[Docket No. 73-5; Notice 1]

#### PART 575—CONSUMER INFORMATION Subpart A—General

HYDRAULIC BRAKE SYSTEMS

This notice amends the definition section of the regulation on Federal motor vehicle consumer information reflecting previous amendments to definitions in the Federal motor vehicle safety standards.

The definitions of "brake power unit" and "lightly loaded vehicle weight" in 49 CFR 575.2(c) have been obsoleted by recent amendments to these terms in Motor Vehicle Safety Standard No. 105a, Hydraulic Brake Systems (37 FR 17970). "Brake power unit" has been redefined to more accurately describe the characteristics of the component concerned. The term "curb weight" used in defining "lightly loaded vehicle weight" has been replaced by "unloaded vehicle weight" (as defined in § 571.3) as a more precise description of vehicle condition.

speed" should be grammatically a speed "attainable" rather than "obtainable."

In consideration of the foregoing, 49 CFR 575.2(c) is amended as follows:

1. The definition of brake power unit is revised to read: "'Brake power unit' means a device installed in a brake system that provides the energy required to actuate the brakes, either directly or indirectly through an auxiliary device, with the operator action consisting only of modulating the energy application level."

2. The words "curb weight" in subsections (1) and (2) of "Lightly loaded vehicle weight" are changed to "unloaded

vehicle weight."

3. In "Maximum sustained vehicle speed" the word "obtainable" is changed to "attainable."

Effective date: February 28, 1972. Since these amendments are primarily a matter of form and have no significant effect on substantive requirements, it is found for good cause that notice and public procedure thereon is unnecessary, and an immediate effective date is in the public interest.

(Secs. 112, 119, Public Law 89-563, 80 Stat. 718, 15 U.S.C. 1401, 1407; delegation of authority at 49 CFR 1.51)

Issued on February 21, 1973.

DOUGLAS W. TOMS. Administrator.

FR Doc.73-3694 Filed 2-27-73:8:45 am l

#### Title 50-Wildlife and Fisheries

CHAPTER I-BUREAU OF SPORT FISHER-IES AND WILDLIFE, FISH AND WILDLIFE SERVICE. DEPARTMENT OF THE INTERIOR

PART 28-PUBLIC ACCESS, USE, AND RECREATION

Back Bay National Wildlife Refuge, Va.

The following special regulation is issued and is effective March 30, 1973 through December 31, 1973.

§ 28.28 Special regulations; public access, use, and recreation; for individual wildlife refuge areas.

#### VIRGINIA

BACK BAY NATIONAL WILDLIFE REFUGE

A notice of proposed rulemaking was issued on January 12, 1972 (50 CFR Part 28, FR Vol. 27, No. 7) regarding proposed restriction on use of the Back Bay National Wildlife Refuge beach in Virginia by unauthorized motorized vehicles.

Interested persons were given an opportunity to participate in the rulemaking process through submission of comments. As a result of such written comments, and oral statements presented at a public hearing held on this matter in May 1970, the Bureau of Sport Fisheries and Wildlife, Department of the Interior, is publishing the following regulations concerning the use of the Atlantic Ocean Beach within the Back Bay National Wildlife Refuge:

1. All access to or across refuge lands will be subject to the control of the ref-

Finally, "Maximum sustained vehicle uge manager or his designated representative.

2. Access along the beach by motorized vehicles will be allowed only after a permit has been issued by the refuge manager or his designated representative. The refuge manager is authorized to establish a system of permits consistent with the requirements of these regulations. Permits shall be displayed at all times in such manner as to be readily visible on any motor vehicle and shall be nontransferable. Permits may be issued for 1 year, 1 day, or one trip, depending upon reasonable requirements of the applicant, but not to extend beyond December 31 of the year of issuance and are valid for the hours 6 a.m. to 9 p.m. unless otherwise specified by the refuge manager. No motor vehicle will be operated by other than a holder of a valid operator's license and permit and on any portion of a dune except at posted dune crossings. Violation of any refuge regulation will result in cancellation of the permit.

3. Free annual permits will be issued as follows:

(a) To all persons now residing or owning land south of the refuge in the False Cape State Park acquisition area, Virginia. Permits will also be issued to permanent, year-round, full-time residents who can furnish legal proof of such residence prior to January 12, 1972, now living on the Outer Banks in Currituck County, from the North Carolina line south to the village of Carolla, N.C., as well as their successors and assigns, who will be permanent, year-round, full-time residents.

(b) To the school bus transporting children of False Cape residents to and

from school.

(c) To commercial fishermen who have verified their dependence upon egress, ingress, or crossing refuge land for a livelihood.

4. Free daily or single-trip permits will

also be issued to or for:

(a) Service and public utility vehicles on business calls to same residents as described in 3(a) above, upon verification of a request from the residents.

Service vehicles means. Any vehicle owned or operated by or on behalf of an individual, partnership, or corporation engaged in the business of furnishing construction, maintenance, or repair services, including but not limited to building, plumbing, septic tanks, installation or repair of household appliances, carpentry, painting, landscaping, garbage collection, and delivery services.

Public utility vehicles means. Any vehicle owned or operated by a public utility or a public service company enfranchised or licensed to supply Outer Banks residents with electricity, water, or telephone sevice.

(b) Visitors of same residents as described in 3(a) above, after notice in advance, or upon verification, of an anticipated visit.

5. Scientific and wildlife-oriented uses that are compatible with the pri-mary objectives for which the Back Bay National Wildlife Refuge was established as permitted by the refuge manager or his designated representative. These uses include, but are not limited to, waterfowl hunting and surf fishing.

Hunting of waterfowl is permitted on private and State-owned land on the Barbara Hills tract in the False Cape State Park south of the refuge during the open season prescribed by the Commonwealth of Virginia. Those hunters may be issued permits to travel to the hunting area and return to the field headquarters who can verify their ownership, lease, or that they have been assigned a blind by the Virginia Commission of Game and Inland Fisheries in the State hunting area. Applicable Federal, State, and local laws and regulations, and maps showing the designated route to be used are available in the office of the refuge manager.

6. Permits will be available at refuge field headquarters or office in Princess

Anne.

7. Excluded from the restriction of these regulations are any military, fire, emergency, or law enforcement vehicle when used for emergency purposes and official use by an employee, agent, or designated representative of the Federal, State, or local government in the course of his official duties. Also excluded are vehicles required for medical assistance, or to transport sick, injured, aged, handicapped, or other persons needing medical attention or treatment.

8. In an emergency, the refuge manager may suspend, for such period or periods as he shall deem advisable, any or all of the foregoing restrictions on vehicular travel, and he may announce such suspension by whatever means are available. In the event of high winds and waves, storms, or other adverse weather conditions, the refuge manager may close all or any portion of the refuge to vehicular travel for such period as he shall deem advisable in the interest of public safety

9. Violators of these special regulations and all other regulations pertaining to the Back Bay National Wildlife Refuge will be subject to legal action as

prescribed by 50 CFR 27.10.

It has been determined that continued unregulated vehicular use of the refuge beach is seriously damaging the dunes and is detrimental to the primary objectives for which the refuge was established. Therefore, the foregoing regulations are issued, as a result of a detailed study, public hearing, and written comments to preserve the Back Bay National Wildlife Refuge for use by wildlife and wildlife-oriented recreation pursuits. These regulations will apply to all persons and vehicles described in subparagraphs 3, 4, and 5 of paragraph (b) of this section until an improved alternative access becomes available to them.

The refuge, comprising approximately 4,600 acres, is delineated on a map available from the Refuge Manager, Box 6128. Virginia Beach, VA 23456, or from the Regional Director, Bureau of Sport Fisheries and Wildlife, John W. McCormack,

Post Office and Courthouse, Boston, Mass. 02109.

The provisions of this special regulation supplement the regulations which govern recreation on wildlife refuge areas generally, which are set forth in Title 50, Code of Federal Regulations, Part 28, and are effective through December 31, 1973.

> RICHARD E. GRIFFITH, Regional Director, Bureau of Sport Fisheries and Wildlife.

FEBRUARY 21, 1973.

[FR Doc.73-3722 Filed 2-27-73;8:45 am]

#### Title 7-Agriculture

CHAPTER III—ANIMAL AND PLANT HEALTH INSPECTION SERVICE, DE-PARTMENT OF AGRICULTURE

PART 354—OVERTIME SERVICES RELAT-ING TO IMPORTS AND EXPORTS

#### **Commuted Traveltime Allowances**

The purpose of this amendment is to establish commuted traveltime periods as nearly as may be practicable to cover

the time necessarily spent in reporting to and returning from the place at which an employee of the Plant Protection and Quarantine Programs performs overtime or holiday duty when such travel is performed solely on account of such overtime or holiday duty. Such establishment depends upon facts within the knowledge of the Animal and Plant Health Inspection Service.

Therefore, pursuant to the authority conferred upon the Deputy Administrator; Plant Protection and Quarantine Programs by 7 CFR 354.1 of the regulations concerning overtime services relating to imports and exports, the administrative instructions appearing at 7 CFR 354.2, as amended, December 6, 1972 (37 FR 25913) prescribing the commuted traveltime that shall be included in each period of overtime or holiday duty are further amended by deleting or adding (in appropriate alphabetical sequence) the information as shown below:

§ 354.2 Administrative instructions prescribing commuted traveltime.

COMMUTED TRAVELTIME ALLOWANCES

(In hours)

	and the second	Metropolitan area		
Location covered	Served from	Within	Outside	
Pelete:				
Cauch Canalinas	Tampa			
Dental 1	***			
ıdd:	***			
Airport).	Tampa	2		
Add:	Tampa.			
Ogdensburg Roosevelt Town	Ogdensburg Ogdensburg Charleston or Savannah, Ga	1		
Thereas	Abilene			

Effective date. The foregoing amendment shall become effective on February 27, 1973.

It is to the benefit of the public that this instruction be made effective at the earliest practicable date. Accordingly, pursuant to 5 U.S.C. 553, it is found upon good cause that notice and public procedure on this instruction are impracticable, unnecessary, and contrary to the public interest, and good cause is found

for making it effective less than 30 days after publication in the Federal Register.

Done at Washington, D.C., this 22d day of February 1973.

Leo G. K. Iverson,
Deputy Administrator, Plant
Protection and Quarantine
Programs.

[FR Doc.73-3665 Filed 2-27-73;8:45 am]

CHAPTER VII—AGRICULTURAL STABILIZATION AND CONSERVATION SERVICE (AGRICULTURAL ADJUSTMENT), DEPARTMENT OF AGRICULTURE

SUBCHAPTER D-PROVISIONS COMMON TO MORE THAN ONE PROGRAM

[Amdt. 1]

PART 791—AUTHORITY TO MAKE PAY-MENTS WHEN THERE HAS BEEN A FAILURE TO COMPLY FULLY WITH THE PROGRAM

#### Loans and Purchases

Section 791.2 is being revised to provide that, in addition to the making of payments and the issuance of wheat marketing certificates, the Deputy Administrator, State and County Operations, may, under certain circumstances, authorize the making of loans and purchases in cases where a producer fails to comply fully with the program. The revision is issued in accordance with the provisions of the Agricultural Act of 1970, Public Law 91–524. As revised, § 791.2 reads as follows:

§ 791.2 The making of loans, purchases, and payments when there has been a failure to fully comply with the program.

In any case in which the failure of a producer to comply fully with the terms and conditions of a program to which this part is applicable precludes the making of loans, purchases, or payments or the issuance of wheat marketing certificates, the Deputy Administrator, State and County Operations, may nevertheless authorize the making of payments or the issuance of wheat marketing certificates and the making of loans and purchases with respect to the commodities included in the set-aside programs in such amounts as he determines to be equitable in the relation to the seriousness of the default. The provisions of this part shall be applicable only to producers who made a good faith effort to comply fully with the terms and conditions of the program and rendered substantial performance. Any person who feels that he is entitled to consideration under the provisions of this part may file a request therefor with the county committee.

Effective date. Since the foregoing amendment will permit the making of 1972 price support loans and purchases with respect to commodities included in the set-aside programs for wheat, feed grains, and upland cotton, it is essential that the amendment be made effective as soon as possible. It is, therefore, found and determined that compliance with the notice and public procedure provisions of 5 U.S.C. 553 is impracticable and contrary to the public interest. Accordingly, this amendment shall become effective on February 28, 1973.

Signed at Washington, D.C., on February 21, 1973.

KENNETH E. FRICK, Administrator, Agricultural Stabilization and Conservation Service.

[FR Doc.73-3702 Filed 2-27-73;8:45 am]

Title 12-Banks and Banking

CHAPTER VII—NATIONAL CREDIT UNION ADMINISTRATION

PART 701—ORGANIZATION AND OPERA-TION OF FEDERAL CREDIT UNIONS

Insured Loans to Student Members in Eligible Higher Education or Vocational Institutions

Notice is hereby given that the Administrator of the National Credit Union Administration, pursuant to the authority conferred by section 120, 73 Stat. 635, 12 U.S.C. 1766, intends to revise 1701.25 (12 CFR 701.25) as set forth below.

The purpose of the revision is to eliminate the requirement for and amendment to a Federal credit union's bylaws in order for such Federal credit union to make insured loans pursuant to the Higher Education Act of 1965 and the National Vocational Student Loan Insurance Act of 1965.

At the time of enactment of the aforementioned legislation, the language of the Standard Federal Credit Union Bylaws was such that an amendment thereto was necessary in order for a Federal credit union to engage in this type of lending activity.

Since that time, the wording of the Standard Federal Credit Union Bylaws has been changed so that an amendment thereto is no longer required.

Inasmuch as this technical revision will have no adverse effect upon a Federal credit union, it has been determined that the solicitation of comments is not necessary.

In consideration of the foregoing, Part 701 of title 12 of the Code of Federal Regulations is amended by revising § 701.25 to read as follows:

§ 701.25 Insured loans to student members in eligible higher education or vocational institutions.

Notwithstanding the limitations of the Pederal Credit Union Act with respect to loans to members, and the provisions of \$701.21, a Federal credit union may make insured loans to student members pursuant to the power conferred by the Higher Education Act of 1965, title IV. Part B, section 434, Public Law 89-329, 79 Stat. 1247, approved November 8, 1965, and the National Vocational Student Loan Insurance Act of 1965, section 16, Public Law, 89-287, 79 Stat. 1247, approved October 22, 1965. The exercise of this power by a Federal credit union, including the aggregate and individual amounts, terms, and conditions of insured loans to student members, and the necessary practices and procedures in connection therewith, shall be in accordance with the provisions of title IV, Part B, of the Higher Education Act of 1965, the National Vocational Student Loan Insurance Act of 1965, and the regulations issued thereunder.

Effective date. This revision is effective April 2, 1973.

HERMAN NICKERSON, Jr., Administrator.

FEBRUARY 21, 1973.

[FR Doc.73-3691 Filed 2-27-73;8:45 am]

Title 14—Aeronautics and Space

CHAPTER I—FEDERAL AVIATION ADMIN-ISTRATION, DEPARTMENT OF TRANS-PORTATION

[Airspace Docket No. 72-GL-64]

PART 71—DESIGNATION OF FEDERAL AIRWAYS, AREA LOW ROUTES, CON-TROLLED AIRSPACE, AND REPORTING POINTS

Alteration of Control Zone and Transition Area

On page 26531 of the Federal Register dated December 13, 1972, the Federal Aviation Administration published a notice of proposed rule making which would amend §§ 71.171 and 71.181 of Part 71 of the Federal Aviation Regulations so as to alter the control zone and transition area at Houghton, Mich.

Interested persons were given 30 days to submit written comments, suggestions, or objections regarding the proposed amendments.

No objections have been received and the proposed amendments are hereby adopted without change and are set forth below.

These amendments shall be effective 0901 G.m.t., April 26, 1973.

(Sec. 307(a), Federal Aviation Act of 1958, 49 U.S.C. 1348, sec. 6(c), Department of Transportation Act, 49 U.S.C. 1655(c))

Issued in Des Plaines, Ill., on February 6, 1973.

LYLE K. BROWN, Director, Great Lakes Region.

In § 71.171 (38 FR 351), the following control zone is amended to read:

HOUGHTON, MICH.

Within a 6-mile radius of Houghton County Memorial Airport (latitude 47°10'06" N., longitude 38°29'20" W.); within 3 miles each side of the 020° bearing from the Calumet RBN, extending from the 6-mile-radius zone to 6½ miles north of the RBN.

In § 71,181 (38 FR 435), the following transition area is amended to read:

HOUGHTON, MICH,

That airspace extending upward from 700 feet above the surface within an 18-mile radius of the Houghton VOR; and that airspace extending upward from 1,200 feet above the surface within 4½ miles east and 9½ miles west of the 020° bearing from the Calumet RBN, extending from the RBN to 18½ miles north of the RBN; within 4½ miles northeast and 10½ miles southwest of the Houghton ILS localizer northwest course, extending from the airport to 24½ miles northwest; within 4½ miles southeast and

9½ miles northwest of the Houghton VOR 060° radial extending from the VOR to 18½ miles northeast of the VOR; and within 4½ miles southwest and 9½ miles northeast of the Houghton ILS localizer southeast course extending from the airport to 23½ miles southeast.

[FR Doc. 73-3698 Filed 2-27-73;8:45 am]

[Airspace Docket No. 72-NW-2]

PART 71—DESIGNATION OF FEDERAL AIRWAYS, AREA LOW ROUTES, CONTROLLED AIRSPACE, AND REPORTING POINTS

Alteration of Control Zone and Transition
Area

On December 13, 1972, a notice of proposed rule making (NPRM) was published in the Federal Register (37 FR 26531) stating that the Federal Aviation Administration (FAA) was considering an amendment to Part 71 of the Federal Aviation Regulations that would alter the North Bend, Oreg., control zone and transition area.

Interested persons were afforded an opportunity to participate in the proposed rule making through the submission of comments. All comments received were favorable.

In consideration of the foregoing, Part 71 of the Federal Aviation Regulations is amended, effective 0901 G.m.t., April 26, 1973, as hereinafter set forth.

 In § 71.171 (38 FR 351), the North Bend, Oreg., control zone is amended to read as follows:

NORTH BEND, OREG.

Within a 5-mile radius of North Bend Municipal Airport (latitude 43°25'00' N., longitude 124°14'45" W.); within 2 miles each side of the North Bend VORTAC 044° radial, extending from the 5-mile-radius zone to 6.5 miles northeast of the VORTAC; within 2 miles each side of the North Bend VORTAC 111° radial, extending from the 5-mile-radius zone to 4.5 miles east of the VORTAC; within 3 miles each side of the 337° bearing from the Barview RBN, extending from the 5-mile-radius zone to 7 miles northwest of the RBN, and within 3 miles each side of the 241° bearing from the Empire LOM (latitude 43°23'42" N., longitude 124°18'33" W.), extending from the 5-mile-radius zone to 7 miles southwest of the LOM.

2. In § 71.181 (38 FR 435), the North Bend, Oreg., transition area is amended as follows:

In line 8 between the phrase "VOR TAC to 5 miles south of the VORTAC;" and the phrase "within 2 miles each side of the North Bend VORTAC 270° radial," insert "within 2 miles south and 6.5 miles north of the North Bend VORTAC 241° radial, extending from the VORTAC to 17 miles southwest of the VORTAC:"

In line 12, delete "extending from the VORTAC to 12 miles east of the VORTAC." and substitute "extending from the VORTAC to 12 miles east of the VORTAC; within 2.5 miles southeast and 11.5 miles northwest of the North Bend VORTAC 241° radial, extending from the VORTAC to 25.5 miles southwest of the VORTAC." therefor.

(Sec. 307(a), 1110, Federal Aviation Act of 1958, 49 U.S.C. 1348(a), 1510; Executive Order 10854, 24 FR 9565; sec. 6(c), Department of Transportation Act, 49 U.S.C. 1655 (c))

Issued in Washington, D.C., on February 20, 1973.

H. B. HELSTROM, Chief, Airspace and Air Traffic Rules Division.

[FR Doc.73-3699 Filed 2-27-73;8:45 am]

[Airspace Docket No. 72-GL-59]

PART 71—DESIGNATION OF FEDERAL AIRWAYS, AREA LOW ROUTES, CON-TROLLED AIRSPACE, AND REPORTING POINTS

#### Alteration of Transition Area

On page 24767 of the Federal Register dated November 21, 1972, the Federal Aviation Administration published a notice of proposed rule making which would amend § 71.181 of Part 71 of the Federal Aviation Regulations so as to alter the transition area at Port Clinton, Ohio.

Interested persons were given 30 days to submit written comments, suggestions, or objections regarding the proposed amendment.

No objections have been received and the proposed amendment is hereby adopted without change and is set forth below.

This amendment shall be effective 0901 G.m.t., April 26, 1973.

(Sec. 307(a), Federal Aviation Act of 1958, 49 U.S.C. 1348; sec. 6(c), Department of Transportation Act, 49 U.S.C. 1655(c))

Issued in Des Plaines, Ill., on February 6, 1973.

LYLE K. BROWN, Director, Great Lakes Region,

In § 71.181 (38 FR 435), the following transition area is amended to read:

PORT CLINTON, OHIO

That airspace extending upward from 700 feet above the surface within a 7-mile radius of Carl R. Keller Field, Port Clinton, Ohio (latitude 41°30°57" N., longitude 82°51'58" W.) within 3 miles each side of the 082° bearing from the airport extending from the 7-mile radius to 8 miles east of the airport.

[FR Doc.73-3696 Filed 2-27-73;8:45 am]

[Airspace Docket No. 72-WA-11]

PART 71—DESIGNATION OF FEDERAL AIRWAYS, AREA LOW ROUTES, CON-TROLLED AIRSPACE, AND REPORTING POINTS

#### **Designation of Terminal Control Area**

On February 8, 1973, FR Doc. 73-2402 was published in the Federal Register (38 FR 3588) which designated a terminal control area (TCA) for Miami, Fla., effective April 26, 1973.

In the description of Area C the south boundary is described as "\* \* west along Lat. 25°52′34″ N." Public comment indicated a desire to define this boundary by electronic navigational aids or prominent visual landmarks, Subsequent to the publication of the docket in the Federal Register, it was determined that the

boundary in question could be described as "west along Northwest 103d Street."

It is found that notice and public procedure hereon is impracticable because of the imminent charting date and is unnecessary because the amount of airspace involved is extremely small. Additionally, this amendment enhances safety by enabling the VFR pilot to more accurately determine his position in relation to the TCA boundary by allowing a well-known ground feature to be used.

In consideration of the foregoing FR Doc. 73-2402 (38 FR 3588) is amended,

as hereinafter set forth.

In Area C delete "latitude 25°52'34"
N." and substitute "Northwest 103d
Street (identified as 49th Street in the
city of Hialeah)." therefor, After "to the
point of beginning" add "Excluding that
airspace within the Miami, Fla. (International Airport), control zone."

(Sec. 307(a), Federal Aviation Act of 1958, 49 U.S.C. 1348(a); sec. 6(c), Department of Transportation Act, 49 U.S.C. 1655(c))

Issued in Washington, D.C., on February 21, 1973.

H. B. HELSTROM, Chief, Airspace and Air Traffic Rules Division,

[FR Doc.73-3700 Filed 2-27-73;8:45 am]

[Airspace Docket No. 72-GL-60]

PART 71—DESIGNATION OF FEDERAL AIRWAYS, AREA LOW ROUTES, CONTROLLED AIRSPACE, AND REPORTING POINTS

#### **Designation of Transition Area**

On page 24767 of the Federal Register dated November 21, 1972, the Federal Aviation Administration published a notice of proposed rule making which would amend § 71.181 of Part 71 of the Federal Aviation Regulations so as to designate a transition area at De Kalb, Ill.

Interested persons were given 30 days to submit written comments, suggestions, or objections regarding the proposed amendment.

No objections have been received and the proposed amendment is hereby adopted without change and is set forth below.

This amendment shall be effective 0901 G.m.t., April 26, 1973.

(Sec. 307(a) Federal Aviation Act of 1958, 49 U.S.C. 1348; sec. 6(c), Department of Transportation Act, 49 U.S.C. 1655(c))

In § 71.181 (38 FR 435), the following transition area is added:

DE KALB, ILL.

That airspace extending upward from 700 feet above the surface within a 5-mile radius of the De Kalb Municipal Airport (latitude 41°55'45" N.; longitude 88°43'00" W.); and within 3.5 miles each side of the 097° bearing from the De Kalb Municipal Airport, extending from the 5-mile radius to 11.5 miles east of the airport; excluding that airspace that overlies the Chicago, Ill., transition area.

Issued in Des Plaines, Ill., on February 6, 1973.

LYLE K. BROWN, Director, Great Lakes Region. [FR Doc.73-3697 Filed 2-27-73;8:45 am] Title 20-Employees' Benefits

CHAPTER V-MANPOWER ADMINISTRA-TION, DEPARTMENT OF LABOR

PART 625—DISASTER UNEMPLOYMENT ASSISTANCE

#### Week of Unemployment

The definition of "week of unemployment" is revised so that self-employed individuals will be deemed unemployed even though they perform certain specified services or activities.

Part 625 of Chapter V of Title 20 of the Code of Federal Regulations is amended as follows:

Section 625.2(x) is revised to read as follows:

§ 625.2 Definitions.

(x) "Week of unemployment" means, with respect to an individual, any week during which he performs no services and no wages are payable to him or he performs less than full-time work and the wages payable to him are less than 1½ times the amount of the disaster unemployment assistance payable to him for a week of total unemployment; except that a self-employed individual shall be deemed to have a week of unemployment even though he performs services or activities during such week if they are for the sole purpose of enabling him to resume his self-employment.

Effective date. As this is an interpretative regulation, no notice of rulemaking or delay in effective date is required (5 U.S.C. 553) and it shall become effective on February 28, 1973.

Signed at Washington, D.C., this 21st day of February 1973.

PAUL J. FASSER, Jr.,
Deputy Assistant Secretary for
Manpower and Manpower
Administrator.

[FR Doc.73-3746 Filed 2-27-73;8:45 am]

#### Title 21—Food and Drugs

CHAPTER I—FOOD AND DRUG ADMINISTRATION, DEPARTMENT OF HEALTH, EDUCATION, AND WELFARE

PART 121-FOOD ADDITIVES

Food Additives Permitted in Food for Human Consumption; Brominated Vegetable Oil

In the FEDERAL REGISTER of July 28, 1970 (35 FR 12062), the Commissioner of Food and Drugs promulgated an interim food additive regulation for brominated vegetable oil, 21 CFR 121.1234. In the Federal Register of February 1, 1972 (37 FR 2437), as amended in the FED-ERAL REGISTER of December 2, 1972 (37 FR 25705), the Commissioner established a new Subpart H for such interim regulations. Since the regulation for brominated vegetable oil is an interim regulation, it should be included in Subpart H. Therefore Part 121 is hereby amended without by transferring § 121.1234 change to Subpart H as new § 121.4004.

Effective date. This transfer is effective February 28, 1973.

Dated: February 21, 1973.

WILLIAM F. RANDOLPH, Acting Associate Commissioner for Compliance.

IFR Doc.73-3686 Filed 2-27-73;8:45 am ]

#### PART 121-FOOD ADDITIVES Food Additives Permitted in Food for **Human Consumption; Phosalone**

A petition (FAP 1H2659) was filed by Rhodia Inc., Chipman Division, 120 Jersey Avenue, New Brunswick, NJ 08903, in accordance with provisions of the Federal Food, Drug, and Cosmetic Act (21 U.S.C. 348), proposing establishment of a food additive tolerance (21 CFR Part 121) of 15 parts per million for residues of the insecticide phosalone (S-(6chloro-3-(mercaptomethyl)-2-benzoxazolinone) O. O-diethyl phosphorodithoate) in or on dried apricots and dried prunes resulting from application of the insecticide to growing apricots and plums (fresh prunes)

Subsequently, the petitioner amended the petition by proposing a tolerance of 40 parts per million on dried prunes and withdrawing the proposed tolerance on dried apricots. (For a related document, see this issue of the Federal Register

page 5337).

The Reorganization Plan No. 3 of 1970, published in the FEDERAL REGISTER of October 6, 1970 (35 FR 15623), transferred (effective December 2, 1970) to the Administrator of the Environmental Protection Agency the functions vested in the Secretary of Health, Education, and Welfare for establishing tolerances for pesticide chemicals under section 406, 408, and 409 of the Federal Food, Drug, and Cosmetic Act, as amended (21 U.S.C. 346, 346a, and 348). Pesticide and food additive tolerances for phosalone have previously been established.

## § 121.1226 Phosalone.

with the Hearing Clerk, Environmental Protection Agency, Room 3902A, Fourth and M Streets SW., Waterside Mall, Washington, D.C. 20460, written objections thereto in quintuplicate. Objections shall show wherein the person filing will be adversely affected by the order and specify with particularity the provisions of the order deemed objectionable and the grounds for the objections. If a hearing is requested, the objections must state the issues for the hearing. A hearing will be granted if the objections are supported by grounds legally sufficient to justify the relief sought. Objections may be accompanied by a memorandum or brief in support thereof.

Effective date. This order shall become effective on February 28, 1973.

(Sec. 409(c) (1), (4), 72 Stat. 1786; 21 U.S.C. 348(c) (1), (4))

Dated: February 23, 1973.

HENRY J. KORP. Deputy Assistant Administrator for Pesticide Programs.

IFR Doc.73-3755 Filed 2-27-73:8:45 am1

#### SUBCHAPTER C-DRUGS PART 138-DRUGS; OFFICIAL NAMES

Additions, Deletions, and Changes in Listing of Names

In the Federal Register of January 27. 1972 (37 FR 1248), a notice was published

proposing that § 138.2 be amended by deleting from the table the official names "benazoline" and "poncuronium" their accompany chemical names or descriptions and molecular formulae and by adding certain additional items to the table therein as official names for drugs.

A single comment was received on the proposal pointing out certain minor technical or editorial errors. Accordingly, the Commissioner of Food and Drugs concludes that the proposal, except for the proposed name "epinephryl borate," should be adopted with minor technical or editorial changes. The name "epinephryl borate" is being withheld pending further evaluation.

Therefore, pursuant to provisions of the Federal Food, Drug, and Cosmetic Act (sec. 508, 76 Stat. 1789; 21 U.S.C. 358) and the Administrative Procedures Act (sec. 552, 80 Stat. 383, as amended, 81 Stat. 54; 5 U.S.C. 552) and under authority delegated to the Commissioner of Food and Drugs (21 CFR 2.120), § 138.2 is amended by:

- 1. Deleting from the table the names "benazoline" and "poncuronium" and their accompanying chemical names or descriptions and molecular formulae. and
- 2. Alphabetically inserting in the table the following official names for drugs:

§ 138.2 Drugs; official names.

the Administrator of the Environmental	-		
Protection Agency the functions vested	Official name	Chemical name or description	Molecular formula
in the Secretary of Health, Education,	The state of the s	2.3734707977 7077079, V2.347979 7 <b>8</b> 784799	Mosecume sormans
and Welfare for establishing tolerances	Aceteleveteine	N. A patral r constains	CT NO S
for pesticide chemicals under section 406,	Adenosine	N-Acetyl-L-cysteine. 6-Amino-9-8-p-ribofuranosyl-9H-purine.	CoHaNiso.
406, and 409 of the Federal Food, Drug	Allobarbital	5,5-Diallylbarbituric acid.	CuHnNyOs
and Cosmetic Act, as amended (21 U.S.C.	Ambuphylline	5.5-Dially barbituric acid. Theophylline, compound with 2-amino-2-methyl-1-propanel	CtHaN4OnCaHnNO
346, 346a, and 348). Pesticide and food	Aminacrine	P-Amino-z-methyl-i-propanot     P-Amino-z-methyl-i-propanot     A substance produced by Streptomyces canus.	CiiHibN2
additive tolerances for phosalone have	Anisotropine	Tropine 2-propelyalerate	C.H.NO
breviously bear and the prositione have	Artegraft	Tropine 2-propylvalerate	CHRISOI
previously been established.		has been subjected to enzymatic direction with ficin and tanned	
Having evaluated the data in the peti-	Blalamiasi		The same of the sa
and other relevant material it is	Butansrazina	5.5'-Diallyl-a, a'-bis(diethylamino)-m,m'-bitolyl-4,4'-diol	CnHaNiO1
bounded that the tolerance chould be		hotanone	CaHaNiOS
votabiished.	Calcium carbaspirin.	Calcium callandata Magatata assessment & mith	CuHuCaOuCHiNiO
Therefore, pursuant to provisions of			CaHaClaNO2
the act (see 400(a) (1) (4) TO State	STATISTICS OF THE PARTY OF THE	to be between the case of the special states distributed the Cas-	
the act (sec. 409(c) (1), (4), 72 Stat.	Cellulase	A concentrate of cellulose-splitting enzymes derived from Aspergil-	
1786; 21 U.S.C. 348(c) (1), (4)), the au-		tue niger and other sources.	
with Mallalerred to the Administrator	Cetalkonium.	In a niger and other sources.  Benzylhexadecyldimethylammenium ion.  3-Chlore-o-(2-(dimethylamino)ethyl]benzhydrol.	CnHaN*
of the Elivironmental Destastion Agency	Chlordantoin	2-Chloro-œ-{2-(dimethylamino)ethyl]benzhydrol. 5-(1-Ethylpentyl)-3-[(trichloromethyl)thiojhydrantoin	CoHNCINO
*** 10023). Snd the outhority dole	Chlocheridina	11. Howard hard a bloom to the land of the	CHHRUMNIUM
White Marin Artender to the Tangette	Chlorindanol	7-Chloro-4-indanol.	CaHaCHO
Administrator for Decticida	Chlorphenesin	7-Postantesy recessor(p-charopheny) biguandej 7-Chloro 4-indunol. 3-(p-Chlorophenoxy)-1,2-propanediol.	CaHitClO1
Programs (36 FR 9038), § 121.1226 is re-	Chiorphentermine	4-Chloro-α,α-dimethylphenethylamine	CisHuClN
vised to read as follows:	Cloftpearban	+ Chioro-a, a-tunitay paenethy lamine 1-Cinnamy1-dipheny inethy piperazine 4.4 Dichloro-3-(trifinoromethyl) carbanilide	Call R. N. O
Total as Ioliows:	Cyclopenthiazide	www.minuto-o-stoxenopentatingentati-a.sequinating-233-1.2.4-pentanchia-	CnHaClNiO <sub>4</sub> S <sub>4</sub>
§ 121.1226 Phosalone.		diarine-7-spifonamide I 1-diovide	
Tolon	Ethylesteanol	2,2'-Dihydroxy-1-methoxybenzophenone	CaHaO <sub>t</sub>
Tolerances are established for resi-	Floxuridine	19-Nor-17a-pregn-1-en-17g-ol. 2-Deoxy-5-fluorouridine. 6a 9-Diffuoro-118, 16a, 17,21-tetrahydroxypregna-1,4-diene-3,20-	CaHaO
	Fluorinonide	6α,9-Diffnoro-11β, 16α, 17,21-tetrahydroxypregna-1.4-diene-3.20-	CaHaFaOr
	61	dione, cyclic 16,17-acetal with acetone, 21-acetate.	The state of the s
zoxazolinone) O,O-diethyl phosphorodi-	Hernelmannine	dione, cyclic 16,17-acetal with acetone, 21-acetate.  2-Amino-2-deoxy-5-r-glucopyranose.  Hexamethylenebis[2-flucorey)ddinethylammonium] ion.  Cobinamide hydroxide phosphate, 3-ester with 5,6-dimethyl-1-acetalynamosylboximidasels, bross-ser.	C <sub>4</sub> H <sub>n</sub> NO <sub>5</sub>
thicate) in or on the following processed	Hydroxocobalamin	Cobinamide hydroxide phosphate 3 ester with 5 6 directhyl.	Calla Calla Calla Calla
foods when present following processed		t-ribofuranosylbenzimidazole, inner salt.	CHRISCOMIONE
foods when present therein as a result	Inositol niscinate	mpo-Inositol hexanicotinate	CoHuN <sub>2</sub> Ou
	Iron acribitar	5-Acetamido-2,4,6-trilodo-N-methylisophthalamic acid.  A sterile, colloidal solution of a complex of trivalent iron, sorbitol.	CuH <sub>2</sub> I <sub>2</sub> N <sub>2</sub> O <sub>4</sub>
	11011 201 14104-111111	and citric reid stabilized with destrip and sorbital	
40 parts per million in or on dried	Ketamine	(d-)-2-(a-Chlorophonell, 2. (mathed amino) and above some	CaHaCINO
	Levamfetamine	(-) -a-Methylphenethylamine 1-[[2-(Diethylamino)ethyl]amino]-4-methylthioxanthen-9-one	C <sub>4</sub> H <sub>n</sub> N
20 parts per million in an an anti-tra	Lucanthone	1-[[2-(Diethylamino)ethyl]amino]-4-methylthioxanthen-9-one	CnH1/N108
20 parts per million in or on raisins.	Medrysone	8 Lysine vasopressin 118-Hydroxy-6e-methylpregn-4-ene-3, 20-dione	CaHaNn0a8a
fected by the foregoing order may at any	Meprednisone	17,21-Dihydroxy-165-methylpregna-1,4-diene-3,11,20-trione	CnHmOs
time on or before March 30, 1973, file	Mesoridazine	17,21-Dihydroxy-165-methylpregna-1,4-diene-3,11,20-trione 19-(2(1-Methyl-2-piperidy) ethyll-2-(methylsuifinyl) prenothiazine 2,1(2,464-bibbo-4/thibi-2-3)	CnHmN1OS1
00, 1010, IIIC	MOSECULIO	2-[(2-Methylbenzo(b]thien-3-yl)methyl]-2-imidazoline	CuHuN <sub>2</sub> 8

Official name	Chemical name or description	Molecular formula
Minocylcine	4,7-Bis(dimethylamino)-1,4,4a,5,5a,6,11,12a-octahydro-3,10,12,12a-	CnHnN <sub>1</sub> O <sub>7</sub>
The state of the s	tetrahydro-1,11-dloxo-2-naphthacenecarboxamide.	C 77 110
Valoxone	(-)-17-Allyl-4,56-epoxy-3,14-dihydroxymorphinan-0-one	Chilingo,
difuraldezone	6-Nitro-2-furaldehy de semioxamazone	CHINO
xybennene	2-Hydroxy-4-methoxybenzophenone	Chuilloi
xychlorosene	The hypochlorous acid complex of a mixture of the phenyl sulfonate	
	derivatives of aliphatic hydrocarbons.	CHARA
ancuronium	1,1'-(3α, 17β-Dihydroxy-5α-andrestan-2β, 16β-ylene)bis[1-methyl-	CitHetN1Ot+
	piperidinium ion discetate.	CHO
hthalofyne	Mono(1-ethyl-1-methyl-2-propynyl) phthalate	ChHu04
'iperacetazine	10-[3-[4-(2-Hydroxyethyl)piperidino]propyl]phenothiarin-2-yl	CnHnN1018
	methyl ketone.	
olovalene	Liquid nonionic surfactant polymer of the polyoxypropylene poly-	
	exyethylene type, having an average molecular weight of 3000.	COTTO
olyglycolic acid	Poly(oxycarbonylmethylene)	(CaltaOr)a
Polymacon	Poly(2-bydroxyethyl methacrylate)	(C <sub>4</sub> H <sub>10</sub> O <sub>1</sub> ) <sub>n</sub>
regnenolone	36-Hydroxypregn-6-en-20-one	CHILIPOL
Propiolactone	2-Oxetanone; #-proptolactone.	Cilitaria
yrithlone zinc		CHEINIGISTAN
'yrrocaine		CuHnN:0
Juinaldine blue	1-Ethyl-2-[3-(1-ethyl-2(1H)quinolylidene)propenyl] quinolinium	CaHaClN <sub>1</sub>
	chloride.	OTTOR
Sulfisobenzone	5-Benzoyl-4-hydroxy-2-methoxybenzenesulfonic acid	CuHnO <sub>4</sub> S
Surgibone	Bone and cartilage obtained from bovine embryos and young	
	calves.	CuHuO1
restolactone	13-Hydroxy-3-exo-13,17-secoandresta-1,4-dien-17eic acid &-lactone	Callanos
Thiphenamil	S[2-(Diethylamino)ethyl] diphenylthioacetate	CaHaNiO+
Thongonium	Hexadecyl 2-(p-methoxybenzyl)-2-pyrimidinylaminolethyl)-	CHRISTO
	dimethylammonlum ion.	CnH <sub>2</sub> ChN <sub>2</sub> O
Triclocarban	3,4,4'-Trichlerocarbanilide	CnHnF <sub>4</sub> NO <sub>2</sub>
Priffuperidol	4'-Flouro-4-[4-hydraxy-4-(\alpha,\alpha,\alpha-trifluoro-m-tolyl) piperidinol	CHITTE INOI
	butyrophenone.	
Tyloxapol	p-(1,1,3,3-Tetramethylbutyl)phenol polymer with formaldehyd	*
	ether with polyethylene glycol.	

Effective date. This order shall become effective March 30, 1973.

(Sec. 508, 76 Stat. 1789; 21 U.S.C. 358; sec. 552, 80 Stat. 383, as amended by 81 Stat. 54; 5 U.S.C. 552)

Dated: February 20, 1973.

WILLIAM F. RANDOLPH. Acting Associate Commissioner for Compliance.

[FR Doc.73-3610 Filed 2-27-73:8:45 am]

#### Title 32-National Defense

#### CHAPTER I-OFFICE OF THE SECRETARY OF DEFENSE

SUBCHAPTER G-CIVIL DEFENSE

#### PART 188-DEVELOPMENT, USE, MARK-ING AND STOCKING OF FALLOUT

The Deputy Secretary of Defense approved the following addition of Part 188. The purpose of this Part is to update references to Office of Civil Defense, now the Defense Civil Preparedness Agency (DCPA), and to revise the section on marking and stocking since DCPA no longer procures subsistence stocks or fallout shelter signs. In addition, this Part authorizes the Military Departments to procure their own signs, to budget for subsistence stocks if a military requirement exists, and to make plans for the emergency stocking of fallout shelters from locally available sources.

Sec.

Purpose and Scope. 188.1

Applicability. 188.2

188.3 Definitions.

Policy and Objectives. 188.4

Procedures. 188.5

Technical Standards for Fallout Shel-

AUTHORITY: 50 U.S.C., App. 2287; E.O. 10952 of July 20, 1961; E.O. 11490 of October 28,

#### § 188.1 Purpose and Scope.

This part provides objectives, policies and criteria for development, use, mark-

ing and stocking of fallout shelters at Department of Defense installations located in the 50 United States, the District of Columbia, Puerto Rico, and the territories and possessions of the United States under the provisions of 50 U.S.C., App. 2287; Executive Order 10952 dated July 20, 1961; and Executive Order 11490 dated October 28, 1969.

#### § 188.2 Applicability.

The provisions of this part apply to the Military Departments (including Reserve Forces and National Guard organizations) and Defense Agencies (hereinafter referred to collectively as "DOD Components").

#### § 188.3 Definitions.

For the purposes of this part, the fol-

lowing definitions will apply:

(a) "Protection Factor (PF)." The relation between the amount of fallout radiation which would be received by a completely unprotected person compared to the amount which would be received by a person in a fallout shelter. Example: A shelter with a PF of 40 means that a person inside the shelter would be exposed to a radiation dose rate onefortieth of that to which he would be exposed in the same location if unprotected.

(b) "Fallout Shelter." A structure or contiguous group of structures or space therein, which can provide protection to the occupants from fallout gamma radiation with a PF of at least 40, and meet space, ventilation and other shelter

standards as set forth in § 188.6. (c) "DOD Personnel." Milit Military and civilian personnel regularly assigned to DOD installations, as well as those whose duty or conduct of routine business or service operations would cause them to be present on a DOD installation during the greater part of the working day.

(d) "Adjacent Community." An inhabited area under the jurisdiction of civilian authority which is so located with respect to a DOD installation that the people living therein could feasibly

use DOD shelter space on the installation or that DOD personnel could feasibly use shelter spaces located therein.

#### § 188.4 Policy and objectives.

The Department of Defense has a requirement to provide fallout shelters for (a) all DOD Personnel, and (b) of adjacent communities citizens where feasible and necessary pursuant to programs developed under 50 U.S.C. App. 2287, and Executive Orders 10952 and 11490. The Department of Defense, by its actions and example in providing fallout shelters, can further demonstrate to the public its preparedness for any eventuality, including nuclear attack.

(1) The objective is the provision of fallout shelters at all DOD installations. either under the provisions of this part or pursuant to DOD Manual 4270.1-M. "DOD Construction Criteria Manual."1 Measures taken under DOD Manual 4270.1-M1 will be integrated with the overall measures taken by each DOD Component under this Part.

(2) To the extent determined by the commander concerned that installation operational considerations permit, fallout shelter spaces and the next best available fallout protection (less than PF 40) in excess of the requirements of a DOD installation, will be made available to citizens of adjacent communities with shelter deficits.

 (i) If requested by the commander concerned, local Civil Defense officials will designate shelter managers for such shelters, or next best available fallout protection, who should be made accountable to installation commanders for shelter management and control of shelter occupants.

(ii) When fallout shelter spaces and next best available protection are made available to an adjacent community, the local Civil Defense official will be responsible for any emergency stockage of such space.

#### § 188.5 Procedures.

(a) Each DOD Component will develop plans or update existing plans for providing fallout shelter to protect all DOD personnel on installations under its jurisdiction and for making failout shelter available to citizens of adjacent communities as needed. If fallout shelter space is not available for all DOD personnel, use will be made temporarily of available fallout shelter in adjacent communities and of the next best available fallout protection on DOD installations and in adjacent communities until sufficient fallout shelter space is available on the installation. The plans and programs will be consistent with the following:

(1) All facility projects proposed for inclusion in an annual military construction program (DOD Directive 7040.4") will be designed using techniques and standards developed by the Defense Civil

<sup>2</sup> Copies available from Government Print-

<sup>\*</sup>Filed as part of original Copies available from the U.S. Naval Publications and Forms Center, 5801 Tabor Avenue, Phila-delphia, PA 19120, Attention: Code 300.

Preparedness Agency (DCPA) to maximize fallout protection (i) when such can be done without impairing the purnose for which the construction is authorized or the effectiveness of the structure, and (ii) where expenditures for maximizing fallout protection will not exceed 1 percent of the military construction authorization for the project in which the fallout protection is included. (Where two or more facilities or projects are being constructed on an installation, the 1-percent limitation may be combined and applied to a single facility or a number of facilities or projects, when such application will result in more fallout protection or is needed to meet minimum fallout protection standards in such facilities or projects. and provided that 1 percent of the total installation military construction program authorization is not exceeded.)

(2) When fallout shelter can be provided in a facility at a cost which is more economical than that of any other alternative method, shelter may be programed in a specific item regardless of the percentage of item total cost. Notification of exceeding the 1 percent authorization will be made by individually identifying the scope and cost of shelter on the "Military Construction Project

paragraph (b) of this section.)

(b) Each DOD Component when submitting annual military construction programs under DOD Directive 7040.4 will include on the DD Form 1391 for facilities which might reasonably be expected to include fallout protection, a statement of the number of fallout shelter spaces proposed to be provided by that project, or, if no shelters are provided, the reasons therefor. (Facilities which obviously contain no provisions for personnel (such as aircraft rumways) are excluded from the provisions of this Part and from computation of the 1 percent allowable expenditure.)

(c) With respect to those National Guard funds which represent a Federal contribution to a State project, the appropriate State officials will be strongly encouraged to use standards for planning, design, and construction which will maximize protection for the public in accordance with section 3002(4) of Ex-

ecutive Order 11490.

(d) When sufficient fallout shelter is available on a DOD installation for DOD personnel and when sufficient fallout shelter is available to adjacent communities, no further significant construction or major alteration costs will be incurred for the provision of additional fallout shelter. Continuous emphasis, however, will be given to design and construction techniques which could add to the fallout protection capability of a structure at nominal or no additional cost, particularly if the shelter-use plan of the installation or the adjacent community will be enhanced.

(e) Since DCPA stocks are no longer available (except shelter signs and radiation detection kits), each DOD Component will prepare shelter utilization plans, including plans for stocking shelters in a crisis situation. These plans will

include all shelters required to meet installation needs and those required by and made available to adjacent communities. In preparing such plans, the following actions will be taken:

(1) Follow the procedures set forth in the Federal Civil Defense Guide, Part D, Ch. 2, "Provisioning Shelters," September 1964 insofar as is possible. Within the terms of the Federal Civil Defense Guide, Part D, Ch. 2, "Provisioning Shelters," September 1964 commanding officers are construed to be "local civil defense directors" and military installations are construed to be "political subdivisions."

(2) Notify the appropriate District Engineer, Army Corps of Engineers or the Engineering Field Divisions, Naval Facilities Engineering Command (CE/ NAVFAC) when buildings at an installation designated as fallout shelters are ready for marking and stocking.

- (3) Maintain those standard fallout shelter signs which are already in place and, when appropriate, continue to obtain and post new signs for as long as they are available. Signs may be obtained from the appropriate CE/NAVFAC office. These organizations may assist in posting signs if requested. If no signs are available, individual installations will provide signs or markings from their own resources. Any such markings should be similar to the standard signs and readily identifiable as to purpose. See Federal Civil Defense Guide Publication FG-C-8.1, "Handbook of Instructions for Posting Fallout Shelter Signs," June 1964.
- (4) Maintain any stocks of survival rations, water, medical and sanitation kits already in place for as long as feasible. Prepare plans for the emergency stocking of the shelters from locally available sources (commissary, mess, dipensary, etc.), or other sources, insofar as practicable for both immediate crisis and strategic warning situations. Budget for the procurement and maintenance of stocks on a continuing basis for those situations where a completely justified military requirement can be shown to exist.
- (5) Continue to obtain from the DCPA such items as are available (radiation monitoring kits) or which may become available, and continuously maintain stocks of such items. See Federal Civil Defense Guide, Part D, Ch. 2, "Provisioning Shelters," September 1964."

#### § 188.6 Technical standards for fallout shelters.

(a) General. The following technical standards have been extracted from Department of the Army, Office of Civil Defence\* Technical Memorandum 69-1, April 5, 1969, and modified slightly to meet military code requirements. Of all standards, the protection factor is of greatest importance and should receive priority in design if the designer is constrained by cost. The standards themselves do not constitute authority to exceed the 1 percent limitation on costs

(see § 188.5) and, in some cases, will have the effect of limiting occupancy of a shelter. However, every attempt should be made to conform as closely to these standards as the primary function of the facility and budget constraints will permit.

(b) Standards.

- Protection Factor: 40 (see § 188.3
   computed for least protected area of shelter.
- (2) Floor Space: 10 square feet of usable space per person with a head room of 6½ feet.
  - (3) Volume: 65 cubic feet per person.
    (4) Ventilation: The shelter shall have
- a ventilation rate sufficient to maintain a daily average Effective Temperature (ET) of not more than 82° F, for at least 90 percent of the days of the year. ET is an empirical index which combines in a single number the effect of temperature, humidity, and air movement on the sensation of warmth or cold felt by the human body. (Definition is by the American Society of Heating, Refrigeration and Air Conditioning Engineers.) This rate of ambient air is shown in Fig. 1.3 To prevent air vitiation, the minimum rate of fresh air supply shall be 3 cubic feet per minute per shelter occupant, except that the maximum daily average effective temperature requirement of 82° ET for 90 percent of the days is an overriding requirement. The minimum recommended shelter temperature to be maintained during the occupancy period is
- (5) Filters: Filters are not required for ventilation systems with protected or hooded fresh air intakes provided that the normal face velocity at the intake is less than 150 feet per minute. Filters designed for normal ventilation requirements should be adequate for use in emergencies under fallout conditions.

(6) Structural: See DOD Manual 4270.1-M, October 1972.1

(7) Fire Resistance: See DOD Manual 4270.1-M, October 1972.1

(8) Hazards: Hazardous utility lines, such as steam, gas, oil, etc., should not be located in or near the shelter unless provision is made to control such hazards

by valving or other means.

- (9) Access and Egress: As a minimum, shelters should have at least one unit of access and egress width for every 200 shelter occupants. (A unit width is 22 inches, the space required for free travel of one column of people.) In no case shall a single passage width be less than 24 inches nor shall there be less than two widely separated means of egress. They shall be designed so that any normal size adult can readily enter or leave the shelter.
- (10) Lighting: The following levels are deemed adequate for emergency occupancies:
- Sleeping areas: 2-foot candles at floor level.
- (ii) Activity areas: 5-foot candles at floor level.
- (iii) Administrative and medical areas: 20-foot candles at desk level.

<sup>\*</sup>Copies available from the Defense Civil Preparedness Agency, Washington, D.C. \*Now the Defense Civil Preparedness

Agency.

<sup>\*</sup> Filed as part of original.

<sup>&</sup>lt;sup>1</sup> Copies available from Government Printing Office.

<sup>\*</sup>See footnote on page 5344.

(11) Electrical Power: Electrical power may or may not be available from normal sources in a fallout situation. Therefore, where emergency power is available, it may be tied into shelters. Consideration should also be given to use of local unit and installation portable emergency generators to provide power for fallout shelters. Where such generators are included in fallout shelter plans, the plans should also include 2-weeks fuel supply for each generator and electrical tie-in of the generators to minimum essential operational and environmental circuitry. Wiring from the generators should be through a panel with a double throw switch to service shelter circuits from either normal or emergency power. Simplified instructions should be provided and conspicuously marked wherever action will be required by the shelter occupants in order to activate an emergency power system.

MAURICE W. ROCHE,
Director, Correspondence and
Directives Division OASD
(Comptroller).

(FR Doc.73-3682 Filed 2-27-73;8:45 am)

# SUBCHAPTER M—MISCELLANEOUS PART 204—TEST AND EVALUATION Development Test and Evaluation

The policies stated in Part 204 are primarily the same as those established by several Deputy Secretary of Defense memorandums and by Part 213. However, this new part does make more precise certain of the policies and includes policy for some areas not previously stated. In particular, the new part includes:

- A. The purpose and phasing of Development Test and Evaluation (D.T. & E.) in the acquisition process.
- B. The T. & E. policies for major ships of a class.
- C. The T. & E. policies for one-of-akind systems.
- D. More precise language and procedures for the relationship of test and evaluation plans and results to the Development Concept Papers/Defense Systems Acquisition Review Council (DCP/DSARC) process.
- E. The policy for granting of waivers of required test and evaluation on less than major programs as well as major programs.

This part also codifies the responsibilities of the Deputy Director of Defense Research and Engineering (Test and Evaluation) as previously specified by the Deputy Secretary of Defense.

The Deputy Secretary of Defense has approved the following:

#### PART 204-TEST AND EVALUATION

Sec. 204.1 Purpose. 204.2 Scope and applicability. 204.3 Policies and principles. 204.4 Waivers. 204.5 Exclusions.

Sec

204.6 Responsibilities of the Deputy Director of Defense Research and Engineering, Test and Evaluation (DD (T&E)).

204.7 Reporting requirements.

AUTHORITY: 5 U.S.C. 301, 522.

#### § 204.1 Purpose.

This part establishes policy for the conduct of test and evaluation by the Military Departments and Defense Agencies (hereinafter referred to collectively as "DOD Components") in the acquisition of defense systems (§ 204.2 through § 204.5). In addition, it codifies the responsibilities of the Deputy Director of Defense Research and Engineering, Test and Evaluation (DD(T&E)) (§ 204.6).

#### § 204.2 Scope and applicability.

The provisions of this part encompass major programs of defense systems acquisition as designated by the Secretary of Defense (described in § 213.2 of this subchapter) and apply to all DOD Components that are responsible for such programs. In addition, it provides principles to be applied by the DOD Components in their acquisition of defense systems that do not fall in the "major acquisition programs" category.

#### § 204.3 Policies and principles.

(a) General.

(1) Test and evaluation shall be commenced as early as possible and conducted throughout the system acquisition process as necessary to assist in progressively reducing acquisition risks and in assessing military worth.

(2) Acquisition schedules will be based, inter alia, upon accomplishing test and evaluation milestones prior to the time that key decisions which commit significant added resources are to be made.

(3) Before the initiation of development of a new system, test and evaluation using existing systems, or modifications thereto, may be appropriate to help define the military need for the proposed new system and to estimate its military utility. Determination of military worth, need, and utility will be accomplished in accordance with other DOD directives.

(4) All test and evaluation activities shall consider environmental issues and provide assessments for review as early as possible in the test planning cycle. (See Part 214 of this subchapter.)

(b) Development Test and Evaluation (D.T. & E.). D.T. & E. is that test and evaluation conducted to: Demonstrate that the engineering design and development process is complete; demonstrate that the design risks have been minimized; demonstrate that the system will meet specifications; and estimate the system's military utility when introduced. D.T. & E. is planned. conducted, and monitored, by the developing agency of the DOD Component, and the results thereof are reported by that agency to the responsible Military Service Chief or Defense Agency Director.

 D.T. & E. shall be started as early in the development cycle as possible and include testing of component(s), subsystem(s), and prototype or preproduction model(s) of the entire system. Compatibility and interoperability with existing or planned equipments and systems shall be tested.

(2) During the development phase following the Program Initiation Decision (Milestone I), adequate D.T. & E. shall be accomplished to demonstrate that technical risks have been identified and that solutions are in hand.

(3) During the full-scale development phase and prior to the first major production decision, the D.T. & E. accomplished shall be adequate to insure: That engineering is reasonably complete; that all significant design problems (including compatibility, interoperability, reliability, maintainability, and logistical considerations) have been identified; and that solutions to the above problems are in hand.

(4) For those systems which have a natural interface with equipment of another Component or may be acquired by two or more Components, joint D.T. & E. may be required. Such joint testing will include participation and support by all affected Components as appropriate.

(c) Operational Test and Evaluation (O.T. & E.). O.T. & E. is that test and evaluation conducted to estimate the prospective system's military utility, operational effectiveness, and operational suitability (including compatibility, interoperability, reliability, maintainability, and logistic and training requirements), and need for any modifications. In addition, O.T. & E. provides information on organization, personnel requirements, doctrine, and tactics. Also it may provide data to support or verify material in operating instructions, publications, and handbooks. O.T. & E. will be accomplished by operational and support personnel of the type and qualifications of those expected to use and maintain the system when deployed, and will be conducted in as realistic an operational environment as possible. O.T. & E. will normally be conducted in phases, each keyed to an appropriate decision point During full-scale development O.T. & E. will be accomplished to assist in evaluating operational effectiveness and suitability (including compatibility, interoperability, reliability, maintainability, and logistic and training requirements). O.T. & E. will be continued as necessary during and after the production period to refine these estimates, to evaluate changes, and to reevaluate the system to insure that it continues to meet operational needs and retains its effectiveness in a new environment or against a new threat.

(1) In each DOD Component there will be one major field agency (or a limited number of such major field agencies) separate and distinct from the developing/procuring command which will be responsible for O.T. & E. and which will:

(i) Report the results of its independent test and evaluation directly to the Military Service Chief or Defense Agency Director.

(ii) Recommend directly to its Military Service Chief or Defense Agency

Director the accomplishment of adequate O.T. & E.

(iii) Insure that the O.T. & E. is ef-

- (2) In addition, each DOD Component will provide within its immediate headquarters staff a full-time, strong, focal point organization to assist the independent O.T. & E. field agency and to keep its Military Service Chief or Defense Agency Director fully informed as to needs and accomplishments.
- (3) Operational testing should be separate from development testing. How-ever, development testing and early phases of operational testing may be combined where separation would cause delay involving unacceptable military risk, or would cause an unacceptable increase in the acquisition cost of the system. When combined testing is conducted, the necessary test conditions and test data required by both the DOD Component developing agency and O.T. & E. agency must be realized. In addition, the separate Component O.T. & E. agency must: Insure that the combined test is so planned and executed as to provide the necessary operational test information: participate actively in the test; and provide separate evaluation of the resultant operational test information.
- (4) Acquisition programs will be so structured that at least an initial phase of operational test and evaluation (I.O.T. & E.) will be accomplished prior to the first major production decision adequate to provide a valid estimate of expected system operational effectiveness and suitability (including compatibility, interoperability, reliability, maintainability, and logistic and training requirements). Pilot production items will be employed for LO.T. & E. wherever practicable. Prototypes, if they are reasonably representative of the expected production items, may be employed, where there otherwise would be delay involving unacceptable military risk or unacceptable increased acquisition costs.
- (5) For more complex systems, additional phases of O.T. & E. may be required and performed with pilot or preproduction items subsequent to the first major production decision but prior to the availability of first production items. When production items are available in sufficient quantity, follow-on phases of O.T. & E. adequate to meet the full objective outlined above will be accomplished by the appropriate DOD Component's independent O.T. & E. agency.
- (6) For those systems which have a natural interface with equipment of another Component, or may be acquired by two or more Components, joint O.T. & E. will be conducted where required. Such joint testing will include participation and support by all affected Components as appropriate.
- (d) Test and Evaluation for Major Ships of a Class. The long design, engineering, and construction period of a major ship will normally preclude completion of the lead ship and accomplishment of test thereon prior to decision to proceed with follow ships. In lieu

thereof, successive phases of D.T. & E. and O.T. & E. will be accomplished as early as practicable at test installations and on the lead ship so as to rapidly reduce risks and thereby minimize the need for modification to follow ships.

(1) When combat system complexity warrants, there will be constructed a combat system test installation wherein the weapon, sensor, and information processing subsystems are integrated through their interfaces in the manner expected in the ship class. Adequate initial D.T. & E. and O.T. & E. of the integration of those subsystems will be accomplished thereon prior to the first major production decision on follow ships. To the degree practicable first generation subsystems will have been approved for service use prior to the initiation of integrated operational testing. Where subsystems cannot be service approved prior to the initial operational testing, their integration will be tested at the test site installation as early as possible in their acquisition cycle.

(2) For new ship types incorporating major technical advancements not earlier proven in hull or non-nuclear-propulsion design, a prototype incorporating these advancements will be employed. If the major technological advancements are contemplated in only some features of the hull or non-nuclear-propulsion design, the test installation need incorporate only the applicable new features. Adequate test and evaluation on such prototype will be completed prior to the first major production decision on follow ships.

(3) The prototyping of Navy nuclear propulsion plants will be accomplished in accordance with the methods in use by the Atomic Energy Commission. Construction of the lead and follow ships will be done in the sequence now being used.

(4) For all new ship classes, continuing phases of O.T.&E. on the lead ship will be conducted at sea as early in the acquisition process as possible for specified systems or equipments and, if required, full ship operational evaluation to the degree feasible.

(5) A description of the subsystems to be included in any test site or test prototype, the schedules to accomplish test and evaluation, and any exceptions to the above policies will be set forth in the initial and any subsequent DCPs and approved by the Secretary of Defense.

(e) Test and Evaluation for One-of-a-Kind Systems. For one-of-a-kind systems, or systems involving procurement of only a very few over an extended period, the principles of D.T. & E. of component(s), subsystem(s), and prototype or first production model(s) of the entire system will be applied. Compatibility and inter-operability with existing or planned equipments will be tested. O.T. & E. will be conducted as early as possible by the O.T. & E. agency as necessary to provide a valid estimation of operational suitability and effectiveness.

(f) Production Acceptance Test and Evaluation (P.A.T. & E.). P.A.T. & E. is test and evaluation of production items to demonstrate that the items procured fulfill the requirements and specifications of the procuring contract or agreements. It is the responsibility of each DOD Component to accomplish the necessary P.A.T. & E. throughout the production phase of the acquisition process.

(g) Integrated T. & E. Plans. The DOD Component will prepare as early as possible in the acquisition process, and prior to the initiation of full-scale development, an overall test and evaluation plan to identify and integrate the effort and schedules of all T. & E. to be accomplished and to insure that all necessary T. & E. is accomplished prior to the key decision points. This plan will be kept current by the DOD Component.

(h) Defense Systems Acquisition Review Council (DSARC)/Development Concept Paper (DCP) Procedures for Major Defense Saytems.

(1) The DCP prepared for use at the time of the Program Initiation Decision (Milestone I) for a major defense system will identify the critical questions and areas of risk to be resolved by test and evaluation. It will also provide a summary statement of test objectives, schedules, and milestones. The DSARC in its review will determine the adequacy of the statement of questions and issues and of test objectives and schedules.

(2) When the DOD Component proposes to initiate full-scale development, the revised DCP will give the results of T. & E. accomplished to that date, an updated statement of critical questions and areas of risk still needing test to resolve, and a detailed statement of test plans and milestones. The DSARC will assess and comment to the Secretary of Defense as to the adequacy of T. & E. progress and of planned T. & E. to occur prior to the first major production decision.

(3) The DSARC in its review prior to the first major production decision will assess and comment to the Secretary of Defense as to the adequacy of test results to support a decision to proceed with major production and the adequacy of plans and schedules for any remaining testing.

(4) In case of DCP revisions and DSARC reviews subsequent to the first major production decision, an updated assessment of test results and plans and schedules for additional test and evaluation will be presented.

#### § 204.4 Waivers.

(a) In the case of major programs, any waiver of the accomplishment of the T. & E. as outlined in the approved DCP will be granted only by the Secretary of Defense.

(b) For other than major programs, the DOD Components will designate the minimum threshold for definition of less than major programs. For such programs the waiver of the required T. & E. will:

(1) Within the Military Departments, be granted only by the Secretary, the Under Secretary, or such Assistant Secretary as the Secretary may designate.

(2) Within the Department of Defense Agencies, be granted only by the Director.

#### § 204.5 Exclusions.

Test and evaluation of nuclear weapons subsystems which are governed by other joint DOD/AEC agreements are excluded from the foregoing provisions of this part.

- § 204.6 Responsibilities of the Deputy Director of Defense Research and Engineering, Test and Evaluation (DD(T&E)).
- (a) The DD(T&E) has across-theboard responsibility for OSD in test and evaluation matters. This responsibility includes:
- (1) Reviewing test and evaluation policy and procedures applicable to the Department of Defense as a whole and recommending changes he believes appropriate directly to the Secretary of Defense.
- (2) Monitoring closely the test and evaluation planned and conducted by the DOD Components for major acquisition programs and for such other programs as he believes necessary.
- (3) Assisting in the preparation of, and/or reviewing, the test and evaluation sections of DCP's and program memoranda (PM's).
- (4) For major programs, reporting to the DSARC and the Worldwide Military

Command and Control System Council as appropriate, and directly to the Secretary of Defense for such programs, at each major milestone decision point his assessment as to the adequacy of the identified critical issues and questions to be resolved by test and evaluation, test plans and schedules, and the adequacy of the accomplished T. & E. to justify the action recommended for that milestone decision.

- (5) Monitoring closely such joint testing as is accomplished by the DOD Component in connection with their planned acquisition of specific systems. In addition, initiating and coordinating the accomplishment of such additional joint testing as is necessary, with specific delegation to an appropriate Component (or Components) of all practical aspects of the joint test.
- (6) Coordinating and reviewing the test and evaluation of foreign systems for possible DOD use.
- (7) Fulfilling OSD responsibilities for the National and major Service test facilities.
- (8) Monitoring, only to the extent required to determine the applicability of results to weapon system acquisition or modification, that test and evaluation:

- (i) Directed by the Joint Chiefs of Staff which relates to the single integrated operational plan (SIOP) operational factors.
- (ii) Conducted primarily for development or investigation of organizational or doctrinal concepts.
- (b) To accomplish these duties, statements of critical issues for DCP's/PM's, test plans for their resolution, and test results will be made available to DD(T&E) at his request as early as developed.

#### § 204.7 Reporting requirements.

The reporting requirements prescribed herein are exempt from formal approval and control in accordance with III.D.3., of DOD Directive 5000.19, "Policies for the Management and Control of DOD Information Requirements," June 2, 1971.

MAURICE W. ROCHE, Director, Correspondence and Directives Division, OASD (Comptroller).

[FR Doc.73-3683 Filed 2-27-73;8:45 am]

<sup>&</sup>lt;sup>1</sup>Filed as a part of original, Copies available from the U.S. Naval Publications and Forms Center, 5801 Tabor Avenue, Philadelphia, PA 19120, Attention: Code 300.

# **Proposed Rule Making**

This section of the FEDERAL REGISTER contains notices to the public of the proposed issuance of rules and regulations. The purpose of these notices is to give interested persons an opportunity to participate in the rule making prior to the adoption of the final rules.

#### DEPARTMENT OF HEALTH, EDUCATION, AND WELFARE

Food and Drug Administration [ 21 CFR Part 278 ]

REBUILDING AND REASSEMBLY OF DIAGNOSTIC X-RAY EQUIPMENT

Notice of Proposed Rule Making

When Congress enacted the Radiation Control for Health and Safety Act of 1968, it stated clearly in the declaration of purpose "that the public health and safety must be protected from the dangers of electronic product radiation." In order to implement this congressional intent, the act provided for the development of an electronic product radiation control program which was to include the development and administration of performance standards to control the emission of electronic product radiation from electronic products \* \* \*." Pursuant to that mandate, the Food and Drug Administration has developed a performance standard for diagnostic X-ray systems and their major components, which was promulgated (21 CFR 278.213) on August 15, 1972 (37 FR 16461) and will be applicable to products manufactured after August 15, 1973.

Since the promulgation of this performance standard, it has come to the attention of the Commissioner of Food and Drugs that certain questions have arisen regarding the applicability of the performance standard to diagnostic Xray equipment originally assembled prior to the August 15, 1973, applicable date of the performance standard, but then subsequently rebuilt or reassembled after that date

The Commissioner recognizes that this is a matter of some significance. It is estimated that the sale of used X-ray equipment may be as high as 40 percent of the total sales of X-ray equipment. Furthermore, the Commissioner recognizes that much of the used X-ray equipment that is now taken in on trade and resold would not meet the requirements of the performance standard without substantial modification and expense on the part of the owner.

In order to clarify the position of the agency on this matter, therefore, the Commissioner proposes to amend the regulations governing enforcement of the Radiation Control for Health and Safety Act of 1968 to make it clear that all diagnostic X-ray equipment reassembled, rebuilt, or refurbished after the August 15, 1973, applicable date of the performance standard must comply with all applicable portions of that standard.

The Commissioner is aware that interpretation of the coverage of the performance standard to include such used equipment may cause hardship for certain members of the affected industry, particularly those dealing in used X-ray equipment. Balanced against this hardship, however, is the danger to the public health which is posed by the continued use of older X-ray equipment not complying with the standard. Because of the durability of many of the major components of such equipment, it is clear that this X-ray equipment will pose continuing unnecessary radiation hazards for the foreseeable future unless a policy is adopted which will have the effect of bringing it into compliance with the performance standard.

The Commissioner has therefore determined to implement a policy that any diagnostic X-ray system which is rebuilt, reassembled, or refurbished after August 15, 1973, must comply with the diagnostic X-ray performance standard (§ 278.213 of this chapter) just as if it had been manufactured and assembled initially after that date. The policy would not be applicable to equipment disassembled merely for the purpose of reassembly in another location, if this change of location is not associated with a change in ownership of the equipment and if the equipment is not rebuilt or refurbished in any other way.

It is proposed to make these amendments effective upon publication in the Federal Register following the public comment period.

Therefore, pursuant to provisions of the Radiation Control for Health and Safety Act of 1968 (secs. 354, 355, 356, and 358, 82 Stat. 1173–1175, 1177; 42 U.S.C. 263b–263d, 263f) and under authority delegated to him (21 CFR 2.120), the Commissioner proposes to amend Part 278 by adding a new § 278.103 as follows:

§ 278.103 Applicability of performance standard for diagnostic X-ray systems to rebuilt or reassembled X-ray equipment.

(a) Any person, corporation, or company which rebuilds, reassembles, or refurbishes diagnostic X-ray equipment after August 15, 1973, shall rebuild, reassemble, or refurbish such equipment in a manner so that it complies with the requirements of § 278.213 of this part, except as provided in paragraph (c) of this section.

(b) Paragraph (a) of this section applies regardless of whether the X-ray equipment assembled after August 15, 1973, is partially or even principally composed of used parts. Any rebuilding, reassembling or refurbishing, except as provided in paragraph (c) of this section, is considered to be manufacturing within the meaning of the act.

(c) Diagnostic X-ray equipment disassembled for the purpose of subsequent reassembly in another location without an associated change of ownership, and which is not in any other way rebuilt or refurbished, is not subject to paragraphs (a) and (b) of this section.

Interested persons may, within 60 days after publication hereof in the FEDERAL REGISTER, file with the Hearing Clerk, Department of Health, Education, and Welfare, Room 6-88, 5600 Fishers Lane, Rockville, MD 20852, written comments (preferably in quintuplicate) regarding this proposal. Comments may be accompanied by a memorandum or brief in support thereof. Received comments may be seen in the above office during working hours, Monday through Friday.

Dated: February 15, 1973.

WILLIAM F. RANDOLPH,
Acting Associate Commissioner
for Compliance.

[FR Doc.73-3498 Filed 2-27-73;8:45 am]

#### [ 21 CFR Part 278 ]

CONTROL OF ELECTRONIC PRODUCT RA-DIATION; ASSEMBLY OF DIAGNOSTIC X-RAY SYSTEMS

Notice of Proposed Rule Making

Pursuant to the authority of the Public Health Service Act as amended by the Radiation Control for Health and Safety Act of 1968 (Public Law 90-602, 42 U.S.C. 263b et esq.), notice is hereby given of a proposal to amend Subpart B of Part 278 by adding a new § 278.102 which would set forth interpretive policy concerning assembly of diagnostic X-ray systems in specific situations.

Performance standards for tronics products, § 278.213 Diagnostic X-ray systems and their major components, applies both to specified major components which are manufactured after August 15, 1973, and to systems which incorporate one or more of such components. Section 278. 213-1(c) requires that specified components manufactured after August 15, 1973, be certified by their manufacturers as meeting the provisions of the standard applicable to those components, and be so labeled. Section 278.213-1(d) requires that assemblers who assemble one or more certified component(s) into an X-ray system after August 15, 1973, submit a report either certifying that the components were assembled in compliance with the component manufacturer's instructions or reporting that he was unable, due to noncompatibility between components, to comply with the component manufacturer's instructions in assembling the certified components into the system.

One aspect of the manufacture of diagnostic X-ray equipment which differs from that of some other electronic products is that most X-ray systems are assembled at the place of use rather than at a factory. Generally, the assembly procedures will affect the performance of the system with regard to the standard. There are, therefore, two distinct manufacturing processes addressed in the standard; the manufacture of the specified major components, and the assembly of the system at the place of use.

The primary purpose of the proposed amendments is to provide interpretation of the meaning of the date of manufacture of components and systems, in order to clarify the applicability of the standard to situations in which a component is physically produced before August 15, 1973, but assembled into a system after August 15, 1973.

The policy proposed for such cases is that the date of manufacture shall be considered the date the component is sold to a purchaser if this occurs after August 15, 1973. Sections 278.102 (a) and (b) would address such situations.

Section 278.102(a) would establish the policy that the standard would not apply to equipment assembled after August 15, 1973, if the major components (as listed in § 278.213–1(a) (1)) so assembled were manufactured and sold to a purchaser on or before that date, and are not certified by the component manufacturer under the provisions of § 278.213–1(c). No report of assembly would be required in such a situation. If any of the components so assembled are certified, however, the assembler would be required to file a report pursuant to § 278.213–1(d).

Section 278.102(b) would require that any component(s) (as listed in § 278.-213-1(a)(1)) sold to a purchaser after August 15, 1973, and assembled into an X-ray system must have been certified by the component manufacturer pursuant to § 278.213-1(c) regardless of the date of the physical production of such component(s). The assembler would be required to file a report of the assembly of these components in such a situation. In the cases above, the term purchaser is used as defined in § 278.100(n).

The amendments also address the assembly of noncompatible components into X-ray systems all of whose major components are certified. Generally, these would be relatively new systems, initially assembled after August 15, 1973, and containing major components manufactured after that date. In such situations, compatible major components should be readily available and it would not be necessary to permit the assembler to assemble noncompatible components into such a system and submit a report of noncompatibility pursuant to § 278.213-1(d)(2). Therefore, § 278.102(c) would be added to prohibit the installation of noncompatible components into an X-ray system previously certified under § 278.-213-1 (c) and (d) (1). It would prohibit assemblers from assembling, after August 15, 1973, any noncompatible, major component(s) (as listed in § 278.213-1(a)(1)) into X-ray systems which contain other such major components, if all such components are certified in accordance with § 278.213-1(c).

These amendments would assure that a purchaser buying X-ray equipment after the applicable date of the standard would receive only equipment which complies with the standard and is so certified. It is proposed to make these amendments effective upon republication in the Federal Register following the public comment period.

Therefore, the Commissioner of Food and Drugs, pursuant to the Public Health Service Act, as amended by the Radiation Control for Health and Safety Act of 1968 (secs. 354, 355, 356, and 358, 82 Stat. 1173–1175, 1177; 42 U.S.C. 263b–263d, 263f) and under authority delegated to him (21 CFR 2.120), proposes to amend Part 278, by adding a new § 278.-102, as follows:

## § 278.102 Policy on assembly of diagnostic X-ray equipment.

(a) X-ray equipment assembled after August 15, 1973, will not be subject to the provisions of § 278.213 provided the major components, as specified in § 278.-213-1(a) (1), so assembled were manufactured and sold to a purchaser prior to August 15, 1973, and are not certified in accordance with § 278.213-1(c). The assembler shall file a report in accordance with § 278.213-1(d) (1) or § 278.213-1(a) (2) if the components so assembled into the X-ray system include one or more components certified pursuant to § 278.213-1(c).

(b) X-ray components specified in § 278.213-1(a) (1) which are sold to a purchaser after August 15, 1973, and assembled into an X-ray system shall be only those which have been certified by the component manufacturer in accordance with § 278.213-1(c). The assembler of such certified components shall file a report pursuant to § 278.213-1(d) (1) § 278.213-1(d) (2) if the components so

(c) X-ray components specified in \$273.213-1(a) (1) which are assembled after August 15, 1973, into an X-ray system containing components listed in \$278.213-1(a) (1), all of which are certified pursuant to \$278.213-1(c), shall be assembled in accordance with the instructions of the component manufacturer(s). The assembler may not file a report of noncompatibility, as defined in \$278.213-1(d) (2), for such acts of assembly.

Interested persons may, within 60 days after publication hereof in the Federal Register, file with the Hearing Clerk, Department of Health, Education, and Welfare, Room 6-88, 5600 Fishers Lane, Rockville, MD 20852, written comments (preferably in quintuplicate) regarding this proposal, Comments may be accompanied by a memorandum or brief in support thereof. Received comments may be seen in the above office during working hours, Monday through Friday.

Dated: February 15, 1973.

WILLIAM F. RANDOLPH,
Acting Associate Commissioner
for Compliance,

[FR Doc.73-3499 Filed 2-27-73;8:45 am]

#### DEPARTMENT OF TRANSPORTATION

Federal Aviation Administration

[14 CFR Part 71]

[Airspace Docket No. 72-SO-86]

CONTROL AREA
Proposed Alteration

The Federal Aviation Administration (FAA) is considering an amendment to Part 71 of the Federal Aviation Regulations that would alter Control 1152 and designate a new control area adjacent to it.

Interested persons may participate in the proposed rule making by submitting such written data, views, or arguments as they may desire. Communications should identify the airspace docket number and be submitted in triplicate to the Director, Southern Region, Attention: Chief, Air Traffic Division, Federal Aviation Administration, Post Office Box 20636, Atlanta, GA 30320. All communications received on or before March 30, 1973, will be considered before action is taken on the proposed amendment. The proposal contained in this notice may be changed in the light of comments received.

An official docket will be available for examination by interested persons at the Federal Aviation Administration, Office of the General Counsel, Attention: Rules Docket, 800 Independence Avenue SW., Washington, DC 20591, An informal docket also will be available for examination at the office of the Regional Air Traffic Division Chief.

As part of this proposal relates to the navigable airspace outside the United States, this notice is submitted in consonance with the ICAO International Standards and Recommended Practices.

Applicability of International Standards and Recommended Practices by the Air Traffic Services, FAA, in areas outside domestic airspace of the United States is governed by Article 12 of and Annex 11 to the Convention on International Civil Aviation, which pertain to the establishment of air navigation facilities and services necessary to promoting the safe, orderly, and expeditious flow of civil air traffic. Their purpose is to insure that civil flying on international air routes is carried out under uniform conditions designed to improve the safety and efficiency of air operations.

The International Standards and Recommended Practices in Annex 11 apply in those parts of the airspace under the jurisdiction of a contracting state, derived from ICAO, wherein air traffic services are provided and also whenever a contracting state accepts the responsibility of providing air traffic services over high seas or in airspace of undetermined sovereignty. A contracting state accepting such responsibility may apply the International Standards and Recommended Practices to civil aircraft in a manner consistent with that adopted for airspace under its domestic jurisdiction.

In accordance with Article 3 of the Convention on International Civil Aviation, Chicago, 1944, state aircraft are exempt from the provisions of Annex 11 and its Standards and Recommended Practices. As a contracting state, the U.S. agreed by Article 3(d) that its state aircraft will be operated in international airspace with due regard for the safety of civil aircraft.

Since this action involves, in part, the designation of navigable airspace outside the United States, the Administrator has consulted with the Secretary of State and the Secretary of Defense in accordance with the provisions of Executive Order 10854

The FAA proposes to amend the description of Control 1152 by deleting "Including the airspace extending upward from FL 230 \* \* \*" and all that follows.

The FAA further proposes to designate a new control area described as follows: "That airspace east of Myrtle Beach, S.C., extending upward from 2,000 feet MSL bounded on the east by Control 1150, on the south by Control 1152, and on the west and north by a line 3 nautical miles from and parallel to the shoreline

The above action would restore the limits of Control 1152 to a channel of airspace associated with the route between Charleston and Smelt intersection. The new control area proposed generally encompasses the geographical limits of Warning Area W-177. It will provide joint military/FAA use of this airspace; thus, will expedite traffic and enhance ATC radar vectoring capability.

This amendment is proposed under the authority of sections 307(a) and 1110 of the Federal Aviation Act of 1958 (49 U.S.C. 1348(a) and 1510), Executive Order 10854 (24 FR 9565) and section 6(c) of the Department of Transportation Act (49 U.S.C. 1655(c)).

Issued in Washington, D.C., on February 21, 1973.

CHARLES H. NEWPOL. Acting Chief, Airspace and Air Traffic Rules Division.

[FR Doc.73-3701 Filed 2-27-73;8:45 am]

#### ATOMIC ENERGY COMMISSION

[ 10 CFR Part 50 ]

LICENSING OF PRODUCTION AND UTILIZATION FACILITIES

Environmental Effects of Transportation of Fuel and Waste From Nuclear Power Reactors; Notice of Hearing

On February 5, 1973, the Atomic Energy Commission published in the Feb-ral Register (38 FR 3334) a notice that it was considering amendment of its regulations in 10 CFR Part 50, Appendix D. Interim Statement of General Policy and Procedure: Implementation of the National Environmental Policy Act of 1969 (Public Law 91–190)," to deal spedifically with consideration of environmental effects associated with the transportation of fuel and waste in the indiridual cost-benefit analyses for lightwater-cooled nuclear power reactors. The notice scheduled an informal rule making hearing on the possible amendments

would be designated in a notice to be published in the FEDERAL REGISTER at a later

Notice is hereby given that the location of the hearing will be New Executive Office Building, Room 2010, 17th and H Street NW., Washington, D.C.

A hearing board consisting of Max D. Paglin, Esq.—Chairman, Dr. William E. Martin, and Dr. David B. Hall, will pre-

(Sec. 161, 68 Stat. 948; Sec. 102, 83 Stat. 853. 42 U.S.C. 2201, 4332)

Dated at Washington, D.C. this 27th day of February 1973.

For the Atomic Energy Commission.

PAUL C. BENDER. Secretary of the Commission.

[FR Doc.73-3951 Filed 2-27-73; 10:20 am]

#### FEDERAL TRADE COMMISSION [ 16 CFR Part 256 ]

GUIDES FOR THE LAW BOOK INDUSTRY

Notice of Opportunity To Present Written Views, Suggestions, Objections or Pertinent Information

Proposed Guides for the Law Book Industry are hereinafter set forth and are today made public by the Commission for consideration by industry members and other interested or affected parties pursuant to the Federal Trade Commission Act, as amended, 15 U.S.C. 41, et seq., and the provisions of Part 1, Subpart A, of the Commission's procedures and rules of practice, 16 CFR 1.5, 1.6.

Opportunity is hereby extended by the Federal Trade Commission to any and all persons, firms, corporations, organizations or other parties affected by or having an interest in the proposed Guides for the Law Book Industry, to present to the Commission their views concerning the guides, including such pertinent information, suggestions, or objections as they may desire to submit. For this purpose, copies of the proposed guides, which are advisory in nature as to the applicability of legal requirements, may be obtained upon request to the Commission, Data, views, information, objections, and suggestions may be submitted by letter, memorandum, brief, or other written communication not later than May 29, 1973, to the Assistant Director, Division of Rules and Guides, Bureau of Consumer Protection, Federal Trade Commission, Pennsylvania Avenue and Sixth Street NW., Washington, D.C. 20580. The Commission particularly desires to receive comments with regard to § 256.14, dealing with upkeep service, including any suggested alternatives thereto. Written comments received in the proceeding will be available for examination by interested parties at the Commission's Washington address and will be fully considered by the Commission.

Text of the proposed guides follows:

on April 2, 1973, at 10 a.m. and indicated proved by the Federal Trade Commission.

that the location and presiding officer They are proposed Guides which are made available to all interested or affected parties for their consideration and for submission of such views, suggestions, objections or other pertinent information as they may care to present, due consideration to which will be given by the Commission before proceeding to final action on the proposed Guides.

> These Guides are designed to assist sellers, publishers, marketers, and advertisers of law books in selling, distributing, and advertising such products in a manner which conforms with the Federal Trade Commission Act, as amended (15 U.S.C. sec. 41 et seq.). Their purpose is to encourage voluntary compliance with the Act by those whose practices are subject to the jurisdiction of the Commission. in the interest of protecting the public and effecting more widespread and equitable observance of laws administered by the Commission. Proceedings to prevent deceptive practices in the advertising. sale, and distribution of law books may be brought under the Federal Trade Commission Act. Briefly stated, the Act makes it illegal for one to engage in "unfair methods of competition in commerce and unfair or deceptive acts or practices in commerce."

Sec. 256.0	Definitions			-			
200.0	Definitions	OL	terms	48	used	ın	this
West and	part.	100					

General disclosures. 256.2

Disclosures relative to supplementation. 256.3

Disclosures relative to sets or series. 256.4 New revisions or replacement sets or

256.5 Representations, express or implied, describing a work as "new," rent," or "up-to-date." cur-

256.6 Disclosures relative to misleading titles.

Representations relative to works not 256.7 yet published.

256.8 Representations relative to home State designations. 256.9

Catalogs. 256.10 Subscription renewal notices.

256.11 Disclosures on publications. 256.12 Home State designations on publications.

256.13 Disclosures on supplements.

256.14 Upkeep service.

256.15 Billing practices.

256.16 Misrepresentation (general).

AUTHORITY: 38 Stat. 717, as amended; 15 U.S.C. 41-58.

#### § 256.0 Definitions of terms as used in this part.

(a) Industry Product means any law book, publication (including pamphlets and the like), series, service, law research materials, supplements (including pocket part supplements, replacement pages and the like), and other printed materials of similar nature sold, offered for sale or distributed by industry members; not included are secondhand or used law materials.

(b) Industry Member means any person, firm, corporation, publisher, advertiser, dealer, organization, or other seller engaged in the publication, sale, or distribution of industry products.

#### § 256.1 General disclosures.

Direct-mail promotional materials <sup>1</sup> designed to solicit the sale of specific industry products should clearly disclose:

(a) Name and address of the publisher;(b) Full title of the book, set, or series

including any subtitles;

(c) Surname and given name or initials of author, editor, or compiler; if more than two, surname and given names or initials of at least two, or designate if authored, edited, or compiled by publisher's editorial staff;

(d) Latest copyright date of the advertised publication and whether supple-

mented;

(e) In the case of a reprint, publisher and date of the original work reprinted, reprint dates, and name and address of the reprint publisher;

(f) Whether an advertised book or publication is part of a set or series and, if so, full title of said set or series;

(g) Amount of shipping and/or handling charges, if any, and specify the charges even where provided free for prepaid orders;

(h) A synoptic description of the limited coverage of the subject matter where the title of the advertised publication is

general;

NOTE: If a title or representation is general, and the subject matter of the publication is more limited in scope than the title thereof, this fact must be clearly and conspicuously disclosed (e.g., The Law of Landlord & Tenant deals with the subject of leases; Torts by John Smith deals with negligence law; criminal Law by Homey deals with homicide).

(i) Type of binding (e.g. permanently bound with pocket parts, postbound (compression-binder type), looseleaf, paperback, etc.), or an illustration or picture of the publication. [Guide 1]

## § 256.2 Disclosures relative to supplementation.

Direct-mail promotional materials designed to solicit the sale of specific industry products should clearly disclose:

- (a) Where an advertised work is being supplemented, or supplementation is being contemplated, the general type of supplementation (e.g., pocket part supplements (bound, unbound, or pamphlet type), or replacement pages, etc.), and the approximate frequency of supplementation;
- (b) Where an advertised work is supplemented, whether or not latest pocket parts or supplements will be supplied free with original purchase and/or period of time within which free supplementation will be supplied;
- (c) If there is an offer of credit or discount for supplements with original purchases, the period of time for said offer;

# (d) Whether supplementation to the advertised work has been abandoned, or

advertised work has been abandoned, or is going to be abandoned within 6 months of issuance of the advertisement, and the date or approximate date for abandonment of supplementation. [Guide 2]

§ 256.3 Disclosures relative to sets or series.

Direct-mail promotional materials designed to solicit the sale of specific industry products should clearly disclose:

(a) For a multivolume set, the number or estimated number of volumes to complete the set, and the estimated publication schedule;

(b) Where a set or series is complete, the date of completion therefor and the total number of books therein;

(c) Where offer is of set or series, a general description of subjects covered under said set or series title,

[Nore: Industry members should clearly indicate scope of the work, e.g., set may be titled Encyclopedia of Hawaiian Law but it may not be a full encyclopedic treatment of Hawaiian law. It may only cover automobile, real property (landlord and tenant) laws of Hawaii];

(d) Where volumes in a set are not sequentially numbered (sequential numbering system may include split-numbered volumes, e.g., Volume 1-A) the type of numbering system or designation system used to denote volume sequence (e.g., stars, diamonds, letters, etc.). [Guide 3]

## § 256.4 New revisions or replacement sets or series.

In cases where a publisher replaces or substantially revises a set or series without providing at least six (6) months' advance notice (to purchasers of the precursor work) of such revision or replacement, such publisher should offer to the purchaser either:

(a) Full refund for the obsolete work, less reasonable charges for the period of use of the work within the 6-month

period, or

(b) Full credit on the obsolete work toward purchase of the new work less reasonable charges for the period of use of the obsolete work within the 6-month period.

Note: In determining whether refund or credit must be made available under this section, the Commission will consider whether or not the publisher continues full supplementation of the precursor set or series.

[Guide 4]

# § 256.5 Representations, express or implied, describing a work as "new," "current" or "up-to-date".

No direct-mail promotional materials designed to solicit the sale of specific industry products should:

(a) Contain terminology which expressly or impliedly represents that the advertised or offered publication is new when said publication is more than 1 year old at the time of the offer or dissemination of the advertisement (some examples of terms suggesting new publications are: "Announcing", "newly revised," "New 8th edition," "Just Reprinted");

(b) Represent a publication as current or up-to-date unless the work itself, or the supplementation thereto is current or up-to-date, considering the amount and nature of legal activity in the particular area of law covered on the date of issuance of the advertisement; but in no event should the copyright date, printing date or end-of-coverage date for such supplementation be fore than 1 year from the date of issuance of the ad; (e.g., some areas of the law and thus some works may require monthly supplementation for currency while others may be kept sufficiently current by annual supplementation.) (Guide 5]

#### § 256.6 Disclosures relative to misleading titles.

Direct-mail promotional materials designed to solicit the sale of specific industry products should clearly disclose:

- (a) By whom all or substantial parts of a publication are authored or edited where a title contains the name of a person who did not author or edit, or only partially authored or edited the actual publication. Such name should appear in immediate conjunction with the title in a clear and conspicuous manner: Example: Jones on Mortgages. Fifteenth Edition, Edited by Samuel Smith.
- (b) Other or prior titles and last copyright date where the book or publication or substantially the same book or publication is or was published separately and/or as part of a set or as part of two or more sets, under identical or different titles Ie.g., Smith on Mortgages is also published as Volume 9 of The Symposium on Real Property Law (1980); or—Smith on Mortgages is substantially the same book as—or is based on—or is composed of material also found in—Volume 9 of the Symposium on Real Property Law (1980) (or words to that effect) 1;
- (c) Other or prior titles and last copyright date where the book or publication or substantially the same book or publication is or was published elsewhere and/or in another format or language under identical or different titles le.g., Brown on Leases, Revised Edition, published under the title of Landlord and Tenant (1980); or Brown on Leases, Revised Edition, is composed primarily of materials from Landlord and Tenant (1980) (or words to that effect);
- (d) Which substantial portions of the advertised book or publication came from other sources and the identity of such source by title and last copyright date where the material in the advertised book or publication is substantially based on or is substantially extracted from another source such as an encyclopedia, treatise, etc. [e.g., Chapter 1 of this book is based on the author's article in 97 Harvard Law Review 283 (1980)];
- (e) Original title and last copyrish date of precursor publication where the advertised publication is a revision or a new edition under an old or new title. [Guide 6]

Where the direct-mail advertising of specific publications consists of a promotional package containing more than 1 advertising piece (e.g., a brochure and/or cover letter, order form, and/or reply card, etc.), the disclosures required by Guides 1, 2, 3, and 5 must appear clearly and conspicuously, in a place where they are likely to be noticed, on at least 1 piece of the promotional advertising package. The promotional package should also conform with Guides 4, 6, and 7.

#### § 256.7 Representations relative works not yet published.

Promotional materials designed to solicit the sale of specific industry products should not expressly or impliedly hold out a publication as having been printed or published at the time of the offer when such is not the fact. Advertising relative to works not yet published should clearly and conspicuously disclose that the publication is being planned or contemplated and that inquiries or orders are being solicited to determine demand for the publication, or words to that effect. [Guide 7]

#### § 256.8 Representations relative home State designations.

No direct-mail promotional materials designed to solicit the sale of specific industry products should describe a publication with a home State designation in the title or in any manner as a publication designed for a particular State (e.g., Maryland Edition; or Montana Real Estate Law) unless the contents of said publication are composed of a substantial amount of subject matter which is primarily designed for use in the State so designated. [Guide 8]

#### § 256.9 Catalogs.

Listings and descriptions of law publications in catalogs should conform with the information required by §§ 256.1, 256.2, 256.3, and 256.5, and prohibited by §§ 256.4, 256.6, and 256.7 of this part, and should clearly display on the front cover of said catalogs, the printing or coverage dates therefor. [Guide 9]

#### \$256.10 Subscription renewal notices.

- (a) A subscription renewal notice for publications should not be sent to any person, firm or library, etc., where the recipient thereof has not previously subscribed to, ordered or owned the publication to which the renewal notice refers or relates.
- (b) A subscription renewal notice should clearly designate the number of the notice (e.g., "First Renewal Notice;" "Second Renewal Notice," etc.). [Guide

### \$256.11 Disclosures on publications.

Law publications, separately published or published in sets or series should clearly disclose:

(a) On title page:

- (1) Full title of the book, including any sub-titles;
- (2) If part of a set or series, the title of same;
- (3) The number of the edition if not the first;
- (4) The title and copyright date of the precursor book or books where publication is a revision or new edition under an old or new title;
- (5) Unambiguous identification author, editor or compiler; or if authored, edited or compiled by the publisher's editorial staff;
- (6) Name, city and state of publisher; (7) Prior titles and the place and date of previous publication where the book or substantially the same book is or was

published separately or as part of one or more sets under identical or different titles; or is or was published in various places, formats or languages under identical or different titles;

(8) By whom substantial parts of the book were authored or edited where the book was authored, edited or compiled

by more than one person;

(9) Sources by titles and copyright dates when the book is substantially based on or is substantially extracted from another source;

(10) By whom substantial parts of a book were authored or edited where the title contains the name of a person who did not author or edit, or only partially authored or edited the book;

(11) If a reprint, original title, author, copyright date, and name, city and

state of original publisher;

(12) Where a name appearing in the title of a book differs from the name of the author or editor of the book, the name of the author or editor should appear on the title page in conspicuous type or print.

(b) On title page or verso: If a reprint, name, city and State of reprint publisher and date of reprint. [Guide

#### § 256.12 Home State designations on publications.

No law publication should be designated as a home State edition or titled with a State name (e.g., Maryland Edition or Montana Real Estate Law) unless the contents of said publication are composed of a substantial amount of subject matter which is primarily designed for use in the State for which the publication is so designated or titled. [Guide 12]

#### § 256.13 Disclosures on supplements.

Supplements issued to law publications which are separately published or are published as part of a set or series should clearly disclose:

(a) On title page of pocket parts and on cover page or cover sheet for replace-

ment or supplemental pages:

(1) Full title of the book; and where part of a set or series, title of the set or series:

- (2) Surname and given name of author, editor or compiler of the titled book or if prepared by the publisher's editorial staff:
- (3) Surname and given name of author, editor or compiler of supplement if different from that of the titled book;
  (4) Coverage or printing dates for the

supplement.

(b) On each replacement page, the date of issuance thereon. [Guide 13]

#### § 256.14 Upkeep service."

Any contract, order form or other agreement for the purchase of law publications containing provisions for subsequent automatic shipment of books or materials for upkeep purposes should, on the face of such agreement, clearly and conspicuously define the nature and extent of such upkeep service and should offer the following alternatives to be checked by the customer:

(a) The alternative of accepting all automatic upkeep as defined by the

seller, or

(b) The alternative of being notified of and having the opportunity to order, divisibly, units of the upkeep service offered by the seller."

Note 1: The purpose of § 256.14 of this part is to furnish the seller and buyer with a clear understanding of what is being ordered. There has been dissension and confusion in the lawbook industry as to what constitutes upkeep service and as to what the customer expects to receive or thinks he ordered under the upkeep provision, and as to which parts or units of the upkeep service the customer considers necessary or unnecessary for his particular needs.

Once a customer invests in a work, his investment serves as a compelling factor in his decision of whether or not to continue future upkeep. Financial practicality and limited choices offered by sellers of particular types of works in a heavily concentrated industry tend to keep the buyer confined to the work in which he has already invested; therefore, the buyer will not or is reluctant to switch to a competitive work (if there is one) when he cannot purchase the type of upkeep he wants or needs.

Customers have varied needs and wants in reference to upkeep. For example, the cus-tomer may wish to enter his subscription or order for automatic upkeep of supplements (i.e., pocket part supplements, pamphiet supplements, replacement pages, releases), replacement volumes and recompiled volumes, but he may want to be notified of and given the opportunity to order any additional, companion or related volumes, series or sets, new editions, new revisions, or any related titles. On the other hand, the customer may not wish to receive any upkeep service what-soever on an automatic basis, but may wish to be notified of and have the opportunity to order, separately, all units of future

upkeep.
Nore 2: Where a customer elects to be notified of and to order individual parts or units of the upkeep service [para. (b) above]. the total cost for each unit so ordered shall not exceed the cost of such unit when ordered automatically [para. (a) above], unless the increase in charges is based upon the actual increased costs to the seller for such sale and/or delivery.

NOTE 3: This section does not apply to those upkeep services for which a fixed an-

nual fee is charged.

Note 4: The Federal Trade Commission Act will be enforced in accordance with section 3009 of the Postal Reorganization Act which designates that "(a) \* \* \* the mailing of unordered merchandise or of communications prohibited by paragraph (c) of this section constitutes an unfair method of competition and an unfair trade practice

"(b) Any merchandise mailed in viola-tion of paragraph (a) of this section, or

<sup>\*</sup> Upkeep service is also sometimes referred to as "Standing Order," "Continuations,"
"Subscription," "Subscription Upkeep" and the like.

This paragraph is not intended to suggest that a complete unit of upkeep for one title be made divisible. For example, pocket supplements need not be sold individually in divided portions for one title instead of as an entire unit for the title, but the seller should honor the buyer's request, e.g., to re-ceive supplements automatically, to be notified of supplements and/or to be notified of, say, replacement volumes.

within the exceptions contained therein, may be treated as a gift by the recipient, who shall have the right to retain, use, discard, or dispose of it in any manner he sees fit without any obligation whatsoever to the sender. All such merchandise shall have attached to it a clear and conspicuous statement informing the recipient that he may treat the merchandise as a gift to him and has the right to retain, use, discard, or dispose of it in any manner he sees fit without any obligation whatsoever to the sender.

"(c) No mailer of any merchandise mailed in violation of paragraph (a) of this section or within the exceptions contained therein, shall mail to any recipient of such merchandise a bill for such merchandise or any dunning communications." [Guide 14]

#### § 256.15 Billing practices.

- (a) Publishers and sellers of law publications should clearly and conspicuously notify all customers:
- (1) To conspicuously mark their account numbers (if any) on all correspondence and payments, including checks, sent by customers to the seller;
- (2) That, upon request, any customer may receive an open-account billing statement, on a monthly basis, showing each purchase itemized (including purchases prior to the current month), in lieu of a balance brought forward figure;
- (3) That, upon request, any customer may receive a statement of accounts (where the customer has not elected to receive monthly open-account billing statements):
- (4) To indicate or identify to the seller or payee to what item or items any payment is to be applied.
- (b) The publisher or seller of law book publications should:
- (1) When receiving communications showing account numbers, have the responsibility of applying all correspondence and payments to the correct ac-

count, and if there is any question, notify the customer before feeding the computer:

- (2) Provide open-account monthly billing statements or statements-of-accounts when requested by the customer;
- (3) Apply payments or credits as designated by the buyer or payor;
- (4) Upon being notified in writing by the customer of an error on the customer's billing statement, or where the customer seeks clarification with respect to the statement;
- Send a written acknowledgment to the customer within 10 days;
- 2. Cease from sending further bills until the inquiry is clarified;
- 3. Send a written correction or clarification of the account within 30 days;
- Send documentary evidence of the customer's indebtedness where the seller avers that the seller's statement is correct.
- (c) The seller of law publications should not directly or indirectly threaten the customer with unfavorable consequences concerning unpaid bills unless the seller has complied with paragraphs (a) and (b) of this section as listed above.
- (d) The seller of law publications, in written communications with the buyer, shall not use fictitious names, but shall use names of live persons who are actively participating in the business.
- (e) Monthly billing statements to purchasers of law publications should show:
  - (1) Date:
  - (2) An invoice number for each item;
- (3) A clear and readable description of each item or unit. If abbreviations are used, the statement should have thereon or attached thereto a clear interpretation of said abbreviations (e.g., a table);

- (4) A price for each item.
- (f) All law publication involces should:
  - (1) Be clear and readable;
  - (2) Be numbered;
  - (3) Show account number, if any;
- (4) Show a clear and readable description of each item. If abbreviations are used, the invoice should have thereon or attached thereto a clear interpretation of said abbreviations (e.g., a table);
  - (5) A price for each item. Guide [15]

#### § 256.16 Misrepresentation (general).

An industry product should not be advertised, published or otherwise represented in any manner which may have the capacity and tendency or effect of misleading or deceiving purchasers or prospective purchasers concerning the grade, quality, material, size, contents use, value, price, origin, preparation, manufacture or date of publication or copyright of any book, or of any supplementation thereto, or the current or up-to-date character thereof, or concerning any service offered in connection therewith, or in any other material respect. [Guide 16]

Note: The Commission recognizes that an industry dependent upon millions of mall transactions each month cannot completely avoid errors. Accordingly, random, sporadic, isolated nonconformance with this part shall not constitute a violation if the seller's procedures, manpower, and facilities are adequate to ensure that the occurrence of such errors is minimized and they are corrected promptly upon their discovery, or if such nonconformance is the result of circumstances beyond the seller's control.

Issued: February 23, 1973.

By direction of the Commission.

SEAL] CHARLES A. TOBIN, Secretary.

[FR Doc.73-3710 Filed 2-27-73;8:45 am]

## **Notices**

This section of the FEDERAL REGISTER contains documents other than rules or proposed rules that are applicable to the public. Notices of hearings and investigations, committee meetings, agency decisions and rulings, delegations of authority, filing of petitions and applications and agency statements of organization and functions are examples of documents appearing in this section.

#### DEPARTMENT OF DEFENSE

Department of the Air Force
U.S. AIR FORCE ACADEMY ADVISORY
COUNCIL

Notice of Meeting

FEBRUARY 20, 1973.

The U.S. Air Force Academy Advisory Council, Plenary Session, will hold closed meetings on March 8 and 9, 1973, from 9 a.m. until 4 p.m., at the U.S. Air Force Academy, Colo.

The agenda will include discussions on volunteer cadet attrition, minority group recruiting, liaison officer progression, and psychological screening of applicants.

For additional information on these meetings contact the Assistant Executive Officer, Secretary to the Advisory Council, U.S. Air Force Academy, extension 4510.

> JOHN W. FAHRNEY, Colonel, USAF, Chief, Legislative Division, Office of the Judge Advocate General.

[FR Doc.73-3718 Filed 2-27-73;8:45 am]

Office of the Secretary of Defense DEPARTMENT OF DEFENSE WAGE

COMMITTEE Notice of Closed Meetings

Pursuant to the provisions of section 10 of Public Law 92-463, effective January 5, 1973, notice is hereby given that meetings of the Department of Defense Wage Committee will be held on:

Tuesday, March 6, 1973. Tuesday, March 13, 1973. Tuesday, March 20, 1973. Tuesday, March 27, 1973.

These meetings will convene at 9:30 a.m. and will be held in Room 1E-801, The Pentagon, Washington, D.C.

The Committee's primary responsibility is to consider and make recommendations to the Assistant Secretary of Defense (Manpower and Reserve Affairs) on all matters involved in the development and authorization of wage schedules for Federal prevailing rate employees paid from appropriated funds pursuant to Public Law 92–392.

At these scheduled meetings, the Committee will consider wage survey specifications, wage survey data, local reports and recommendations, statistical analyses and proposed pay schedules derived therefrom.

Under the provisions of section 10(d) of Public Law 92-463 and 5 U.S.C. 552(b) (2) and (4), the Assistant Secretary of Defense (Manpower and Reserve

Affairs) has determined that these meetings will be closed to the public.

However, members of the public who may wish to do so, are invited to submit material in writing to the Chairman concerning matters felt to be deserving of the Committee's attention. Additional information concerning these meetings may be obtained by contacting the Chairman, Department of Defense Wage Committee, Room 3D-281, The Pentagon, Washington, D.C.

MAURICE W. ROCHE, Director, Correspondence and Directives Division, OASD (Comptroller).

[FR Doc.73-3690 Filed 2-27-73;8:45 am]

#### DEPARTMENT OF THE INTERIOR

Bureau of Land Management

[Wyoming 36117]

#### WYOMING

Opening Lands to Small Tract Application

FEBRUARY 20, 1973.

1. Pursuant to Small Tract Classification Wyoming 36117 dated February 20, 1973, the following described land will be opened to small tract application as set out below, for lease only for business site purposes under the Small Tract Act, as amended; 43 U.S.C. 682a (1970):

SIXTH PRINCIPAL MERIDIAN

T. 20 N., R. 83 W., Sec. 20, SW¼SW¼SW¼NW¼ and NW¼ NW¼NW¼SW¼.

The lands are located in Carbon County approximately 5 miles southeast of Walcott Junction, Wyo.

2. At 10 a.m. on March 5, 1973, the land will be open to application for a business site lease under the Small Tract Act. All valid applications received at or prior to 10 a.m. on March 5, 1973, will be considered as simultaneously filed at that time. All applications filed after that time will be considered in the order of filing.

3. Applicants must file, in duplicate, with the Chief, Lands and Mining Section, Bureau of Land Management, P.O. Box 1828, 2120 Capitol Avenue, Cheyenne, WY 82001, application form 2233-1 filled out in compliance with instructions on the form and accompanied by any showings or documents required by those instructions. Copies of the application form can be secured from the abovenamed official. The application must be accompanied by a filing fee of \$10 and a deposit of \$360 advance rental for 1 year. Failure to transmit these payments with

application will render the application invalid. Advance rentals will be returned to unsuccessful applicants. All filing fees will be retained by the United States.

4. The lease will be issued for a term of 20 years. To maintain rights under this lease, the lessee will be required to place substantial improvements on the land. Minimum requirements will be made a part of the terms and requirements of the lease. Failure to adhere to the terms and requirements will result in nonrenewal of the lease. The lease will be renewable at the discretion of the Bureau of Land Management and the renewal lease will be subject to such terms and conditions as are deemed necessary in the light of the circumstances existing at the time of renewal.

JOHN T. WASSERBURGER, Acting State Director.

[FR Doc.73-3721 Filed 2-27-73;8:45 am]

Geological Survey

[Power Site Cancellation 258]

#### STANISLAUS RIVER BASIN, CALIF. Cancellation of Power Site; Correction

In FR Doc. 73-560 appearing on page 1289 of the issue for Thursday, January 11, 1973, in the first paragraph the date of Power Site Classification 220 should be changed to read May 13, 1929.

Dated: February 16, 1973.

W. A. RADLINSKI, Acting Director.

[FR Doc.73-3723 Filed 2-27-73;8:45 am]

National Park Service

MINUTE MAN NATIONAL HISTORICAL PARK ADVISORY COMMISSION

Notice of Meeting

Notice is hereby given in accordance with the Federal Advisory Committee Act that a meeting of the Minute Man National Historical Park Advisory Commission will be held, commencing at 9 a.m. on Saturday, March 10, 1973, at Park Headquarters on Route 2A, Lincoln, Mass.

The Commission was established by Public Law 86–321 to advise the Secretary of the Interior on the development of Minute Man National Historical Park.

The members of the Commission are as follows:

Mr. David B. Little, chairman, Salem, Mass. Mr. James DeNormandle, Lincoln, Mass. Mr. Donald E. Nickerson, Lexington, Mass. Mr. Francis S. Moulton, Jr., Concord, Mass. Mrs. Katherine S. White, Lincoln, Mass.

The matters to be discussed at this meeting include the new regulations governing operations of advisory commissions, the Bicentennial, North Bridge, and Fiske Hill developments, Route 2, and land acquisition. In addition, the superintendent will give a report on activities and park operations since the last Commission meeting.

Between 9 a.m. and 11:30 a.m. the meeting will be open to the public. The meeting will be closed to the public between 11:30 a.m. and 12:30 p.m., in order to permit Commission discussion of land acquisition matters. The meeting will then be reopened to the public after 12:30 p.m. Facilities and space are available to accommodate approximately 35 members of the public. Any person may submit written statements to the Commission concerning matters to be discussed.

Any person who wishes further information concerning this meeting, or who wishes to submit a written statement, may contact Herbert Olsen, General Superintendent, Boston Group, National Park Service, 617-369-6993. Minutes of the meeting will be available for public inspection 2 weeks after the meeting at the Office of the General Superintendent, Boston Group, National Park Service, Liberty Street, Concord, Mass.

Dated: February 21, 1973.

STANLEY W. HULETT, Associate Director, National Park Service.

[FR Doc.73-3724 Filed 2-27-73;8:45 am]

#### WESTERN REGIONAL ADVISORY COMMITTEE

#### Notice of Meeting

Notice is hereby given in accordance with the Federal Advisory Committee Act that a meeting of the Western Regional Advisory Committee will be held from 8:30 a.m. to 4:30 p.m., March 9, and from 1:30 p.m. to adjournment on March 10, in the Western regional office conference room 14401, 450 Golden Gate Avenue, San Francisco, CA. The morning of March 10 the Committee will tour a portion of the recently authorized Golden Gate National Recreation Area.

The purpose of the Western Regional Advisory Committee is to provide for the free exchange of ideas between the National Park Service and the public, and to facilitate the solicitation of advice or other counsel from members of the public in problems and programs pertinent to the Western region of the National Park Service.

The members of the Advisory Committee are as follows:

Lewis S. Eaton, chairman, Fresno, Calif

Mr. Ben Avery, Phoenix, Ariz. Mr. Frederick B. Eiseman, Jr., Scottsdale,

Mr. Jack H. Walston, Los Angeles, Calif. Mr. James R. Hooper, Crescent City, Calif. Mr. Todd Watkins, Bishop, Calif.

Mr. C. Clifton Young, Reno, Nev.

Mr. Ed Fike, Las Vegas, Nev.

Mr. David W. Ballie, Jr., Lihue, Kaual, Hawaii.

The matters to be discussed at this meeting, including a field trip to portions of the recently authorized Golden Gate National Recreation Area, are:

1. Legislative requirements of Committee

2. Planning and programing for the Western region.

3. Master planning.

4. Back country management.

5. Visitor capacities.

6. Wilderness reports.

The meeting will be open to the public. However, facilities and space for accommodating members of the public are limited and it is expected that not more than 25 persons will be able to attend the sessions. On March 10, facilities will not be available for public participation in the field trip and building passes will be required to enter the Federal building on that date. Passes may be secured from the security guards on duty at the building entrance. Any members of the public may file with the Committee a written statement concerning the matters to be discussed.

Persons wishing further information concerning this meeting, or who wish to submit written statements, may contact John E. Cook, associate director, Western regional office, at 415-556-1486. Minutes of the meeting will be available for public inspection 4 weeks after the meeting at the Office of the Western region, 450 Golden Gate Avenue, San Francisco, CA.

Dated: February 22, 1973.

STANLEY W. HULETT, Associate Director, National Park Service.

[FR Doc.73-3713 Filed 2-27-73;8:45 am]

#### Office of the Secretary JOHN E. FORD, JR.

#### Statement of Changes in Financial Interests

In accordance with the requirements of section 710(b) (6) of the Defense Production Act of 1950, as amended, and Executive Order 10647 of November 28, 1955, the following changes have taken place in my financial interests during the past 6 months:

(1) None.

(2) None. (3) None.

(4) None.

This statement is made as of February 2, 1973.

Dated: February 8, 1973.

JOHN E. FORD, Jr.

[FR Doc.73-3728 Filed 2-27-73;8:45 am]

#### E. E. WALL

#### Statement of Changes in Financial Interests

In accordance with the requirements of section 710(b)(6) of the Defense Pro-

duction Act of 1950, as amended, and Executive Order 10647 of November 28. 1955, the following changes have taken place in my financial interests during the past 6 months:

(1) No change.
(2) Change: Will add approximately 188 shares of Standard Oll Company of California stock as of February 22, 1973. Acquisition will through company stock plan. Estimated total shares owned will be 3,755.

(3) No change.

(4) No change.

This statement is made as of February 22, 1973.

Dated: January 30, 1973.

E. E. WALL

[FR Doc.73-3727 Filed 2-27-73;8:45 am]

#### DEPARTMENT OF AGRICULTURE

#### Forest Service CONDOR ADVISORY COMMITTEE Notice of Meeting

The Condor Advisory Committee will meet on April 11, 1973, at 9 a.m. in Cowell Hall at the California Academy of Sciences in Golden Gate Park, San Francisco, Calif.

The meeting will be open to the public. Persons who wish to attend should notify Mr. Robert E. Latimore, U.S. Forest Service, 630 Sansome Street, San Francisco, CA 94111 (telephone number 415-556-4813). Written statements may be filed with the committee before or after the meeting.

Time for public participation has been scheduled after the regular meeting.

> DOUGLAS R. LEISZ, Regional Forester.

FEBRUARY 20, 1973.

IFR Doc.73-3720 Filed 2-27-73;8:45 am

#### DESCANSO DISTRICT GRAZING ADVISORY BOARD

#### Notice of Meeting

The Descanso District Grazing Advisory Board will meet at 8 p.m., March 6, 1973, at Descanso Ranger District Office, 2707 Alpine Boulevard, Alpine, CA 92001.

The purpose of this meeting is to provide National Forest grazing permittees means for expression of recommendations concerning management and administration of Cleveland National Forest grazing resource; better understanding of policy, regulations, and requirements; to develop local interest and responsibility in better range management.

To elect members to the Board of Directors and other offices of the organization as set forth in the bylaws.

The contact address is: William Tul-loch, Star Route, Pine Valley, Calif. 92062, phone 714-437-8344.

Written statements may be filed with the committee before or after the meeting.

The committee has established the following rules for public participation. Public members may participate only when they are recognized by the officer in charge of the meeting.

> KENTON P. CLARK, Forest Supervisor.

FEBRUARY 20, 1973.

[FR Doc.73-3685 Filed 2-27-73;8:45 am]

#### Packers and Stockyards Administration PERKINS AUCTION ET AL. Proposed Posting of Stockyards

Correction

In FR Doc. 73–1611 appearing on page 2775 in the issue for Tuesday, January 30, 1973, in the list of stockyards the fifth identification number, now reading "TX-203", should read "TX-302".

# Rural Electrification Administration ASSOCIATED ELECTRIC COOPERATIVE, INC., SPRINGFIELD, MO.

#### Notice of Availability of Final Environmental Statement

Notice is hereby given that the Rural Electrification Administration has prepared a Final Environmental Statement in accordance with section 102(2)(C) of the National Environmental Policy Act of 1969, in connection with loan applications from 43 distribution cooperatives supplied by Associated Electric Cooperative, Inc., of Springfield, Mo., through six member G&T systems. These funds will finance construction of a 345-kv, transmission line from New Madrid, Mo., to Dixon, Mo. Financing arrangements involve Federated Electric Cooperative, Inc., an affiliate of Associated.

Additional information may be secured on request, submitted to the Assistant Administrator-Electric, Rural Electrification Administration, U.S. Department of Agriculture, Washington D.C. 20250. The final environmental statement may be examined during regular business hours at the offices of REA in the South Agriculture Building, 12th Street and Independence Avenue SW., Washington, D.C., Room 4310 or at the borrower ad-

dress indicated above.

Final REA action with respect to this matter (including any release of funds) may be taken after thirty (30) days, but only after REA has reached satisfactory conclusions with respect to its environmental effects and after procedural requirements set forth in the National Environmental Policy Act of 1969, have been met.

Dated at Washington, D.C., this 22d day of February 1973.

Administrator, Rural Electrification Administration.

[FR Doc.73-3705 Filed 2-27-73;8:45 am]

# Office of the Secretary CERTAIN INDIAN TRIBES LOCATED IN NEW MEXICO

#### Feed Grain Donations

Pursuant to the authority set forth in section 407 of the Agricultural Act of 1949, as amended (7 U.S.C. 1427), and Executive Order 11336, I have determined that:

1. The chronic economic distress of the needy members of the Acoma, Picuris, Pojoaque, San Ildefonso, Santa Clara, and Taos Pueblos Indian Tribes in New Mexico has been materially increased and become acute because of the severe summer drought of the past two growing seasons which has severely impaired the production of forage for livestock in the State. These lands are reservation or other lands designated for Indian use and are utilized by members of the Indian Tribes for grazing.

2. The use of feed grains or products thereof made available by the Commodity Credit Corporation for livestock feed for such needy members of the tribes will not displace or interefere with normal marketing of agricultural commodities.

Based on the above determinations, I hereby declare the reservation and grazing lands of these tribes to be acute distress areas and authorize the donation of feed grains owned by the Commodity Credit Corporation to livestockmen who are determined by the Bureau of Indian Affairs, Department of the Interior, to be needy members of the tribes utilizing such lands. These donations by the Commodity Credit Corporation may commence upon signature of this notice and shall be made available through the duration of the existing emergency or to such other time as may be stated in a notice issued by the Department of Agriculture.

Signed at Washington, D.C. on February 23, 1973.

EARL L. BUTZ, Secretary.

[PR Doc.73-3704 Filed 2-27-73;8:45 am]

#### DEPARTMENT OF COMMERCE

National Oceanic and Atmospheric Administration

[Docket No. A-597]

#### JOHN WILLIAM AKER Notice of Loan Application

FEBRUARY 20, 1973.

John William Aker, Post Office Box 274, Yakutat, AK 99689, has applied for a loan from the Fisheries Loan Fund to aid in financing the purchase of a used wood vessel, about 35 feet in length, to engage in the fishery for salmon, hall-but, crab, and shrimp.

Notice is hereby given, pursuant to the provisions of 16 U.S.C. 742c, Fisheries

Loan Fund Procedures (50 CFR Part 250, as revised), and Reorganization Plan No. 4 of 1970, that the above entitled application is being considered by the National Marine Fisheries Service, National Oceanic and Atmospheric Administration, Department of Commerce, Washington, D.C. 20235. Any person desiring to submit evidence that the contemplated operation of such vessel will cause economic hardship or injury to efficient vessel operators already operating in that fishery must submit such evidence in writing to the Director, National Marine Fisheries Service, on or before March 30, 1973. If such evidence is received it will be evaluated along with such other evidence as may be available before making a determination that the contemplated operation of the vessel will or will not cause such economic hardship or injury.

> PHILIP M. ROEDEL, Director.

[FR Doc.73-3681 Filed 2-27-73;8:45 am]

## GROUNDFISH FISHERIES Closure of Season

Notice is hereby given pursuant to \$ 240.8(a) (4), Title 50, Code of Federal Regulations, as follows:

On February 23, 1973, the Director, National Marine Fisheries Service, determined that U.S. vessels operating in regulatory area-Subarea 5, east of 69°00′ W. longitude, defined in § 240.1(b) (5) and § 240.6(b) (2), will have reached the quarterly catch limit for yellowtall flounder of 2,950 metric tons for the period January 1-March 31, 1973, as described in § 240.6(b) (2), published in the Federal Register (38 FR 2703) on or about March 3, 1973.

I hereby announce that the season for taking yellowtail flounder without restriction as to quantity by persons and vessels subject to the jurisdiction of the United States, will terminate at 0001 hours local time in the area affected March 3, 1973. The restriction will remain in effect until 0001 hours local time April 1, 1973.

Issued at Washington, D.C., and dated February 26, 1973.

ROBERT W. SCHONING, Acting Director, National Marine Fisheries Service.

[FR Doc.73-3911 Filed 2-27-73;8:45 a.m.]

#### National Technical Information Service GOVERNMENT-OWNED INVENTIONS Notice of Availability for Licensing

The inventions listed below are owned by the U.S. Government and are available for licensing in accordance with the GSA Patent Licensing Regulations.

Copies of patent applications, either paper copy (PC) or microfiche (MF) can be purchased from the National Technical Information Service (NTIS), Springfield, Va. 22151, at the prices cited. Requests for copies of patent applications must include the PAT-APPL number and the title. Inquiries and requests for licensing information should be directed to the address cited on the first page of each copy of the patent application.

Paper copies of patents cannot be purchased from NTIS but are available from the Commissioner of Patents, Washington, D.C. 20231, at \$0.50 each. Inquiries and requests for licensing information should be directed to the "Assignee" as indicated on the copy of the patent.

DOUGLAS J. CAMPION, Patent Program Coordinator.

#### U.S. DEPARTMENT OF COMMERCE

Patent application 289,040. Preparation of Punctional Fish Protein Concentrates and Isolates. Filed September 14, 1972. PC 83/MF 80.95.

Patent application 309,868. Sulfur Dioxide Pollution Monitor. Filed November 27, 1972. PC \$3/MF \$0.95.

Patent application 312,529. A System for Determining Parameters of a Particle by Radiant Energy Scattering Techniques. Filed December 6, 1972. PC \$3/MF \$0.95

Patent application 221,249. Method of Producing an Intense, High-Purity K X-ray Beam. Filed January 27, 1972. PC \$3/MF 80.95.

#### U.S. DEPARTMENT OF THE INTERIOR

Patent 3,378,336. Sulfate Removal from Brines. Filed June 17, 1966, patented April 16, 1968. Not available NTIS.

Patent 3,577,331. Apparatus and Process for Effecting Changes in Solution Concentrations. Piled June 8, 1967, patented May 4, 1971. Not available NTIS.

Patent 3,547,579. Removal of Sulfates from Brines. Filed December 19, 1967, patented December 15, 1970. Not available NTIS.

Patent 3,632,309. Formation and Separation of Barlum Hydrosulfide and Barlum Hyin Chemical Recovery droxide for Use Processes. Filed March 27, 1970, patented January 4, 1972. Not available NTIS.

Patent 3,676,335. Process for Effecting Changes in Solution Concentrations. Filed December 9, 1970, patented July 11, 1972.

Not available NTIS.

Patent 3,691,818. Method for Determination Impurities in Helium Gas. Filed March 27, 1970, patented September 19, 1972. Not available NTIS.

Patent 3,683,589. Helium Purifier, Filed September 8, 1970, patented August 15,

1972, Not available NTIS.

3,676,203. Semipermeable

branes. Filed August 7, 1970, patented July 11, 1972. Not available NTIS. atent 3,676,107. Refining Iron-Bearing Wastes. Filed January 4, 1971, patented Patent July 11, 1972. Not available NTIS.

Patent application 287,592. Reverse Osmosis Membrane. Filed September 19, 1972. PC

\$3/MF 80.95.

Patent application 285,995. Method of Generating Ice Nuclei Smoke Particles for Weather Modification and Apparatus Therefor. Filed September 5, 1972. PC 83/MF \$0.95.

Patent application 285,263. Recovery of Nickel and Cobalt. Filed August 31, 1972.

PC \$3/MF \$0.95.

Patent application 281,667. System for Producing and Maintaining Purified, Sterile Water. Filed August 29, 1972. PC \$3/MF 80.95.

273,666. application Fiber-Optic Probe for Measuring Light Intensity. Filed

July 20, 1972. PC \$3/MF \$0.95.
Patent application 292,231. Bonding Composition. Filed October 3, 1972. PC \$3/ MF \$0.95.

Patent application 292,232. Recovery of Metal Values from Chrome Etching Solutions. Filed October 3, 1972. PC \$3/ MF 80.95.

Patent application 279,903. Flotation of Pyrite from Coal. Filed August 11, 1972. PC \$3/MF \$0.95.

Patent application 277,016. Production of Oxide. Filed August 1, 1972. PC 83/MF 80.95.

Patent application 286,627. Mine Wall Coating. Filed September 6, 1972. PC \$3/MF \$0.95.

Patent application 280,923. Solvent Extraction Procedure for Separating Metal Values. Filed August 15, 1972. PC \$3/MF \$0.95.

Patent application 275,382. Production of Magnetic Fluids by Peptization Tech-niques. Filed July 26, 1972. PC \$3.25/MF \$0.95

Patent application 219,742. Photomechanical Method and Apparatus. Filed January 21, 1972. PC \$3.75/MF \$0.95.

Patent application 273,667. Production of Low-Sulfur Fuel from Sulfur-Bearing Coals and Oils. Filed July 20, 1972. PC \$3/MF \$0.95.

Patent application 281,353. Electrodeposition of Metallic Boride Coatings. Filed

August 17, 1972. PC \$3/MP \$0.95. Patent application 271,340. Recovery of Copper and Steel from Scrap. Filed July 13, 1972. PC 83/MF \$0.95.

#### NATIONAL AERONAUTICS AND SPACE ADMINISTRATION

Patent application 290,915. Low Loss Dichroic Plate, Filed September 21, 1972, PC \$3/MF 80.95.

Patent application 310,034. Digital Communication System, Filed November 28, 1972. PC \$3.50/MF \$0.95.

Patent application 290,030. Digital Second Order Phase Locked Loop, Filed September 18, 1972, PC 83/MF 80.95.

Patent application 290,022. Dual Frequency Microwave Reflex Feed. Filed September 18, 1972. PC \$3/MF \$0.95.

Patent application 292,681. Controlled Oscillator System. Filed September 27, 1972. PC

Patent application 301,419. Heat Exchanger System and Method. Filed October 27, 1972. PC 83/MF \$0.95.

Patent application 307,728. Steady State Thermal Radiometer. Filed November 17, 1972, PC \$3/MF \$0.95.

Patent application 810,576. Air Removal Device. Filed March 26, 1972. PC \$3/MF \$0.95. Patent application 307,729. Apparatus for Inserting and Removing Specimens from High Temperature Vacuum Furnaces, Filed November 17, 1972. PC \$3/MF \$0.95. Patent application 292,477. Program for Com-

puter Aided Reliability Estimation, Piled September 26, 1972, PC \$4.50/MF \$0.95.

Patent application 308,363. Device to Prevent Clogging in a Hopper. Filed November 21, 1972. PC \$3/MF \$0.95.

#### TENNESSEE VALLEY AUTHORITY

Patent 3,703,364. Production of Oil-Prilled Fertilizer Materials. Filed April 8, 1971, patented November 21, 1972. Not available

[FR Doc.73-3708 Filed 2-27-73;8:45 am]

#### DEPARTMENT OF HEALTH, EDUCA-TION, AND WELFARE

Food and Drug Administration

BIOLOGICAL PRODUCTS; BACTERIAL VAC-CINES AND TOXOIDS WITH STANDARDS OF POTENCY, SINGLE OR IN COMBI-NATION

#### Safety, Effectiveness and Labeling Review; Request for Data Information

The Food and Drug Administration is undertaking a review of all biological products to determine that they are safe, effective, and not misbranded under prescribed, recommended or suggested conditions of use. This review will utilize advisory panels composed of independent experts who will provide their cenclusions and recommendations to the Commissioner of Food and Drugs.

A final order outlining procedures and explaining the purpose of this review was published in the February 13, 1973, issue of the Federal Register (38 FR 4319). To facilitate this review and a determination as to whether a biological product is safe and effective and not misbranded, and to provide all interested persons an opportunity to present for the consideration of the reviewing panel the best data and information available to support the stated claims for biological products, submission of data, published and unpublished, and other information pertinent to these products listed is hereby solicited. The format of submis-sions shall be in accordance with § 273.245(b) (3) (21 CFR 273.245). However, in lieu of the information requested in: Section IV, Animal Safety Data; Section V, Human Safety Data; Section VI. Efficacy Data: and Section VII, Summary Data, submissions may be abbreviated as follows:

Previously documented information such as (a) reports in medical and scientific journals, (b) statistical studies concerning disease incidence, and (c) mortality and morbidity studies may be cited as references and need not be submitted in full. For products for which the specific manufacturing and testing methods vary from those cited in the submitted material, and for which specific additional studies have elicited further information regarding the safety and effectiveness of the specific product, information indicating the equivalency the manufacturing and testing methods to those cited and all other pertinent information must be included with the submission.

Accordingly, notice is hereby given that all data and information regarding the safety and effectiveness of bacterial vaccines and toxoids with standards of potency, single or in combination, which is the second category of licensed products to be reviewed, are requested to be submitted. Included within this category are the following vaccine and toxold products, either singly or in combina-

Anthrax Vaccine, adsorbed. BCG Vaccine. Cholera Vaccine.

Diphtheria Toxold, fluid and adsorbed. Tetanus Toxold, fluid and adsorbed. Pertusis Vaccine, fluid and adsorbed. Plague Vaccine. Typhoid Vaccine.

To be considered, 12 copies of the data and information must be submitted in the prescribed format on or before April 30, 1973, to:

Safety and Efficacy Review (BI-5), Bureau of Biologics, Food and Drug Administration, 5600 Fishers Lane, Rockville, MD 20852.

Data and information pertinent to this category of biological products is requested from all interested persons.

Dated: February 21, 1973.

WILLIAM F. RANDOLPH,
Acting Associate Commissioner
for Compliance,

[FR Doc.73-3687 Filed 2-27-73;8:45 am]

BIOLOGICAL PRODUCTS; VIRAL VAC-CINES, SINGLE OR IN COMBINATION, AND RICKETTSIAL VACCINES

Safety, Effectiveness and Labeling Review; Request for Data and Information

The Food and Drug Administration is undertaking a review of all biological products to determine that they are safe, effective, and not misbranded under prescribed, recommended or suggested conditions of use. This review will utilize advisory panels composed of independent experts who will provide their conclusions and recommendations to the Commissioner of Food and Drugs.

A final order outlining procedures and explaining the purpose of this review was published in the February 13, 1973, issue of the Feberal Register (38 FR 4319). To facilitate this review and a determination as to whether a biological product is safe and effective and not misbranded, and to provide all interested persons an opportunity to present for the consideration of the reviewing panel the best data and information available to support the stated claims for biological products, submission of data, published and unpublished, and other information pertinent to the products listed below is hereby solicited. The format of submissions shall be in accordance with [273.245(b)(3) 21 CFR 273.245), However, in lieu of the information re-quested in: Section IV, Animal Safety Data; Section V, Human Safety Data; Section VI, Efficacy Data; and Section VII, Summary Data, submissions may be abbreviated as follows:

Previously documented information such as (a) reports in medical and scientific journals, (b) statistical studies concerning disease incidence, and (c) mortality and morbidity studies may be cited as references and need not be submitted in full. For products for which the specific manufacturing and testing methods vary from those cited in the submitted material, and for which specific material is not set to the submitted material, and for which specific materials.

cific additional studies have elicited further information regarding the safety and effectiveness of the specific product, information indicating the equivalency of the manufacturing and testing methods to those cited and all other pertinent information must be included with the submission.

Accordingly, notice is hereby given that all data and information regarding the safety and effectiveness of viral vaccines, single or in combination, and rickettsial vaccines, which is the third category of licensed products to be reviewed, are requested to be submitted. Included within this category are the following vaccines, either singly or in combination;

Adenovirus Vaccine. Influenza Virus Vaccine. Measles Virus Vaccine, live, attenuated. Measles, Mumps and Rubella Virus Vaccine, Measles and Rubella Virus Vaccine, live, Measles-Smallpox Vaccine, live. Mumps Vaccine. Mumps Virus Vaccine, live. Poliomyelitis Vaccine fluid or adsorbed. Diphtheria and Tetanus Toxolds and Pertussis and Poliomyelitis Vaccines in any combination. Poliovirus Vaccine, live, oral, trivalent. Poliovirus Vaccine, live, oral, Type 1. Poliovirus Vaccine, live, oral, Type 2. Poliovirus Vaccine, live, oral, Type 3. Rabies Vaccine. Rocky Mountain Spotted Fever Vaccine. Rubella and Mumps Virus Vaccine, live. Rubella Virus Vaccine, live. Smallpox Vaccine. Typhus Vaccine. Yellow Fever Vaccine.

To be considered, 12 copies of the data and information must be submitted in the prescribed format on or before April 30, 1973.

Safety and Efficacy Review (BI-5), Bureau of Biologics, Food and Drug Administration, 5600 Pishers Lane, Rockville, MD 20852.

Data and information pertinent to this category of biological products is requested from all interested persons,

Dated: February 21, 1973.

WILLIAM F. RANDOLPH, Acting Associate Commissioner for Compliance,

[FR Doc.73-3688 Filed 2-27-73;8:45 am]

Health Services and Mental Health Administration

NATIONAL ADVISORY BODIES

Notice of Meetings

The Acting Administrator, Health Services and Mental Health Administration, announces the meeting dates and other required information for the following National Advisory bodies scheduled to assemble the month of March 1973:

Committee name	Date, time, place	Type of meeting and/or contact person
National Advisory Council on Health Man- power short- age areas.	Mar. 2 and 3, 9 a.m. Wood- mont Room, Holiday Inn of Bethesda, 8120 Wiscon- sin Ave., Bethesda, Md.	Open—Contact Jane Hoffman, Room 6-05, Parklawn Bldg., 5000 Fishers Lane, Rockville, Md. Code 301—443- 4437.

Purpose.—The Council is charged with establishing guidelines and regulations to improve the delivery of health care services; assigning public health service personnel to areas where medical manpower and facilities are inadequate to meet the health needs of persons living in such areas; and on a nationwide basis recommending the criteria and personnel on which selection of areas are based.

Agenda.—Agenda items will cover the Secretary's override procedure, regulations and plans for implementation of new legislation (92–585), status reports on recruitment and application review.

Committee name	Date, time, place	Type of meeting and/or contact person
Regional Health Ad- visory Com- mittee, Region IV,	Mar. 8 and 9, 1 p.m., Atlanta Cabana Hotel, 7th and Peach- tree Sts., NE., At- lanta, Ga.	Open—Contact James J. Cox, Room 423, 50 7th St., Atlanta, Ga. Code 404—526— 5008.

Purpose.—The Committee convenes to offer consultation, opinions, and guidance on policy and programs in health, including prevention and consumer services, development, delivery, and mental health. The Committee represents consumer and provider interests and advises on State and community needs and priorities in relationship to Federal health programs, recommending courses of action, and noting sensitive situations, and local conditions that might bear on performance in health delivery organization.

Agenda.—Agenda items will cover organization and delivery of public health programs, priorities and current emphasis in areas of health, and Federal directions in relationship to State and community funding for health projects.

Committee name	Date, time, place	Type of meeting and/or contact person
Federal Hos- pital Council.	Mar. 13, 9 a.m., Conference Room G, Parkhawn Bldg., 5600 Fishers Lane, Rockville, Md.	Closed - 9-10 a.m. Open - remainder of meeting. Contact Russell Z. Seidel, Room 15-35, Parkiawn Bldg., 8600 Fishers Lane, Rockville, Md. Code 301-443- 2940.

Purpose.—The Council is charged with advising on policies and regulations under title VI of the Public Health Service Act and to provide final review of grant applications for Federal assistance in the program area administered by the National Center for Health Services Research and Development.

Agenda.—The Council will review grant applications which contain trade secrets, commercial or financial information obtained from a person and privileged or confidential and will be closed to the public for that portion of the meeting in accordance with the determination made by the Acting Administrator, Health Services and Mental Health Administration pursuant to the provisions of Public Law 92–463, section 10(d). The meeting will be open to the public for that portion when the Director, Health Care Facilities Service submits his report.

Committee name	Date, time, place	Type of meeting and/or contact person
Joint Meeting of the National Advisory Health Services Council and Federal Hospi- tal Council.	Mar. 14, 9 a.m., Conference Room G-H, Parklawn Bidg., 5600 Fishers Lano, Rockville, Md.	Open—Contact Russell Z. Seidel, Room 15-35, Parklawn Bidg., 5600 Fishers Lane, Rockwille, Md. Code 391—443— 2940

Purpose.—The Councils are charged with advising on policies and regulations under title III and title VI of the Public Health Service Act.

Agenda.—The Councils will be receiving reports from the Director and staff members of the National Center for Health Services Research and Development relative to current programs and plans for fiscal year 1974 and will be open to the public.

Committee name	Date, time, place	Type of meeting and/or contact person
National Advisory Health Services Connell.	Mar. 15, 9 a.m., Conference Room G, Parklawn Bidg., 5600 Fishers Lane, Rockville, Md.	Closed—Contact Russell Z. Seidel, Room 16-35, Parklawn Bidg., 5000 Fishers Lane Rockville, Md. Code 301—443- 2940.

Purpose.—The Council is charged with advising on policies, needs and requirements for research and development designed to increase effectiveness and efficiency of medical care and health services. Council is also charged with the final review of grant applications for Federal assistance in the program areas administered by the National Center for Health Services Research and Development.

Agenda.—The Council will review grant applications which contain trade secrets, commercial or financial information obtained from a person and privileged or confidential and will be closed to the public in accordance with the determination made by the Acting Administrator, Health Services and Mental Health Administration pursuant to the provisions of Public Law 92–463, section 10(d).

Committee	Date, time, place	Type of meeting and/or contact person
Coal Mine Health Re- search Advisory Council.	Mar. 16, 9 a.m., Conference Room A, Parkiawn Bidg., 5000 Fishers Lane, Rockville, Md.	Partially open to the public; closed for grant review. Contact Dr. Ray mond T. Moore, Room 10A-13, Parkfawn Bidg., 5600 Fishers Lam Rockville, Md. Code 301—443-2100.

Purpose.—To consult with, and make recommendations to, the Secretary of Health, Education, and Welfare on matters involving or relating to coal mine health research, including grants and contracts for such research.

Agenda.-Agenda items will cover prevalence study of incidence of coal workers' pneumoconiosis in surface coal miners; second round medical examinations of coal miners; progress reports on computer and X-ray analysis; reports of Bureau of Mines Diesel Symposium, and research program at the Appalachian Laboratory for Occupational Respiratory Diseases, and this portion of the meeting will be open to the public. The remainder of the meeting will be closed for the review of research grants in accordance with the determination by the Acting Administrator, Health Services and Mental Health Administration pursuant to the provisions of Public Law 92-463, section 10(d).

Committee name	Date, time, place	Type of meeting and/or contact person
National Advisory Council on Alcohol Abuse and Alcoholism.	Mar. 25 and 27, 9-30 a.m., Conference Room G, Parklawn Bldg. 5600 Pisters Laue, Rockville, MD,	Open Mar. 26. Closed Mar. 27. Contact Delores del Metoyer Finister, Room 160-02. Parklawn Bldg., 5000 Fishers, Lane, Rockville, MD. Code 301— 443-2550.

Purpose.—The Council advises the Secretary, Department of Health, Education, and Welfare regarding policy direction and program issues of national significance in the area of alcohol abuse and alcoholism. It reviews all grant applications submitted and evaluates these in terms of scientific merit and coherence with Department policies.

Agenda .- March 26 will be devoted to a discussion of policy issues, including a discussion of the '73 and '74 budgets and their implementation by the Director; a report on the National Center for Alcohol Education; a report on decentralization; and discussions with the Director, National Institute of Mental Health and the Administrator, Health Services and Mental Health Administration. On March 27, the Council will conduct a final review of grant applications for Federal assistance and this session will not be open to the public, in accordance with the determination by the Acting Administrator, Health Services and Mental Health Administration, pursuant to

the provisions of Public Law 92-463, Section 10(d).

Agenda items are subject to change as priorities dictate.

A roster of members and relevant information regarding open sessions may be obtained from the contact persons listed above.

Dated: February 23, 1973.

Andrew J. Cardinal,
Acting Associate Administrator
for Management, Health
Services and Mental Health
Administration.

[FR Doc.73-3835 Filed 2-27-73;8:45 am]

# National Institutes of Health CANCER TREATMENT ADVISORY COMMITTEE

#### Notice of Meeting

Pursuant to Public Law 92-463, notice is hereby given of the meeting of the Cancer Treatment Advisory Committee, March 1-2, 1973, 9 a.m.-5 p.m., National Institutes of Health, Building 31, Conference Room 10. This meeting is to discuss the disease orientation and combined modality approach to improving the results of cancer treatment and will be open to the public. Attendance by the public will be limited to space available.

Mr. Frank Karel, Associate Director for Public Affairs, NCI, Building 31, Room 10A31, National Institutes of Health, Bethesda, Md. 20014 (301-496-1911), will furnish summaries of the open meeting and roster of committee

members.

Dr. C. Gordon Zubrod, Executive Secretary, Building 31, Room 3A52, National Institutes of Health, Bethesda, Md. 20014 (301—496-4291), will provide substantive program information.

JOHN F. SHERMAN, Acting Director, National Institutes of Health.

FEBRUARY 21, 1973.

[FR Doc.73-3832 Filed 2-27-73;8:45 am]

## GENERAL RESEARCH SUPPORT PROGRAM ADVISORY COMMITTEE

#### Notice of Meeting

Pursuant to Public Law 92-463, notice is hereby given of the meeting of the General Research Support Program Advisory Committee, March 1-2, 1973, at 8:30 a.m., National Institutes of Health, Building 31, Conference Room 9. This meeting will be open to the public from 8:30 a.m. to 9 a.m. on March 1, 1973, and from 10:30 a.m. to 4:30 p.m. on March 2, 1973, for general remarks and introduction of ad hoc consultants by the Chairman of the General Research Support Program Advisory Committee, followed by brief remarks from the Division Director. The meeting will be closed to the public from 9 a.m. to 5 p.m. on March 1, 1973, and from 8:30 a.m. to 10:30 a.m. on March 2, 1973, in accordance with the provisions set forth in section 10(d) of Public Law 92-463. Attendance by the public will be limited to space available.

The Information Officer who will furnish summaries of the meeting and roster of Committee members is Mr. James Augustine, Division of Research Re-sources, Building 31, Room 4B03, Bethesda, Md. 20014, 496-5545.

The Executive Secretary from whom substantive program information may be obtained is Dr. George M. Willis, Building 31, Room 4B04, Bethesda, Md. 20014, 496-6743.

JOHN F. SHERMAN, Deputy Director. National Institutes of Health.

FEBRUARY 20, 1973.

[FR Doc.73-3814 Filed 2-27-73;8:45 am]

#### DEPARTMENT OF TRANSPORTATION

Coast Guard [CGD 73-37PH]

### BALTIMORE & OHIO RAILROAD CO. Notice of Public Hearing

Notice is hereby given that a public hearing regarding the Baltimore & Ohio Railroad Co. bridge across the Ohio River at mile 184.3 will be held on April 3, 1973, at 9:30 a.m. at the National Guard Armory, 1500 Blizzard Drive, Parkersburg. V/V. This hearing is being held under the authority of section 3 of the act of June 21, 1940 (Truman-Hobbs Act) 54 Stat. 498, 33 U.S.C. 513; section 4(f), 80 Stat. 934, as amended, 49 U.S.C. 1653(f); section 6(g)(3), 80 Stat. 937, 49 U.S.C. 1655(g)(3); 33 CFR 116.20 and 49 CFR 1.46(c) (6).

The existing bridge, which is a multispan fixed bridge, provides a minimum horizontal clearance of 326.5 feet and a vertical clearance of 70.7 feet (above normal pool stage) in the navigation channel. A number of complaints have been received alleging that the bridge is unreasonably obstructive to navigation. The purpose of the hearing is to determine whether alteration is needed and if so what alteration is required, having due regard for the necessity of free and unobstructed navigation upon the river. The needs of rail traffic will also be considered.

Public comment, views, and data are required for ascertaining whether the bridge unreasonably obstructs navigation, whether vessels have unreasonable difficulty in passing through the bridge, the changes necessary to render navigation through or under the bridge reasonably free, easy, and unobstructed, the character and amount of commerce affected, whether the commerce affected is sufficient to justify alteration of the bridge, and the impact of the alteration, if made, upon the quality of the human environment.

Any person who wishes to appear and be heard at this Public Hearing may do so and such person is requested to notify the Commander, Second Coast Guard District, any time prior to the hearing indicating the amount of time required. Depending upon the number of scheduled statements, it may be necessary to limit the amount of time allocated to each person. Limitations of time allocated, if required, will be announced at the beginning of the hearing. Written statements and exhibits may be submitted in place of or in addition to oral statements and will be made a part of the record of the hearing. Such written statements and exhibits may be delivered at the hearing on April 3, 1973, or mailed in advance to Commander, Second Coast Guard District, Federal Building, 1520 Market Street, St. Louis, MO 63103.

Dated: February 21, 1973.

J. D. McCANN, Captain, U.S. Coast Guard Acting Chief, Office of Ma-rine Environment and Systems.

[FR Doc.73-3716 Filed 2-27-73;8:45 am]

**National Highway Traffic Safety** Administration

#### YOUTHS HIGHWAY SAFETY ADVISORY COMMITTEE

#### Notice of Public Meeting

On March 3, 1973, the Membership Subcommittee of the Youths Highway Safety Advisory Committee will hold an open meeting at the Continental Hotel, Kansas City, Mo. The Subcommittee is composed of persons appointed by the Secretary of Transportation to advise and consult with the National Highway Traffic Safety Administrator concerning programs and activities to attract and sustain the participation of young people in the national effort to combat highway deaths and injuries.

The meeting will be in session from 9 a.m. to 4 p.m. on Saturday, March 3, 1973.

The agenda is as follows:

Establishing a manual for youths to be sent to Governors' Representatives to assist them in planning a statewide youth highway safety committee.

Establishing a relationship between the Youths Highway Safety Advisory Committee and the Youth Order.

This notice is given pursuant to section 10(a)(2) of Public Law 92-463, January 5, 1973 (Federal Advisory Committee Act).

Issued on February 26, 1973.

DANA L. SCOTT, Associate Administrator for Administration.

[FR Doc.73-3890 Filed 2-27-73;8:45 am]

#### ATOMIC ENERGY COMMISSION

[Docket No. 50-247]

#### CONSOLIDATED EDISON CO. OF NEW YORK, INC.

#### Order Extending Completion Date

Consolidated Edison Co. of New York, Inc., is the holder of Provisional Construction Permit CPPR-21 issued by the Commission on October 14, 1966, for the in the headings as set forth above.

construction of the Indian Point Station Unit No. 2, a 2,758-megawatt (thermal) pressurized water nuclear reactor, presently under construction at the company's site on the Hudson River in the village of Buchanan, Westchester County, N.Y.

On January 30, 1973, the company requested an extension of completion date because of delays in the construction and associated testing of the facility due to the determination to refabricate the core. The final shipment of refabricated fuel is expected onsite shortly. The Di-rector of Regulation having determined that this action involves no significant hazards consideration, and good cause having been shown:

It is hereby ordered, That the latest completion date for CPPR-21 is extended from March 1, 1973, to June 1, 1973.

Date of issuance: February 20, 1973. For the Atomic Energy Commission.

> A. Giambusso,
> Deputy Director for Reactor
> Projects, Directorate of Licensing.

[FR Doc.73-3680 Filed 2-27-73;8:45 am]

#### NORTHERN STATES POWER CO.

#### Establishment of Atomic Safety and Licensing Board

Pursuant to delegation by the Commission dated December 29, 1972, published in the FEDERAL REGISTER (37 28710) and §§ 2.105, 2.700, 2.702, 2.714, 2.714a, 2.717, and 2.721 of the Commission's regulations, all as amended, the Chairman of the Atomic Safety and Licensing Board Panel establishes an Atomic Safety and Licensing Board to rule on petitions and/or requests for leave to intervene in the following proceeding:

Northern States Power Co. (Prairie Island Nuclear Generating Plant Units 1 and 2), Dockets Nos. 50-282 and 50-306.

The members of the Board are:

Elizabeth S. Bowers, Esq., Chairman, John B. Farmakides, Esq., Member, Dr. Marvin M. Mann. Member.

Dated at Washington, D.C., this 15th day of February 1973.

For the Atomic Safety and Licensing Board Panel.

JAMES R. YORE. Executive Secretary.

[FR Doc.73-3840 Filed 2-27-73;8:45 am]

#### CIVIL AERONAUTICS BOARD

[Dockets Nos. 24963, 24964; Order 73-2-39]

#### ALLEGHENY AIRLINES, INC.

Order Denying Motion for an Order To Show Cause and Setting Application for Hearing

Correction

In FR Doc. 73-2945 appearing on page 4433 in the issue for February 14, 1973. the order number, 73-2-39, was inadvertently omitted. It should be included

[Docket No. 24701; Order 73-2-30]

## CONTINENTAL AIR LINES, INC. Order To Show Cause

Correction

In FR Doc. 73-2946 appearing at page 4433 in the issue for Wednesday, February 14, 1973, the order number, 73was inadvertently omitted. It should be included in the headings as set forth above.

[Docket No. 24488; Order 73-2-31]

#### INTERNATIONAL AIR TRANSPORT ASSOCIATION

Order

Correction

In FR Doc. 73-2950 appearing at page 4435 in the issue for Wednesday, February 14, 1973, the order number was incorrectly published as 73-2-71. It should appear as order 73-2-31, as set forth above.

[Docket No. 25171]

#### IBERIA AIR LINES OF SPAIN Notice of Prehearing Conference and Hearing

Iberia Air Lines of Spain, foreign air carrier permit, Spain-Boston/New York/ Washington-Baltimore, Spain-New York via Canada, Spain-San Juan and Miami, and points beyond San Juan.

Notice is hereby given that a prehearing conference in the above-entitled matter is assigned to be held on March 13, 1973, at 10 a.m., local time, in Room 503, Universal Building, 1825 Connecticut Avenue NW., Washington, DC, before Administrative Law Judge William F. Cusick.

Notice is also given that the hearing may be held immediately following conclusion of the prehearing conference unless a person objects or shows reason for postponement on or before March 6, 1973.

Dated at Washington, D.C., February 22, 1973.

RALPH L. WISER, [SEAL] Chief Administrative Law Judge. [FR Doc.73-3741 Filed 2-27-73;8:45 am]

[Order 73-2-85]

## WESTERN AIR LINES, INC.

Order of Investigation and Suspension Regarding Hawaiian GIT Routing Changes

Adopted by the Civil Aeronautics Board at its office in Washington, D.C., on the 22d day of February 1973.

By tariff revisions 1 marked to become effective February 23, 1973, Western Air Lines, Inc. (Western) proposes to permit members of 154-passenger group inclusive tours to Hawaii to stop over in Las Vegas at no extra charge, and to provide for such stopovers by publishing new routings via Las Vegas in conjunction with American Airlines, Inc. (American), Air Canada, Delta Air Lines, Inc. (Delta), Eastern Air Lines, Inc. (Eastern), National Airlines, Inc. (National), and Trans World Airlines, Inc. (TWA).

In support of its proposal, Western alleges that stopovers at Las Vegas are permitted for similar 154-passenger group inclusive tours to Hawaii and that both United Air Lines, Inc. (United) and Delta publish routings via Las Vegas which can be used for such tours.

No complaints have been filed.

Upon consideration of the tariff proposal and all relevant matters the Board finds that the routings proposed jointly with American, Eastern, and Air Canada may be unjust, unreasonable, unjustly discriminatory, unduly preferential, unduly prejudicial, or otherwise unlawful, and should be investigated. The Board further concludes that in view of the circuity involved these routings raise a sufficient question of reasonableness to warrant suspension of the joint routings with American and Eastern pending investigation.

These routings would require that the group first travel to Los Angeles, San Diego, or San Francisco, from which Western would provide round-trip transportation to Las Vegas and return at no extra cost before continuing outbound to Hawaii. A total backhaul distance ranging from 452 to 838 miles would be involved. Since the tariff provides that the group may stop over at the same point both outbound to and inbound from Hawaii, circuity could be double this amount

The Board has previously expressed its concern with the significant discounts from normal coach fares which these group fares represent, even on a direct basis.3 For this reason, we are not prepared to permit the further dilution of yield which would flow from this proposal without prior investigation.

Accordingly, pursuant to the Federal Aviation Act of 1958, and particularly sections 204(a), 403, 404, and 1002 thereof.

It is ordered, That:

1. An investigation be instituted to whether the provisions determine described in appendices A and B hereto, and rules, regulations, and practices affecting such provisions, are or will be unjust, unreasonable, unjustly discriminatory, unduly preferential, unduly prejudicial, or otherwise unlawful, and if found to be unlawful, to determine and prescribe the lawful provisions, and rules, regulations, or practices affecting such provisions:

2. Pending hearing and decisions by the Board, the provisions described in Appendix A hereto are suspended and

their use deferred to and including May 23, 1973, unless otherwise ordered by the Board, and that no changes be made therein during the period of suspension except by order or special permission of the Board;

- 3. The proceeding ordered herein be assigned for hearing before an Administrative Law Judge of the Board at a time and place hereafter to be designated: and
- 4. Copies of this order be filed in the aforesaid tariff and served on American Airlines, Inc., Eastern Air Lines, Inc., Air Canada, and Western Air Lines, Inc., which are hereby made parties to this proceeding.

This order will be published in the FEDERAL REGISTER.

By the Civil Aeronautics Board.

[SEAL]

PHYLLIS T. KAYLOR, Acting Secretary.

#### APPENDIX A.

Tariff CAB No. 143 Issued by Airline Tariff Publishers, Inc., Agent

On 2d and 3d Revised Pages 29, those portions of the routings reading "LAS-WA" in Routing Nos. 1, 2, 3, 4, 6, 7, 8, 9, 10, 11, 12, 16, 17, 18, 20, 22, 23, 26, 28, 29, 30, 31, 32, 33, 34, 37, 38, 39, 40, 44, 45, 46, and

#### APPENDIX B

Tariff CAB No. 143 Issued by Airline Tariff Publishers, Inc., Agent

On 2d and 3d Revised Page 29, those portions of the routing reading "LAS-WA" in Routing No. 48.

[FR Doc.73-3742 Filed 2-27-73;8:45 am]

#### COUNCIL ON ENVIRONMENTAL QUALITY

## ENVIRONMENTAL IMPACT STATEMENTS Notice of Public Availability

Environmental impact statements re-ceived by the council from February 12 through February 16, 1973.

Note: At the head of the listing of statements received from each agency is the name of an individual who can answer questions regarding those statements.

DEPARTMENT OF AGRICULTURE

Contact: Dr. T. C. Byerly, Office of the Secretary, Washington, D.C. 20250, 202-447-7803.

FOREST SERVICE

Draft, February 5

Cooperative Spruce Budworm Suppression Project, Maine, County: several The statement refers to the proposed aerial spraying in late May and June 1973, of 500,000 acres of state and private woodlands in Aroostock, Penob Piscataquis, and Washington Counties, in order to minimize further spruce budworm caused tree mortality. The chemical agents to be used are Zectran and fenitrothion. The insecticides may find their way into local water systems, with possible adverse effect to aqualic life. (82 pages) (ELR Order No. 00179) (NTIS Order No. EIS 73 0179-D)

<sup>1</sup> Revisions to Airline Tariff Publishers, Inc., Agent, Tariff CAB No. 143.

These fares permit individual travel from the point of origin to the assembly points of Chicago, Dallas/Fort Worth, Los Angeles, St. Louis, San Diego, or San Francisco. Stopovers are presently permitted at any of the assembly points.

3 Order 72-11-31, Nov. 10, 1972.

Druft, Pebruary 6

Rogue River, Mt. Hood, and Willamette National Forests, Oregon and California. The statement refers to a program of herbicides use within the three Na-tional Forests, for the purposes of re-forestation, forest plantation management, and the maintenance of rightsof-way, among others. The chemical agents to be used are Amitrole, Dicamba, 2.4-D. 2.4.5-T, Silvex, and Picloram. Counties to be affected are Multnomah, Hood, Wasco, Ciackamas, Marion, Linn, Lane, Douglas, Jackson, Klamath, and Josephine in Oregon, and Siskiyou in California, Nontarget species will be affected. (Approximately 400 pages) (ELR Order No. 00192) (NTIS Order No. EIS 73

#### SOIL CONSERVATION SERVICE

Draft, February 6 Swan Creek Watershed Project, Ala. County, Limestone. The statement refers to a project which is designed to provide flood protection on the 56,429-acre watershed. Conservation land treatment measures will be employed on 39,110 acres; structural measures will include 12.5 miles of channel works and 12 miles of channel clearing. Approximately 300 acres of forest land will be cleared for project installation, (22 pages) (ELR Order No. 00189) (NTIS Order No. EIS 78 0189-D)

#### ARCHITECT OF THE CAPITOL

Contact: Mr. George M. White, Architect of the Capitol, U.S. Capitol, Room SB 15, Washington, D.C. 20515, 202-225-1200.

Draft, February 13 Capitol Powerplant, District of Columbia. The statement refers to the proposed construction of a refrigeration plant building which is to be the first module of a long range expansion program for the Capitol Powerplant. The plant presently Capitol Powerplant. The plant presently produces steam for heating and chilled water for air conditioning for the Capitol, the two Senate Office Buildings, the three House Office Buildings, the Supreme Court Building, and the two Library of Congress Buildings; and steam heat alone for several other buildings. No significant No significant adverse impact is expected from the action. (39 pages) (ELR Order No. 00253) (NTIS Order No. EIS 73 0253-D)

## ATOMIC ENERGY COMMISSION

Contact: For nonregulatory matters: Mr. Robert J. Catlin, Director, Division of Environmental Affairs, Washington, D.C. 20545, 202-973-5391. For regulatory matters: Mr. A. Giambusso, Deputy Director for Reactor Projects, Directorate of Licensing, Washington, D.C. 20545, 202-973-7373.

Final, Pebruary 13

La Salle County Station, Ill. County: La Salle. The statement refers to an application by the Commonwealth Edison Co. for construction permits for the station. Two bolling water reactors, of 3293 MWt and 1100 MWe each, would be con-structed. Cooling water would be drawn from a to-be-constructed artificial lake, Approximately 6,860 acres of agricultural land will be required for the project; an additional 400 acres will be taken for appurtenant facilities (including transmission line); 30 families will be displaced. An unspecified amount of gaseous radioactive effluents will be released to the environs. (276 pages) Comments made by: USDA, COE, DOC, HEW, HUD, DOI, DOT, EPA, and FPC. (ELR Order No. 00247) (NTIS Order No. EIS 73 0247-F) Bailly Generating Station, Ind. County: Porter. The statement considers the issuance of a construction permit to the Northern Indiana Public Service Co. for a 1931 MWt, 685 MWe boiling water unit. Natural draft cooling towers will be used, with water being drawn from Lake Michigan. Approximately 34,000 curies of radioactivity in gaseous wastes and 25 curies (including 20 of tritium) in liquid wastes will be released to the environment annually. The mixing of cooling tower plume with smoke plume from existing coal-fired units may form acids which, with salts and liquid chemical wastes, may have adverse effects upon flora and fauna in the adjacent Cowles Bog National Landmark of the Indiana Dunes National Lakeshore. (338 pages) Comments made by: USDA, COE, DOC, HEW, DCI, DOT, EPA, and FPC. (ELR Order No. 00246) ( NTIS Order No. EIS 73 0246-F)

#### DEPARTMENT OF COMMERCE

Contact: Dr. Sidney R. Galler, Deputy Assistant Secretary for Environmental Affairs, Department of Commerce, Washington, D.C. 20230, 202-967-4335.

Final, February 12
Fruit/Church Industrial Park, Calif.
County: Fresno. The statement refers
to the proposed development of an industrial park in southwest Fresno. action will include a loan to the O'Neill Meat Co., which will enable it to modernize its plant; and a grant to the city of Fresno, which will permit the acquisition of the 74-acre site and its development for use by heavy industry. There will be increases in noise, dust, and exhaust emissions during and after construction. (163 pages) and Comments made by: USDA, EPA, HUD, and DOI. (ELR Order No. 00240) (NTIS Order No. EIS 73 0240-F)

#### DEPARTMENT OF DEFENSE

#### ARMY CORPS

Contact: Mr. Francis X. Kelly, Director, Office of Public Affairs, Attention: DAEN-PAP, Office of the Chief of Engineers, U.S. Army Corps of Engineers, 1000 Independence Avenue SW., Washington, DC 20314, 202—693-7168.

#### Draft, February 16

West Terre Haute Levee, Ind. The proposed project involves the construction of 10 -000 feet of levee, 845 feet of concrete wall, 2,000 feet of railroad fill slope blanket, and 1,900 feet of raised street, in order to provide local flood protection for the city of West Terre Haute, Sixty acres of land will be committed to the project. (11 pages) (ELR Order No. 00281) (NTIS Order No. EIS 73 0281-D)

#### Draft, February 15

Aguirre Power Complex, Puerto Rico, The statement refers to the proposed granting of the permit for construction of a discharge channel under section 10 of the River and Harbor Act of 1899. Associated action involves the construction of a steam-electric power generating plant (utilizing two low sulfur fuel oil fired 420 mw. units) and transmission lines. The 317.5-acre site consists of 154 acres of mangrove forest and 112 acres of agricultural land. An additional 42 acres of live mangrove will be eliminated during construction of the discharge canal and dumping area. Cooling water will be drawn from Jabos Bay at 552,000 g.p.m. (Approximately 400 pages) (ELR Order No. 00267) (NTIS Order No. EIS 72 0267-D)

Final, February 16

Ririe Dam and Lake, Idaho, Counties: Bonneville and Bingham. The statement refers to the proposed construction of Ririe Dam Lake on Willow Creek. The project, which is for the purpose of flood control, is 26 percent complete. A 251foot high rockfill dam is being constructed, along with a 7.8-mile long floodway channel. Approximately 6.815 acres, of which 1,560 will be inundated, are required for the project; 12 miles of na-tural stream will also be inundated. Much of the area involved is farm land and wildlife habitat. (115 pages) Comments made by: USDA, EPA, DOI, and PRBC. (ELR Order No. 00276) (NTIS Order No. EIS 73 0276-F)

#### DELAWARE RIVER BASINS COMMISSION

Contact: Mr. W. Brinton Whitall, Secretary, Post Office Box 360, Trenton, NJ 08603, 609-883-9500.

#### Draft, February 6

Edge Moor Steam Electric Generating Station, Delaware. County: New Castle. The statement refers to the proposed construction of Unit 5, a 400 mw. oilfired steam-electric generating station; the replacement of the four existing coal-fired units with oil-fired units; and the construction of such related facilities as storage tanks, a domestic waste system, inlet and outlet works, and a water channel. The project will discharge additional amounts of solids, chemical, and waste heat to the Delaware River. (Approximately 400 pages) (ELR Order No. 00193) (NTIS Order No. EIS 73 0193-D)

## Final, February 14

Point Pleasant Diversion Plan, Pennsylvania. Counties: Bucks and Mont-gomery. The statement refers to a proposed pumping station on the Delaware River at Point Pleasant, which would pump water through a transmission main to a 46 million gallon reservoir. There the flow would be diverted, part flowing to the North Branch Neshaminy Creek and Reservoir PA-617 for augmentation of low summer flow; and part being pumped into East Branch Perkiomen Creek, in order to serve the Limerick Nuclear Power Station and the future supply needs of Bucks and Montgomery Counties. Without additional reservoirs in the upper Delaware basin consumptive use of its water will require controls, conceivably to the detriment of producing electrical energy. (Approximately 300 pages) Comments made by: USDA, EPA, and DOI, agencies of Penn-sylvania and New Jersey, and concerned citizens. (ELR Order No. 00260) (NTIS Order No. EIS 73 0260-F)

#### GENERAL SERVICES ADMINISTRATION

Contact: Mr. Rod Kreger, Acting Administrator, GSA-AD, Washington, D.C. 20405, 202-343-6077.

## Draft, February 6

Metropolitan Correctional Center, Philadelphia, Pa. The proposed action is the construction of a new Metropolitan Correctional Center (MCC) in urban Phila-delphia. The facility will be operated by the Bureau of Prisons, Department of Justice. The MCC will provide detention of persons awaiting trial or sentencing for Federal offenses, and for those serving short-term sentences. The five-story structure will have a capacity of 300. Ad-verse impact will include construction disruption. (46 pages) (ELR Order No. 00190) (NTIS Order No. EIS 73 0190-D)

#### DEPARTMENT OF HEW

Contact: Mr. Paul Cromwell, Office of the Assistant Secretary for Health and Scientific Affairs, Room 3718 HEWN, 3000 Independence Avenue SW., Washington, DC 20202, 202—963-4456.

Final, February 14

Community College of Delaware County, Pa. County: Delaware. The statement refers to the proposed construction of a new community college on a 120-acre site. The facility will serve 2,500 students and cost \$18 million. Concern has been expressed that construction will adversely affect local water systems. (171 pages) Comments made by: USDA, 2 EPA, 2 COE, 2 DOI, and 2 DOT. (ELR Order No. 00264) (NTIS Order No. EIS 73 0264-F)

#### DEPARTMENT OF INTERIOR

Contact: Mr. Bruce Blanchard, Director, Environmental Project Review, Room 7260, Department of the Interior, Washington, D.C. 20240, 202—343-3891.

BUREAU OF SPORTS FISHERIES AND WILDLIFE

Draft, February 13

Hawaiian Islands National Wildlife Refuge,

Hawaii. County: Honolulu. The statement refers to a legislative proposal that
303,963 acres of the 304,203 acre Hawaiian Islands National Wildlife Refuge
be designated as wilderness within the
National Wilderness Preservation System. The area includes island groups,
reefs, shoals, and adjacent submerged
lands of the Leeward Hawaiian Islands.
(39 pages) (ELR Order No. 00251) (NTIS
Order No. EIS 72 0251-D)

#### NATIONAL PARK SERVICE

Draft, February 13

Katmai National Monument, Alaska. The statement, a revised draft, proposes the legislative designation of 2,603,547 acres of the Monument as wilderness. The establishment of Katmai Wilderness would insure protection of a primitive area containing 100 miles of ocean bays, fjords, and lagoons, backed by a range of glacier covered peaks and voicante crater lakes. The interior provides important habitat for the Alaskan brown bear, as well as such rare and endangered species as the wolverine and the bald eagle. (61 pages) (ELR Order No. 00249) (NTIS Order No. EIS 73 0249-D)

Proposed Wilderness, Mesa Verde National Park, Colo. County: Montezuma. The statement refers to the proposed legislative designation of three units of wilderness (totaling 8,100 acres) in the 52,074 acre Mesa Verde National Park. Not recommended for wilderness is the balance of roadless area lands (34,000 acres) which contain a high density of Pueblo archeological resources which have not yet been fully surveyed. (77 pages) (ELR Order No. 00248) (NTIS Order No. EIS

73 0248-D)

Draft, February 6
Crater Lake National Park, Oreg. County;
Klamath. The statement refers to the
proposed legislative designation of 115,900 acres of the 160,290-acre Crater Lake
National Park as wilderness. Such designation will forego the possibility of additional visitor facilities and developments in the present roadless area (80
pages) (ELR Order No. 00182) (NTIS
Order No. EIS 73 0182-D)

OFFICE OF COAL RESEARCH

Final, February 15

Synthetic Fuels Pilot Plant, W. Va. The statement refers to the modification and operation of a synthetic fuels pilot plant at Cresap. The purpose of the plant is that of defining the most economic conditions for the conversion of high-sulfur Eastern coal to low sulfur fuel oil for utility station use. The statement anticipates no environmental problems from the revised pilot plant. (160 pages) Comments made by: EPA, HEW, and DOI. (ELR Order No. 00270) (NTIS Order No. EIS 73 0270-F)

#### OFFICE OF SALINE WATER

Final, February 15

Desalting Technology. The statement refers to a proposed 5-year extension of research and development projects and programs which are intended to improve desalting technology. The research is being conducted under Public Law 92-60. Separate impact statements will be prepared on specific programs as required. (92 pages) Comments made by: USN, DOC, COE, EPA, HUD, and DOL, (ELR Order No. 00266) (NTIS Order No. EIS 73 0266)

NATIONAL CAPITAL PLANNING COMMISSION

Contact: Mr. Donald F. Bozarth, Director of Current Planning and Programing, Washington, D.C. 20576, 202—382-1471.

Draft, February 16

Downtown Urban Renewal Area, District of Columbia. The statement refers to proposed modification to the Downtown Urban Renewal Plan for the District of Columbia's Fourth Year Neighborhood Development Program (NDP-4). The modifications provide for addition of land use and building controls to the Plan; the designation of a site for a new fire station; the designation of a 1½-acre site for clearance. Adverse effects will include construction disruption and increased demands upon water and sewage facilities. (176 pages) (ELE Order No. 00272) (NTIS Order No. EIS 73 0272-D)

Shaw School Urban Renewal Pian, District of Columbia. The statement refers to proposed modifications to the Shaw School Urban Renewal Pian for the District of Columbia's Fourth Year Neighborhood Development Program (NDP-4). The modification would provide for the designation of five sites for residential development; the designation of five sites for public/open space; and the designation of several squares for rehabilitation. New residential construction will total 392 units. Adverse effects of the action will include construction disruption and increased demand upon existing water and sewer facilities. (203 pages) (ELR Order No. 00274) (NTIS Order No. EIS 73 0274-D)

#### DEPARTMENT OF TRANSPORTATION

Contact: Mr. Martin Convisser, Director, Office of Environmental Quality, 400 Seventh Street SW., Washington DC 20590, 202—466-4357.

PEDERAL AVIATION ADMINISTRATION

Draft, February 12

Washington National and Dulles International Airports, District of Columbia. The statement proposes policy changes in the use of Washington National Airport (DCA) and Dulles International Airport (IAD). Those changes are: DCA will be operated solely as a short haul airport insofar as air carrier operations are concerned (policy will increase utili-zation of Dulles by shifting longer haul flights from DCA to IAD), no significant expansion of DCA will occur (except for improving airport access and egress, baggage handling, and overall aesthetics); the upper limitation of 40 carrier operstions per hour will be reduced as new large aircraft are scheduled into DCA Increased utilization of water and sewer facilities and increased air pollution at both airports will occur. (95) (ELR Order No. 00229) (NTIS Order No. EIS 73 0229-D)

Oresco Municipal Airport, Iowa. County:
Howard. The proposed project is the relocation and surfacing of the primary
landing strip consisting of a 50' x 2950'
NW/SE Portland cement concrete surface. Approximately 20 acres of land will
be obtained for the purposes of constructing the landing strip. (83 pages)
(ELR Order No. 00231) (NTIS Order No.
EIS 73 0231-D)

Beloit Municipal Airport, Kans. County:
Mitchell. The proposed project is the
paving and extending of Runway 17/35
to 3,000' x 60'. The action also contemplates constructing a turnsround and
connecting taxiway apron; installation
of medium intensity runway lighting, including VASI 2, lighted wind cone, beacon, segmented circle, and runway marking. Approximately 44 acres of land will
be acquired for airport development and
clear zones. Increases in noise and air
pollution will occur. (65 pages) (ELR
Order No. 00236) (NTIS Order No. EIS
73 0236-D)

Houghton Lakes Municipal Airport, Mich.

County: Roseommon. The proposed project calls for the reimbursement for approximately 115 acres of land to extend and widen Runway 9-27 from 2,900 x 60 to 4,000 x 75; construct a taxiway type turnaround on the east end of Runway 9-27 and install medium intensity lighting, including 2-box VASI. Tree clearance in the approach to the runway (20 acres) will reduce wildlife habitat. The extension will traverse part of a swamp destroying part of its natural environment. Increases in noise and air pollution will occur. (28 pages) (KLR Order No. 00232) (NTIS Order No. EIS 73 0232-D)

Detroit Lakes Airport, Minn. County.

Becker. The proposed project is to extend and widen the existing 75' x 3,40' NW/SE runway to 100' x 4,500', relocate and install medium intensity runway lights, enlarge existing apron and install VASI. The facility will require 92.75 acres of land and relocate a township road. Adverse effects will include loss of agricultural land and wildlife habitat and increases in noise and air pollution levels (18 pages) (ELR Order No. 00235) (NTIS Order No. EIS 73 0235-D)

Seminole Municipal Airport, Okla. County:
Seminole. The proposed project is designed to reconstruct and mark existing.

N/S Runway (3,000' x 75'), extend runway (600' x 75'), construct stud taxiway, and install medium intensity runway lights. No land will be acquired. Increases in air and noise pollution will occur. (27 pages) (ELR Order No. 00233) (NTIS Order No. EIS 73 0233-D)

Final, Pebruary 16

clumbia-Adair County Airport. Ky. County: Adair. The statement refers to the proposed construction of a new air-Columbia-Adair port capable of accommodating propeller aircraft under 12,500 pounds on a 24hour basis. The project will provide for a 4,000° x 75° paved runway and future development of a 1,000-foot extension, medium intensity lights, apron, and taxiway. The airport will be constructed on predominantly city-owned land with approximately 40 acres acquired from private property owners. Air and noise pollution levels will increase. (37 pages) Comments made by: USDA, DOI, DOT, EPA, and HEW. (ELR Order No. 00278) (NTIS Order No. EIS 73 0278-F)

#### FEDERAL HIGHWAY ADMINISTRATION

Draft, February 13

Mills Avenue Extension-Orlando, County: Orange. The proposed project is the extension of Mills Avenue in Orlando. Total length of the project is 0.545 mile. The facility will displace between 32 and 60 individuals. Approximately 200 trees will be removed. The facility, by means of fill, would reduce the area of Lake Lawson from 10.4 acres to 10 acres. Increases in noise and air pollution will occur, (84 pages) (ELR Order No. 00256) (NTIS Order No. EIS 73 0256-D)

Dreft, February 12

Breman Bypass (US-6), Indiana. County: Marshall. The proposed project is the construction of U.S. Highway 6, bypass of Breman. Project length is 7 miles. The facility will require 230 acres of land and displace four to nine families, depending upon the alternate chosen. Increases in noise and air pollution levels will occur. (34 pages) (ELR Order No. 00243) (NITS Order No. EIS 73 0243-4)

Dreft, February 9

I-787 Connection (Hoosick Street Bridge), New York, Counties: Albany and Rensselaer. The proposed project is the construction of a multilane (eight lanes) facility (including a bridge over the Hudson River) known as the Hoosick Street Bridge. The 0.8-mile project will extend from Maplewood to Troy. Depending upon alternate chosen, the project will displace between 135 and 213 families and 34 to 41 businesses. Relocation of existing public utilities and the acquisition of a part of a church will occur. Noise and air pollution levels will increase, (179 pages) (ELR Order No. 00228) (NTIS Order No. EIS 73 0228-D)

U.S. 17-South Carolina, South Carolina. Counties: Georgetown and Charleston. The statement refers to the proposed multilane widening of a 41.8 miles section of U.S. Route 17, of which 8.4 miles is in Georgetown County and 33.4 miles is in Charleston County. The project would extend from Road S-23 to near South Carolina Route 41. Existing twolane bridges over both the North and South Santee Rivers will be widened or replaced to provide four-lane traffic movement. Seven businesses, 57 resi-dences, four unidentified structures, and a firetower will be displaced. One acre of section 4(f) land from the Buck Hall recreation area will be encroached upon. (20 pages) (ELR Order No. 00220) (NTIS Order No. EIS 73 0220-D)

Draft, February 8

Tennessee State Route 1 (U.S. 11W), Tennessee. County: Hawkins. The proposed project is the improvement and relocation of State Route 1 (U.S. 11W). Project length is 12 miles. Depending upon the

alternate chosen, between 150 and 175 acres of land would be acquired for rightof-way; 20 to 30 families and 0 to 1 businesses would be displaced. The facility will traverse four streams causing silta-tion, sedimentation, and erosion that will be detrimental to the aquatic life found in the streams. Other adverse effects will be loss of wildlife and in-creased noise and air pollution. (40 pages) (ELR Order No. 00210) (NTIS Order No. EIS 73 0210-D)

U.S. 8, Spring Creek Drive, Wisconsin, Counties: Lincoln and Oneida. The proposed project is the relocation and reconstruction of portions of U.S. High-way 8. Project length is 10 miles. Construction of the facility will require 190 acres of land consisting of 80 percent timberland, 15 percent open lands, and 5 percent farm lands. Two farms will be crossed by the project. There will be a decrease in air quality. (18 pages) (ELR Order No. 00211) (NTIS Order No. EIS 73 0211-D)

Final, February 8

FA Route 2, Illinois. County: Winnebago. The proposed project is the construction of a 5.8-mile segment of FA Route 2. Two hundred and thirty-two acres of land will be acquired for right-of-way; 13 families, two farms and a rural fire department will be displaced. Adverse effects will include increases in noise and air pollution levels. (57 pages) Comments made by: USDA, DOI, DOT, EPA, and HUD. (ELR Order No. 00196) (NTIS Order No. EIS 73 0196-F)

Final, February 13

169-Kansas, Kansas, Counties; Allen and Neosho. The proposed project is the relocation of 34 miles of U.S. 169. The facility will require 1,746 acres of land (of which 1,023 acres is farmland) for right-of-way and displace seven families. Eighty-five farm tracts will be severed by the project. The facility will traverse the Neosho River and other waterways causing erosion, increased water pollution and the possible contamination of public water supplies of surrounding communities. Other adverse effects will include the loss of aquatic and wildlife habitat, the encroachment upon two archeological sites, increased noise and air pollution, and the disruption of community activities. (192 pages) Comments made by: USDA, COF, DOI, DOT, EPA, HUD, OEO, and State agencies. (ELR Order No. 00257) (NTIS Order No. EIS 73 0257-F)

Final, February 8

Somerset-London Road (Kentucky 80), Kentucky. County: Laurel. The state-ment refers to the proposed relocation of Kentucky 80 between Somerset and London. The project is a segment of the Appalachian Developmental Highway System, designated as corridor "J". Total project length is 6.4 miles. Approximately 250 acres of land will be committed to the action; 23 residences and two businesses will be displaced. Other impacts include severance of some medium-sized tracts of land and noise and air pollution during construction, (57 pages) Comments made by: COE, EPA, HEW, DOI, DOT, and State and local agencies. (ELR Order No. 00201) (NTIS Order No. EIS 73 0201-F)

Final February 13
U.S. 31, Michigan, Michigan. County:
Mason. The proposed project is the construction of 9.5 to 11 miles of U.S. 31. The amount of acreage required for right-ofway and the number of displacements is unspecified. Short and long-term agri-

cultural production, and archeological and prehistoric sites will be adversely affected. Established drainage patterns and ground water levels and flows will be disrupted or reduced, affecting adja-cent wetlands. Other adverse impacts will include loss of aquatic and wildlife habitat, increased levels of noise, air, and water pollution, and complex erosion and sedimentation. (211 pages)
Comments made by: USCG, EPA, HUD,
and State agencies. (ELR Order No.
00255) (NTIS Order No. EIS 73 0255-F)

U.S. COAST GUARD

Draft, Pebruary 6

USCG Fire Test Facility, Alabama, The statement refers to the proposed berth-ing of the 460' cargo ship the Mayo Lykes at Little Sand Island in Mobile Bay, for use as a fire test platform. The testing consists of lighting an appropriate fire aboard the vessel and observing the fire-fighting technique in question. The fires will use oil transported from USCG Base, Mobile, as fuel. Adverse effects include possible water pollution from the test fuel and extinguishing agents, and air pollution from test smoke. (6 pages) (ELR Order No. 00186) (NTIS Order No. EIS 73 0186-D)

Final, February 16

Oil Pollution Prevention Regulations. The statement refers to proposed regulations concerning the prevention of oil pollution from vessels and oil transfer facilities. The marine environments of all states containing navigable waters, and particularly those states containing marine (inland or coastal) oil transfer facilities, are expected to be enhanced as a result of the implementation of the regulations, (25 pages) Comments made by: STAT and DOT, (ELR Order No. 00279) (NTIS Order No. EIS 73 0279-F)

> TIMOTHY ATKESON, General Counsel.

[FR Doc.73-3707 Filed 2-27-73;8:45 am]

## **ENVIRONMENTAL PROTECTION** AGENCY

AMCHEM PRODUCTS, INC.

Notice of Filing of Petition Regarding Pesticide Chemical

Pursuant to provisions of the Federal Food, Drug, and Cosmetic Act (sec. 408 (d) (1), 68 Stat. 512; 21 U.S.C. 346a(d) (1)), notice is given that a petition (PP 3F1353) has been filed by Amchem Products, Inc., Ambler, Pa. 19002, proposing establishment of a tolerance (40 CFR Part 180) for residues of the plant regulator ethephon ((2-chloroethyl)phosphonic acid) in or on the raw agricultural commodity cranberries at 6 parts per million.

The analytical method proposed in the petition for determining residues of the plant regulator is a procedure in which the residues are esterified with diazomethane and then analyzed by gas chromatography using an alkali thermionic detector.

Dated: February 23, 1973.

HENRY J. KORP. Deputy Assistant Administrator for Pesticide Programs.

[FR Doc.73-3752 Filed 2-27-73;8:45 am]

#### CIBA-GEIGY CORP.

#### Notice of Withdrawal of Petitions Regarding Pesticide Chemical and Food Additive

Pursuant to provisions of the Federal Food, Drug, and Cosmetic Act (sec. 408 (d) (1), 409(b) (5), 68 Stat. 512; 72 Stat. 1786; 21 U.S.C. 346a(d) (1), 348(b) (5)), the following notice is issued:

In accordance with § 180.8 Withdrawal of petitions without prejudice of the pesticide procedural regulations (40 CFR 180.8) and § 121.52 Withdrawal of petitions without prejudice of the procedural food additive regulations (21 CFR 121.52), CIBA-GEIGY Corp., Ardsley, N.Y. 10502, has withdrawn its petitions (PP 9F0779, PP 1F1049, FAP 2H5003 and FAP 2H2663), notices of which were published respectively in the FEDERAL REGIS-TERS of January 8, 1969 (34 FR 273). November 11, 1970 (35 FR 17364), January 11, 1972 (37 FR 411), and August 17, 1971 (36 FR 15679), proposing establishment of tolerances for residues of the insecticide isopropyl 4,4'-dibromobenzilate in or on the raw agricultural commodities apples at 5 parts per million; citrus fruits at 3 parts per million; in meat, fat, and meat byproducts of cattle, goats, hogs, horses, and sheep at 0.75 part per million; in milk at 0.03 part per million; in or on apple pomace at 12 parts per million resulting from application of the insecticide to apples, and in or on dried citrus pulp at 9 parts per million resulting from application of the insecticide to citrus fruit.

Dated: February 23, 1973.

HENRY J. KORP, Deputy Assistant Administrator for Pesticide Programs.

[FR Doc.73-3753 Filed 2-27-73;8:45 am]

# ENVIRONMENTAL IMPACT STATEMENTS Availability of Agency Comments

Pursuant to the requirements of section 102(2)(C) of the National Environmental Policy Act of 1969 and section 309 of the Clean Air Act, as amended, the Environmental Protection Agency (EPA) has reviewed and commented in writing on Federal agency actions impacting the environment contained in the following appendices during the period from January 19, 1973, to January 31, 1973.

Appendix I contains a listing of draft environmental impact statements reviewed and commented upon in writing during this reviewing period. The list includes the Federal agency responsible for the statement, the number and title of the statement, the classification of the nature of EPA's comments as defined in Appendix II, and the EPA source for copies of the comments as set forth in Appendix V.

Appendix II contains the definitions of the classifications of EPA's comments on the draft environmental impact statements as set forth in Appendix I.

Appendix III contains a listing of final environmental impact statements reviewed and commented upon in writing during this reviewing period. The listing will include the Federal agency responsible for the statement, the number and title of the statement, a summary of the nature of EPA's comments, and the EPA source for copies of the comments as set forth in Appendix V.

Appendix IV contains a listing of proposed Federal agency regulations, legislation proposed by Federal agencies, and any other proposed actions reviewed and commented upon in writing pursuant to section 309(a) of the Clean Air Act, as amended, during the referenced reviewing period. The listing includes the Federal agency responsible for the proposed action, the title of the action, a summary of the nature of EPA's comments, and

the EPA source for copies of the comments as set forth in Appendix V.

Appendix V contains a listing of the names and addresses of the sources for copies of EPA comments listed in Appendixes I, III, and IV.

Copies of the EPA Order 1640.1, setting forth the policies and procedures for EPA's review of agency actions, may be obtained by writing the Public Inquiries Branch, Office of Public Affairs, Environmental Protection Agency, Washington, D.C. 20460. Copies of the draft and final environmental impact statements referenced herein are available from the originating Federal department or agency or from the National Technical Information Service, U.S. Department of Commerce, Springfield, Va. 22151.

Dated: February 15, 1973.

SHELDON MEYERS,
Director,
Office of Federal Activities.

APPENDIX I DRAFT ENVIRONMENTAL IMPACT STATEMENTS FOR WHICH COMMENTS WERE ISSUED BETWEEN JANUARY 19, 1973 AND JANUARY 31, 1973

Responsible Federal agency	Title and identifying number	General nature of comments	Source for commen
Atomic Energy Commission	D-AEC-00073-NM: Transuranium Solid Waste Devel-	3	G
	opment Facility, N. Mex. D-AEC-00080-VA: North Anna Nuclear Generating	ER-2	D
	Station Louisa, County, Va. D-AEC-06068-NJ: Salem Nuclear Generating Station,	ER-2	0
	D-AEC-06072-CA: San Onofre Nuclear Generating	ER-2	1
	Station, Calif. D-AEC-06073-IA: Duane Arnald Energy Center, Iowa.	ER-2	H
Corps of Engineers (Civil	D-COE-30047-HI: Beach Erosion Control Improve-	LO-1	1
Works).	ments, Waikiki Beach, Hawaii. D-COE-30051-HI: Kaimu Beach, Hawaii, Shore	LO-2	1
	Protection. D-COE-30056-GA: Tybee Island, Georgia Beach	LO-1	E
	Erosion Control. D-COE-32082-CT: New London Harber, Conn	LO-2	В.
	D-COE-32392-MN; Mississippi River Days High Landing, Minn.	LO-2	Y.
	D-COE-36187-MI: Harbor of Refuge, Lexington,	EU-2	F
	Sanilac County, Mich. D-COE-35051-NY: Maintenance Dredging Buttermilk	ER-1	.0
	Channel, N.Y. D-COE-36167-NY: Updated Red Creek Flood Control	3	0.
	Project, N.Y. D-COE-36180-NJ: Atlantic Highlands Marina Area,	ER-2	C
	Sandy Hook Bay, N.J. D-COE-36181-00: North Atlantic Regional Water Re-	3	Λ
	sources Study, D-COE-36187-AR; Bayou Bodeau and Tributaries,	ER-2	0
	Ark, and La. D-COE-36199-AR; St. Francis Basin Project, Mo. and	LO-1	0
	Ark.	LO-2	E .
	D-COE-82052-FL: Aquatic Plant Control Program, Fla.		
Department of Agriculture	D-DOA-36141-IL; Mendota Water shed La Salle and Bureau Countles, III.	LO-2	¥
	D-DOA-61005-IL: Upper Salt Creek Watershed Du	EB-2	¥
	Page County, Ill. D-DOA-61108-MT: Burnt Fork Planning Unit, Bitter-	LO-2	1
	D-DOA-62025-AZ: Mineral Exp. Blue Range, Apacha	ER-1	1
	National Forest, Aris. D-DOA-62026-NC: Mills River Unit 7, Pisgah National	LO-2	E
	Forest, N.C. D-DOA-82055-00: Imported Fire Ant Cooperative	ER-2	A
	D-DOA-82057-UT: Herbicide Control Sagebrush Wye- this in Utah.	LO-1	1
Department of Commerce	D-DOC-61108-CA: Fruit/Church Industrial Park, Fresno County, Calif.	LO-2	. 1
Department of Defense	D-DOD-10030-NC: Exotic Dancer VI-Joint Exercise, Coastal Plain, N.C.	LO-1	E
	500000 F.1000 F.1000		

APPENDED I CONTINUED DE LEGISLATURE PARANTES I CONTINUES ESTA DELLE DEFENDE LANGARDA 16, 1073 AND AND LANGARDA DELLE SANCARIA 16, 1070 CONTINUES DE LEGISLA DE LA CONTINUE DEL CONTINUE DE LA CONTINUE DEL CONTINUE DE LA CONTINUE DEL CONTINUE DE LA CONTINUE DEL CONTINUE DE LA CON

Department of Transportation D-DOT-40449-TL State Route 44 Lake County, Fig. 10-1 E D-DOT-4048-SC U.S248 Sentince, S. S.  D-DOT-4048-SC U.S248 Sentince, S. S.  D-DOT-4048-SC U.S248 Calcianze High Program, Md.  Baltimore Street at Elliott Informative Md.  D-DOT-4048-SC U.S248 Calcianze High Program, Md.  D-DOT-4048-SC U.S248 Calcianze High Program, Md.  D-DOT-4048-SC U.S34 Calcianze High Program, Md.  D-DOT-4048-SC U.S34 Calcianze High Program, Md.  D-DOT-4048-SC U.S34 Calcianze High Program U.S38 and I-49 Calcianze Canny, Md.  D-DOT-4048-SC U.S34 Calcianze High Program U.S38 and I-49 Calcianze Canny, Md.  D-DOT-4048-SC U.S34 Calcianze High Program U.S38 and I-49 Calcianze High Program U.S38 and I-49 Calcianze High Program U.S38 and I-49 Calcianze High Program U.S48 Calcianze U.S.		0045	-			1100	-	****				414.00	_		-1-2	200		2000	100	
D-DOT-4649-FL State Route 44, Lake County, Fla. D-DOT-4649-FL State Route 44, Lake County, Fla. D-DOT-4664-MD: 1-70 Neath Baltimore County to Baltimore Street at Ellicat Dufverency, Mc. D-DOT-4656-OR: Overgon FH-50, Clackarnes High-Yang, Clackarnes High-Yang, County, Mc. D-DOT-4656-OR: Overgon FH-50, Clackarnes High-Yang, County, Mch. D-DOT-4656-NI: Route 499 (U.S. St) west of Clar, Leavenese Counties, N. Boute 15, St (Retween U.S28 and 1-4) Berrier County, Mch. D-DOT-4656-NI: Route 15 Freeway, Sparts and Frenkeed Yourseling, N. D-DOT-4658-NI: Route 15 Freeway, Sparts and Prankeed Yourseling, N. D-DOT-4658-S. Gilmer County, Ga., Freject F. Go, R. Byrnes. D-DOT-4658-A. St (Glimer County, Ga., Freject F. Go, R. Byrnes. D-DOT-4658-A. St (Glimer County, Ga., Freject F. Go, R. Byrnes. D-DOT-4658-A. St (St and Highway St Iron U.S. 69 In Proceeding Ministry Min. D-DOT-4658-TN: Buttherford and Canana Counties, The Person Highway. D-DOT-4658-TN: Buttherford and Canana Counties, The Person Highway. D-DOT-4658-A. St St Mary's Alrycet, Nagoner, County Ministry Ministry Alport, Nagoner, D-DOT-4658-A. St Mary's Alrycet, Nagoner, D-DOT-4658-A. St Mary's Alrycet, Nagoner, John Ministry Ministry Alport, Nagoner, D-DOT-4658-A. St Mary's Alrycet, Nagoner, John Ministry Ministry Alport, Nagoner, D-DOT-4658-A. St Mary's Alrycet, Nagoner, John Ministry Ministry Alport, Nagoner, D-DOT-4658-A. St Ministry M	MMC	H	163 mg	-	0	Ma	0	D	N.	мм	MM	E	144	0	H	M	Di.	14	H	14
	HOLL	00	101	10-2	10-1	100-1	10-1	LO-1	1-07	LO-1 EB-2	ER-2 ER-2	EB-2	10-1	101	10-3	LO-2	1.0-2	1-0-1	29	10
Transportation  a. Administra- Commission. commission.	D-DOT-49339-FL: State Route 44, Lake Ceunty, Fla. D-DOT-41578-SC: U.S. 431 Semiter, S.C. D-DOT-4634-MD: 1-70 North Salimore County to Raitmore Street at Filtret Pricesses. M4	D-DOT-41616-OR: Oregon FH-55, Clerkamss High-	D-DOT-4835-NC: Wake County, U.S1 N.C. D-DOT-41629-60: FAP. Bome 459 (U.S. 36) west of	D-DOT-41600-MI. U.SM (Between U.SMandI-94)	D-Borner County, Martin D-BOT-41655-NJ: Robin 15 Freeway, Sparts and Prontford Townships N. 1	D-DOT-4468-6C. Shaw Freeway at Semiter, S.C. D-DOT-4468-6A. Glimer County, Ga., Project F.	D-DOT-GET-OK: State Highway 20 from U.S. 69 in	D-DOT-440C-WU: Pullppd Bridge and Approaches, Rarbore Center W Vs.	D-DOT-Sites-IL: Macomb Municipal Alryort, McDon-	D-DOT-5830-AK; St. Mary's Altryet Project, Alacka, D-DOT-4838-KY; Jefferson-Buillet Consty, Ky, KY-	D-DOT-4165-AL-Jackson and Delaib Counties, Als. D-DOT-4169-TN: Butherford and Chemon Counties,	D-DOT-41664-AL: Marchall County, Alabana Project	D-DOT-51210-NC: Duplin County Airport, Keenes-	D-DOT-51211-OK: Sectsoryh Park Alrport, Wagoner,	Forest City Municipal	D-DOT-2123-TN: Sparts-White County Airport,		D-FMC-2380-00 Docket No. 72-35 Pacific Westbound		
	Department of Transportation.																Federal Aviation Administra-	e Commission	Vommission	ational Aerometics and Space Administration.

APPENDIX II-DEFINITION OF CODES FOR THE GENERAL NATURE OF EPA COMMENTS

ENTRONMENTAL DISPACT OF THE ACTION

LO-Lack of objection. EPA has no objections to the proposed action as described in the draft impact statement; or suggests only minor changes in the proposed action.

ER-Environmental reservations, EPA has reservations concerning the environmental effects of certain aspects of the proposed actification. EPA helieves that further study of suggested alternatives or modifications is required and has asked the originating Pederal agency to reassess these aspects.

EU-Environmentally unsattifactory, EPA believes that the proposed action is unsatis- b factory because of its potentially narmful in

effect on the environment. Furthermore, the Agency believes that the potential safeguards which might be utilized may not adequately protect the environment from hazards arising from this action. The Agency recommends that alternatives to the action be analyzed further (including the possibility of no action at all).

AMEGUACY OF THE IMPACT STATEMENT

Category 1—Adequate. The draft impact statement adequately sets forth the environmental impact of the proposed project or action as well as alternatives reasonably available to the project or action.

Category 2—Insufficient information EPA believes that the draft impact statement does not contain sufficient information to assess

ruly the environmental impact of the proposed project or action. However, from the information submitted, the Agency is able to make a preliminary determination of the impact on the environment, EPA has requested that the originator provide the information that was not included in the draft

Source for copples of comments

General nature of comments

Title and identifying number

Responsible Federal agency

Cutcgory 3-Inadequate. RPA believes that the draft impact statement does not adequately sssess the environmental impact of the proposed project or action, or that the

arallable alternatives. The Agency has ree quested more information and analysis concerning the potential environmental bazards
and has asked that substantial revision be
made to the impact statement.

If a draft impact statement is assigned a Category 3, no rating will be made of the project or action, since a basis does not generally exist on which to make such a determination.

# APPENDIX III

FINAL ENTRONMENTAL DIFACT FRANCISCO WHICH COMMENS WERE INCIDED REFEREN

Seurce for copies of comments	\$43 \$43	а ы	pq	М
General Nature of Comments	No objections on proposed project. Final state- ment satisfactorily responds to comments made by RPA during review of draft statements. No major objections to project. Boursers, state- ment does not cover all long form effects on park, only the effects of dracking. Requested overview statement encompassing both COR and Rureau of Outbook Roceasian aspects of	No objections to proposed project. All questions relies to § 1879. As at the draft statement were adoptinely soldnessed in the final statement. No objections relied on proposed project. Final statement soldshakening respect project. Final made by ZEA during review of draft statement	No objections taked on proposed project. Final Noticement satisfactorily responds to comments made by EPA during review of the draft state.	Ment. No cojectons are raised on proposed project. Final statement satisfactorily responds to comments made by RPA during review of the drift statement.
This and Identifying Number	F-VAD-81098-8C: New 400 bed VA Administration Hospital and moder-desires of existing buildings, Columbia, S.C. F-LOE E-1098-ALL Cownies State Purk Lakepoint Resert- W.F. George Lake, Chaits- booches River, Ala.	F-DOA-8209-PA: Grunder- ville Sensiary Landfill, Allo- therry, Warren, Pa. P-DOA-8200-NM: Cornudus, Nich and Copp Draws Water- sted, Tex., N. Mex.	F-DOD-55002-8C: 500 units of military housing, Shaw Air Force Base, S.C.	F-HUD-8008-64: Proposed new community of Sheens- doah, Coweta, County, Ga.
Bespensible Federal Agency	Veterans Administration, Oorps of Engineers,	Department of Agriculture.	Department of Defense,	Department of Housing and Urban Development.

# APPENDIX IV

RESCRIATIONS, LEGISLATION AND OTHER FIDERAL ASENCY ACTIONS FOR WHICH COMMENTS WERE ISSUED BETWEEN ACTION OF THE STATE OF T

Source for copies of comments	
General nature of comments	
Title	
Agency	

DE......

APPENDIX V-SOURCES FOR COPIES OF EPA.
COMMENTS

A. Director, Office of Public Affairs, Environmental Protection Agency, 401 M Street SW., Washington, DC 20480.

B. Director of Public Affairs, Region I, Environmental Protection Agency, Room 2303, John F. Kennedy Federal Building, Boston, Mass. 02203.

C. Director of Public Affairs, Begion II.
Environmental Protection Agency, Boom
847, 26 Federal Plaza, New York, N.Y. 10007.
D. Director of Public Affairs, Begion III.

D. Director of Public Affairs, Begion III Environmental Protection Agency, Curti Building, Sixth and Walnut Streets, Philadelphia, Pa. 19106.

E. Director of Public Affairs, Region IV, Environmental Protection Agency, Suite 390, 1421 Peachtree Street NE, Atlanta, GA 30009. F. Director of Public Affairs, Region V. Environmental Protection Agency, 1 North Wacker Drive, Chicago, IL 60606.

G. Director of Public Affairs, Region VI, Environmental Protection Agency, 1600 Patterson Street, Dallas, TX 75201.

H. Director of Public Affairs, Region VII, Environmental Protection Agency, 1735 Baltimore Street, Kansas City, MO 64108. I. Director of Public Affairs, Region VIII,

I. Director of Public Affairs, Region VIII, Environmental Protection Agency, Lincoln Tower, Room 916, 1860 Lincoln Street, Denver, CO 80203.

J. Director of Public Affairs, Region IX, Environmental Protection Agency, 100 Callfornia Street, San Francisco, CA 94102.

K. Director of Public Affairs, Region X, Environmental Protection Agency, 1200 Sixth Avenue, Seattle, WA 98101.

[FR Doc.73-3670 Filed 2-27-73;8:45 am]

## PETROCHEMICAL INDUSTRY ADVISORY COMMITTEE

#### Notice of Meeting

Pursuant to Public Law 92-463, notice is hereby given that a meeting of the Petrochemical Industry Advisory Committee will be held from 8:30 a.m. to 4:30 p.m. on March 22, 1973, in the National Environmental Research Center, Wing B, Classroom 2, Research Triangle Park, N.C.

The meeting will be primarily concerned with a review of the First Interim Report containing a study of various petrochemical industries submitted by the Houdry Division of Air Products, the contractor for the study.

The meeting will be open to the public, Any member of the public wishing to attend or participate or present comments should contact Mr. Leslie B. Evans, Executive Secretary, Petrochemical Industry Advisory Committee, (919) 688-8146, extension 295.

> WILLIAM D. RUCKELSHAUS, Administrator.

FEBRUARY 23, 1973.

[PR Doc.73-3751 Filed 2-27-73;8:45 am]

# FEDERAL COMMUNICATIONS COMMISSION

[FCC 73-215]

# PROGRAM-LENGTH COMMERCIALS Statement of Commission Position

FEBRUARY 22, 1973.

The Commission has issued several rulings concerning programs that interweave program content so closely with the commercial message that the entire

program must be considered commercial. (Although the decisions to date have dealt with "program-length" commercials, the policy expressed and the rulings described here can be equally applied to segments of programs.)

Program-length commercials three basic problems. Of primary concern is that such programs may exhibit a pattern of subordinating programing in the public interest to programing in the interest of salability. In addition, a program-length commercial is almost always inconsistent with the licensee's representations to the Commission as to the maximum amount of commercial matter that will be broadcast in a given clock hour. Finally, there are usually logging violations involved. For example, the entries in the logs may show a total of 6 minutes of commercial matter during a half-hour program, when the entire 30 minutes should have been logged as a commercial.

Some examples of program-length commercials are set out below. However, the examples are by no means all-inclusive, and licensees should not conclude that the fact that a program employs a different format will necessarily cause it to comply with Commission policies and rules. The licensee is expected to exercise its judgment in this area of its broadcast material as it does in all other areas of programing.

Example 1. A half-hour program is sponsored by a real estate developer. The program primarily shows views of the developer's latest venture, including its golf course, yacht club, marina, beach, and road and housing construction. The narration emphasizes the desirability of owning real estate generally and the desirability of buying real estate at the sponsor's development specifically. The narration also points out the desirability of the location in terms of nearby recreation areas, other facilities, access to highways and projected economic growth in the area. The narrator states that he has purchased land at the development and urges viewers to do the

These rulings include: Topper Corporation, 21 FCC 148 (1969); American Broadcasting Companies, Inc., 23 FCC 2d 132 (1970); American Broadcasting Companies, Inc., 23 FCC 2d 134 (1970); Columbus Broadcasting Company, Inc. (WRBL-TV), 25 FCC 2d 56, 18 RR 2d 684 (1970); Muttimedia, Inc. (WBIR-TV), 25 FCC 2d 59, 18 RR 687 (1970); KCOP-TV, Inc., 24 FCC 2d 149, 19 RR 2d 607 (1970); Dena Pictures, Inc., 31 FCC 2d 607 (1971); National Broadcasting Company, 29 FCC 2d 67, 21 RR 2d 593 (1971); WUAB, Inc., 37 FCC 2d 748, 26 RR 2d 137 (1972); and WFIL, Inc., 38 FCC 2d 411, 25 RR 2d 1027 (1972).

same. The entire program is commercial matter. See Columbus Broadcasting Company, Inc. (WRBL-TV), cited above in the footnote.

Example 2. A record producer sponsors a 15-minute program in which listeners are asked to identify various compositions, all of which are contained on a record currently being distributed by the producer/sponsor. None of the compositions is played in its entirety and the excerpts vary from 35 seconds to I minute, 45 seconds. At the end of each excerpt the name of the composition and its composer is given. No other information is given or commenta made. The record is advertised in three formal commercial announcements totaling 3½ minutes. The entire 15-minute program is commercial. See KCOP-TV, Inc., cited in the footnote, above

Example 3. An association of dealers in lawn and garden supplies sponsors a program on gardening and lawn care. Throughout the program there are both formal commercials and informal plugs for various fertilizers, potting soils, pesticides, and implements all of which are sold by association members. The dealers' association and the dealers themselves are also plugged. During demonstrations of gardening or lawn care techniques, various products sold by the dealers are used, promoted, and prominently displayed. The program is entirely commercial.

In the past, the broadcast of such programs has resulted in issuance of letters of admonition and/or relatively small forfeitures based on the logging violation aspect of the cases. However, the Commission continues to receive evidence that some stations still are broadcasting programs which, because of the interweaving of "entertainment" or "informational" content with promotion of the advertisers' products, are programlength commercials.

This constitutes a reminder that the Commission considers the broadcast of such programs to involve a serious dereliction of duty on the part of the licensee, and a notice to all licensees that the Commission intends in the future to consider imposition of sanctions which it believes will be more effective in bringing about a discontinuance of the practice.

Action by the Commission February 21, 1973.\*

FEDERAL COMMUNICATIONS
COMMISSION,

[SEAL] BEN F. WAPLE,

Secretary.

[FR Doc.73-3744 Filed 2-27-73;8:45 am]

<sup>&</sup>lt;sup>2</sup> Commissioners Burch (Chairman), Robert E. Lee, Johnson, Reid, Wiley and Hooks, with Commissioner H. Rex Lee concurring in the result.

## FEDERAL RESERVE SYSTEM FIRST INTERNATIONAL BANCSHARES, INC.

#### Acquisition of Bank

Pirst International Bancshares, Inc., Dallas, Tex., has applied for the Board's approval under section 3(a)(3) of the Bank Holding Company Act (12 U.S.C. 1842(a) (3)) to acquire 100 percent of the voting shares (less directors' qualifying shares) of the successor by merger to Arlington Bank & Trust, Arlington, Tex. The factors that are considered in acting on the application are set forth in section 3(c) of the Act (12 U.S.C. 1842(c)).

The application may be inspected at the office of the Board of Governors or at the Federal Reserve Bank of Dallas, Any person wishing to comment on the application should submit his views in writing to the Secretary, Board of Governors of the Federal Reserve System, Washington, D.C. 20551, to be received not later than March 20, 1973.

Board of Governors of the Federal Reserve System, February 21, 1973.

MICHAEL A. GREENSPAN. Assistant Secretary of the Board.

[PB Doc.73-3726 Filed 2-27-73;8:45 am]

## FLORIDA BANCORP, INC. Acquisition of Bank

Florida Bancorp, Inc., Pompano Beach, Ma, has applied for the Board's approval under section 3(a) (3) of the Bank Holding Company Act (12 U.S.C. 1842(a)(3)) to acquire 90 percent or more of the voting shares of Lighthouse Point Bank, Lighthouse Point, Fla. The factors that are considered in acting on the application are set forth in section 3(c) of the Act (12 U.S.C. 1842(c)).

The application may be inspected at the office of the Board of Governors or at the Federal Reserve Bank of Atlanta, Any person wishing to comment on the application should submit his views in writing to the Secretary, Board of Goverhors of the Federal Reserve System, Washington, D.C. 20551, to be received not later than March 20, 1973.

Board of Governors of the Federal Reserve System, February 21, 1973.

MICHAEL A. GREENSPAN, Assistant Secretary of the Board.

[FR Doc.73-3725 Filed 2-27-73;8:45 am]

## NATIONAL AERONAUTICS AND SPACE ADMINISTRATION

[Notice 73-15]

#### NASA LIFE SCIENCES COMMITTEE

#### Notice of Meeting

A meeting of the NASA Life Sciences Committee will be held on March 12, 13, 1973, at the Headquarters of the National Aeronautics and Space Administration, Washington, D.C. 20546. The meeting will be held in Room 425 of the Federal Office Building 10B, NASA Headquarters, 600 Independence Avenue SW., Washington, DC. The meeting is open and members of the public will be admitted on a first-come, first-served basis up to the seating capacity of the room which is 70 persons.

The committee is meeting for the purpose of advising NASA regarding content and emphasis of its Life Sciences programs.

The NASA Life Sciences Committee serves in an advisory capacity only. In this capacity, it is concerned with man in relation to space and habitation, exobiology, with other life forms, and including: Physiology, behavior, clinical aerospace medicine, microbiology, radiobiology, biochemistry, nutrition, and food technology, biology of gravity and rhythms, ecology, and biotechnology. The current Chairman is Dr. Shields Warren.

The following agenda is proposed for the meeting on March 12, 13, 1973. For further information, please contact Dr. Stanley C. White, Area Code 202- 1:30 p.m ... NASA Director for Life Sci-755-2350.

MARCH 12, 1973

Time.

Topic

9 a.m .... Administrative. (Purpose: This period is provided to permit the Chairman to complete actions on the minutes of the previous meeting, to discuss NASA actions taken on previous committee recommendations, to present his plan for the work for this meeting and for the future.)

Time

Topic

9:20 a.m .... Subcommittee Reports-Planetary Quarantine Review. (Purpose: A subcommittee of the LSC has reviewed the data base developed through ground based experimentation, and evolving plans for sterilizing the Viking spacecraft. A report on these findings and recommendations will review of the scientific research and technology program currently planned by NASA. The LSC plan and assignments for accomplishing this activity will be discussed.) be presented.) Ecology Pro-

gram Review Planning. (Purpose: The LSC and the

Applications Committee are planning to undertaken a 9:45 s.m ... Apollo 17 Results and Apollo Program Summary. (Purpose: A summary of the Life Sciences related results of the Apollo 17 mission will be discussed. This will be followed by a discussion of a summary of the Life Sciences findings which have been recorded during the total Apollo Flight

Program.)

10:30 a.m ... Skylab Status Report. (Purpose: To obtain LSC comments concerning the results of the Skylab Medical Experiments Altitude Test and their implication for the Skylab flight operations and the readiness of the Life Sciences experiments and the medical operations plan for flight.)

ences Review of Current Life Sciences Program Status. (Purpose: The NASA Director for Life Sciences will inform the LSC on the agency Life Sciences organization, personnel, budgetary and supporting research program status for the remainder of FY 73 and the forecast for FY 74. This data will be used as background for developing future LSC recommendations.)

Topic Time Russian Life Sciences Data 2:30 p.m .--Exchange. (Purpose: The LSC will be provided a re-port on the results of the recent exchange of data by US/USSR Working Group, Space Biology and Medicine. This discussion will provide background for future LSC recommendations for NASA Life Sciences

programs,) 2:45 p.m ... Life Sciences Committee Recommendations for Developing Standards to be used during Experiments which Involve Human Test Subjects. (Purpose: The NASA seeks the assistance of the LSC in establishing appropriate standards for the use and protection of humans who are being used as test subjects in biological and behavioral research. This discussion will outline the problem and summarize the assistance being sought from the committee on this

3 p.m ..... Life Sciences Planning for the Shuttle Program. (Purpose: Life Sciences activities that are now underway as preparation for Life Sciences flight payloads and for the development of criteria for selecting nonastronaut crewmen will be discussed. This discussion is planned as background material as preparation for obtaining future LSC recommendations on this area.)

3:45 p.m ... Viking Biological Payload Status. (Purpose: A progress report on the development and testing of the three life detection experiments will be provided for the committee. The LSC Subcommittee for this area will plan its next proposed periodic review of this area as a result of this discussion.)

Discussion of Material Pre-4 p.m .... sented During the Day.

MARCH 13, 1973

Advanced Development Pro-9 a.m.\_\_\_\_ grams for Environmental and Life Support Systems, (Purpose: To discuss the scope and progress in this NASA supporting research and technology program in advanced life support. This is presented as background for future LSC study of this

9:30 a.m ... NASA Life Sciences Thrusts for the 80's. (Purpose: To discuss with the committee the thrusts in research development and flight programs which have been proposed by the Chairman of the LSC to NASA management through the Space Program Advisory Council.) Time

Topic Life Detection Efforts which 10:15 a.m ... should follow Viking '76. (Purpose: NASA is seeking scientific and technical recommendations for future research thrusts for this area. The Planetary Biology Program staff will outline the work being requested of the committee.)

Discussion of Material and Initial Thoughts on Rec-11:00 a.m .\_\_ ommendations by the Com-

> HOMER E. NEWELL, ssociate Administrator, Na-tional Aeronautics and Space Associate Administration.

FEBRUARY 22, 1973. [FR Doc.73-3684 Filed 2-27-73;8:45 am]

[Notice 73-16]

#### SPACE SCIENCE AND APPLICATIONS STEERING COMMITTEE

Establishment of Ad Hoc Subcommittee for Evaluation of Pioneer Venus Flight **Experiment Proposals** 

Pursuant to section 9(a)(2) of the Federal Advisory Committee Act (Public Law 92-463), and after consultation with the Office of Management and Budget, I have determined that the establishment of the following advisory subcommittee is in the public interest in connection with the performance of duties imposed upon NASA by law:

Ad Hoc Subcommittee of the Space Science and Applications Steering Committee for Evaluation of Pioneer Venus Flight Experiment Proposals.

The function of this subcommittee will be to review the scientific merit of proposals which are submitted for the Pioneer Venus mission. The reason for establishing this subcommittee is to obtain expert scientific advice in connection with the timely selection of an optimum flight payload.

The Space Science and Applications Steering Committee, under which the subcommittee will operate, is a NASA internal committee, composed wholly of Government employees.

Dated: February 23, 1973.

JAMES C. FLETCHER, Administrator.

[FR Doc.73-3743 Filed 2-27-73;8:45 am]

## SECURITIES AND EXCHANGE COMMISSION

[811-1709]

CORPORATE ENTERPRISES, INC. Notice of Filing of Application for Order

FEBRUARY 21, 1973.

Notice is hereby given that Corporate Enterprises, Inc. (Applicant), 7300 Biscayne Boulevard, Miami, FL 33138, registered under the Investment Com-pany Act of 1940 (the Act), as a non-

diversified, closed-end management investment company, has filed an application for an order pursuant to section 8(f) of the Act declaring that Applicant has ceased to be an investment company as defined in the Act. All interested persons are referred to the application on file with the Commission for a statement of the representations made therein. which are summarized below.

Applicant registered under the Act in November 1968, subsequent to the sale of its business operations. Since July 1970, Applicant has, through acquisition of three wholly owned subsidiaries, concentrated its investments in real estate. Applicant is also presently engaged in the development of a business which provides financial services to small businesses and unions through the operations of Interservices, Inc., another wholly owned subsidiary of applicant.

On December 31, 1970, stockholders of Applicant holding a majority of applicant's voting stock voted in favor of a resolution that Applicant change the nature of its operations and cease to be an investment company. As of December 1, 1972, applicant had total assets of approximately \$1,418,019, of which approximately \$1,200,000 represented the fair value of Applicant's investments in its wholly owned subsidiaries. Less than 5 percent of Applicant's total assets was invested in investment securities as of that date.

Applicant represents that it is not an investment company because it is not acting or holding itself out as an investment company within the meaning of the act and because it intends to continue to refrain from acting or holding itself out as an investment company.

Section 8(f) of the act provides, in pertinent part, that when the Commission, upon application, finds that a registered investment company has ceased to be an investment company, it shall so declare by order, and upon the taking effect of such order the registration of such company shall cease to be in effect

Notice is further given that any interested person may, not later than March 16, 1973, at 5:30 p.m., submit to the Commission in writing a request for a hearing on the matter accompanied by a statement as to the nature of his interest, the reason for such request, and the issues, if any, of fact or law proposed to be controverted, or he may request that he be notified if the Commission should order a hearing thereon. Any such communication should be addressed to the Secretary, Securities and Exchange Commission, Washington, D.C. 20549. A copy of such request shall be served personally or by mail (airmail if the persons being served are located more than 500 miles from the point of mailing) upon applicant at the address stated above. Proof of such service (by affidavit. or in case of any attorney at law, by certificate) shall be filed contemporaneously with the request. At any time after such date, as provided by Rule 0-5 of the rules

and regulations promulgated under the act, an order disposing of the application herein may be issued upon the basis of the information stated in said application, unless an order for hearing upon said application shall be issued upon request or upon the Commission's own motion. Persons who request a hearing, or advice ss to whether a hearing is ordered, will receive notice of further developments in the matter, including the date of the hearing (if ordered) and any post-ponements thereof.

For the Commission, by the Division of Investment Management Regulation, pursuant to delegated authority.

[SEAL]

RONALD F. HUNT, Secretary.

[FR Doc.73-3692 Filed 2-27-73;8:45 am]

[70-5114]

#### DELMARVA POWER & LIGHT CO.

Notice of Post-Effective Amendment Regarding Issue and Sale of Notes

FEBRUARY 21, 1973.

Notice is hereby given that Delmarva Power & Light Co. (Delmarva) 800 King Street, Wilmington, DE 19899, a registered holding company, has filed with his Commission a second post-effective amendment to its application in this proceeding pursuant to sections 6 and 7 of the act and Rule 50(a) (5) promulgated thereunder as applicable to the proposed transactions. All interested persons are referred to the application, as so amended, which is summarized below, for a complete statement of the proposed transactions.

By order of the Commission dated December 28, 1971 (Holding Company Act Release No. 17412) Delmarva was authorized to issue and sell, through December 31, 1973, unsecured short-term notes to banks and to a dealer in commercial paper up to an aggregate maximum amount of \$40 million at any one time outstanding. By its present posteffective amendment in this proceeding, Delmarva requests that the authorization in respect of such unsecured notes be increased to a maximum of \$56 million at any one time outstanding, and that the period of the related transactions be extended to July 31, 1974. The proposed aggregate borrowings of \$56 million will be used to finance part of Delmarva's construction program for 1973 and 1974, estimated to aggregate approximately \$200 million.

The notes to be issued to banks will aggregate not in excess of \$16,500,000 outstanding at any one time, and will mature not more than 180 days from the date of issue and in any event not later than July 31, 1974. The bank notes will bear interest at the prime commercial bank rate, in effect as of the dates the notes are executed and will be subject to prepayment at any time without penalty except that the notes may not be prepaid in whole or in part from the proceeds of any subsequent bank loan at a lower rate of interest. The company has

maintained balances with these banks averaging approximately \$2 million or 12 percent of its maximum authorized borrowings. If such balances were maintained solely to satisfy compensating balance requirements, the effective interest cost on such loans, assuming a 6 percent prime rate, would be 6.7 percent. The proposed borrowings will be effected from among the banks set forth below, in the maximum amounts indicated for each.

\_\_\_\_\_ 16, 500, 000

Delmarva also proposes to issue and sell, from time to time not later than July 31, 1974, commercial paper in the form of short-term promissory notes to a dealer in commercial paper, A. G. Becker & Co., Inc. (dealer), of up to \$56 million face amount to be outstanding at one time. The total amount of commercial paper and bank loans outstanding at any one time will not exceed \$56 million. The commercial paper notes will be of varying maturities, with no

such notes maturing more than 270 days after the date of issue and in any event not later than July 31, 1974. Such notes, in denominations of not less than \$50,000 and not more than \$1 million, will be issued and sold by Delmarva directly to the dealer at a discount which will not be in excess of the discount rate per annum prevailing at the date of issuance for commercial paper of comparable quality and of the particular maturity sold by issuers thereof to commercial paper dealers. The application states that no commercial paper notes will be issued having a maturity of more than 90 days, at an effective interest cost

It is stated that no commission or fee will be payable in connection with the issue and sale of the commercial paper notes. The dealer, as principal, will reoffer such notes at a discount of one-eighth of 1 percent per annum less than the prevailing discount rate to Delmarva. The notes will be reoffered, in a manner which will not constitute a public offering, to no more than 200 identified and designated customers in a list (nonpublic) prepared in advance by the dealer.

which exceeds that at which Delmarva

could borrow from banks.

Delmarva proposes to retire the bank notes and commercial paper from the net proceeds of the sale of first mortgage bonds and/or equity securities prior to August 1, 1974.

Delmarva requests exception from the competitive bidding requirements of Rule 50 for the proposed issue and sale of its commercial paper pursuant to paragraph (a)(5) thereof. Delmarva also requests authority to file certificates under Rule 24 with respect to the issue

and sale of commercial paper within 30 days after the end of each calendar quarter.

No fees or expenses are expected to be incurred by Delmarva in connection with the proposed transactions. It is stated that no State commission and no Federal commission, other than this Commission, has jurisdiction over the pro-

posed transactions.

Notice is further given that any interested person may, not later than March 19, 1973, request in writing that a hearing be held on such matter, stat-ing the nature of his interest, the reasons for such request, and the issues of fact or law raised by the application as amended by said post-effective amendment which he desires to controvert; or he may request that he be notified if the Commission should order a hearing thereon. Any such request should be addressed: Secretary, Securities and Exchange Commission, Washington, D.C. 20549. A copy of such request should be served personally or by mail (airmail if the person being served is located more than 500 miles from the point of mailing) upon the applicant at the above-stated address, and proof of service (by affidavit or, in case of an attorney at law, by certificate) should be filed with the request. At any time after said date, the application, as amended by said post-effective amendment or as it may be further amended, may be granted as provided in Rule 23 of the general rules and regulations promulgated under the Act, or the Commission may grant exemption from such rules as provided in Rules 20(a) and 100 thereof or take such other action as it may deem appropriate. Persons who request a hearing or advice as to whether a hearing is ordered will receive notice of further developments in this matter, including the date of the hearing (if ordered) and any postponements thereof.

For the Commission, by the Division of Corporate Regulation, pursuant to delegated authority,

[SEAL]

RONALD F. HUNT, Secretary.

[FR Doc.73-3593 Filed 2-27-73;8:45 am]

## SELECTIVE SERVICE SYSTEM

# RANDOM SELECTION SEQUENCE FOR INDUCTION OF REGISTRANTS

#### Notice of Lottery Drawing

By virtue of the authority vested in me by § 1631.1 of Selective Service Regulations (32 CFR 1631.1), a drawing will be conducted in the Department of Commerce Auditorium, Washington, D.C., on March 8, 1973, beginning at 10 a.m., e.s.t., to establish a random selection sequence for induction of registrants who during the calendar year 1973 have attained their 19th but not their 20th year of age.

> BYRON V. PEPITONE, Acting Director.

FEBRUARY 23, 1973.

[FR Doc.73-3706 Filed 2-27-73;8:45 am]

## VETERANS ADMINISTRATION SPECIAL MEDICAL ADVISORY GROUP Notice of Meeting

The Veterans Administration gives notice that a meeting of the Special Medical Advisory Group, authorized by section 4112(a) of title 38. United States Code, will be held at the Veterans Administration Central Office, 810 Vermont Avenue NW., Washington, DC, on March 26 and 27, 1973 at 9 a.m. The meeting will be for the purposes of reviewing various aspects of patient care, education and research activities and plans of the Department of Medicine and Surgery and the VA health care system.

The meeting will be open to the public up to the seating capacity of the conference room which is about 40 persons. Because of the limited seating capacity and the need for building security, it will be necessary for those wishing to attend to contact Mr. Edward M. Friedlander, Executive Secretary, Special Medical Advisory Group, VA Central Office (phone 202-389-5004) prior to

March 26.

Any interested person may attend, appear before, or file statements with the committee-which statements, if in written form, may be filed before or after the meeting, or, if oral, at the time and in the manner permitted by the committee.

Dated: February 20, 1973.

By direction of the Administrator.

RUFUS H. WILSON. Associate Deputy Administrator.

[FR Doc.73-3709 Filed 2-27-73;8:45 am]

#### VA ACTUARIAL ADVISORY COMMITTEE Notice of Continuation

Pursuant to the Federal Advisory Committee Act (Public Law 92-463), the Veterans Administration has determined that the continuation of the VA Actuarial Advisory Committee is in the public interest in connection with the performance of duties imposed on the Veterans Administration by law.

Signed at Washington, D.C., this 19th day of February 1973.

I SEAL !

DONALD E. JOHNSON. Administrator.

[PR Doc.73-3714 Filed 2-27-73;8:45 am]

#### INTERSTATE COMMERCE COMMISSION

[Notice 187]

### ASSIGNMENT OF HEARINGS

FEBRUARY 23, 1973.

Cases assigned for hearing, postponement, cancellation or oral argument appear below and will be published only once. This list contains prospective assignments only and does not include cases previously assigned hearing dates. The hearings will be on the issues as presently reflected in the official docket of the Commission. An attempt will be

made to publish notices of cancellation of hearings as promptly as possible, but interested parties should take appropriate steps to insure that they are notified of cancellation or postponements of hearings in which they are interested. No amendments will be entertained after the date of this publication.

FD 27078, Carolina & Northwestern Railway Co.—Merger—Norfolk Southern Railway Co. and Southern Railway Co. Control, FD 27079, Carolina & Northwestern Railway Co. and Southern Railway Co. Securities, now being assigned April 2, 1973, at the offices of the Interstate Commerce Com-mission, Washington, D.C.

mission, Washington, D.C.
FD 27222, George P. Baker, Richard C. Bond,
Jervis Langdon, Jr., and Willard Wirtz,
trustees of the property of Penn Central
Transportation Co., debtor, discontinuance
trains Nos. 431 and 432 between Boston and Worcester, Mass., and FD 27218, George P. Baker, Richard C. Bond, Jervis Langdon, Jr., and Willard Wirtz, trustees of the property of Penn Central Transportation Co., debtor, discontinuance trains Nos. 441, 442, 449, and 490 between Boston and Framingham, Mass., now assigned March 26, 1973, at Boston, Mass., will be held on the fifth floor, 150 Causeway Street.

FD 27222, George P. Baker, Richard C. Bond, Jervis Langdon, Jr., and Willard Wirtz, trustees of the property of Penn Central Transportation Co., debtor, discontinuance trains Nos. 431 and 432 between Boston and Worcester, Mass., and FD 27218, George P. Baker, Richard C. Bond, Jervis Langdon, Jr., and Willard Wirtz, trustees of the property of Penn Central Transportation Co., debtor, discontinuance trains Nos. 441, 442, 449, and 490 between Boston and Framingham, Mass., now assigned March 28, 1973, at Framingham, Mass., will be held at the Middlesex district court, and March 29, 1973, at Worcester, Mass., will be held in court room, fifth floor, Federal Building and U.S. Post Office.

MC 134847 Sub 3, Bessette Transport, Inc.-Extension—Bedford Slate, now assigned March 19, 1973, at Boston, Mass., will be held in room 1112, John Fitzgerald Ken-

nedy Building.

MC 136343 Sub 3, Milton Transportation, Inc., now assigned March 20, 1973, at Bos ton, Mass., will be held in room 1112, John Fitzgerald Kennedy Building.

MC-71043 Sub 7, La Porte Transit Co., Inc., now assigned April 9, 1973, will be held in room 204A Everett McKinley Dirksen Building, 219 South Dearborn Street, Chicago, IL

MC-61592 Sub 280, Jenkins Truck Line, Inc., now assigned April 2, 1973, MC-123048 Sub 230, Diamond Transportation System, Inc., now assigned April 3, 1973, MC-61231 Sub 68. Ace Lines, Inc., now assigned April 4, 1973, will be held in room 1086A Everett McKinley Dirksen Building, 219 South Dearborn Street, Chicago, IL.

MC-F-11651, La Porte Transit Co., Inc.-Purchase—Cooper Cartage, now assigned April 9, 1973, will be held in room 204A Everett McKinley Dirksen Building, 219 South Dearborn Street, Chicago, IL.

MC 30032 Sub 3, Houdek Motor Service, Inc., now being assigned April 2, 1973 (1 week), at Chicago, Ill., in a hearing room to be later designated.

AB-5 Sub 78, George P. Baker, Richard C. Bond, Jervis Langdon, Jr., and Willard Wirtz, trustees of the property of Penn Central Transportation Co., debtor, aban-donment between Mathews and Muncle, Grant, and Delaware Counties, Ind., now assigned March 22, 1973, at Muncie, Ind., will be held in Board of Works Room, second floor, City Hall.

MC 71459 Sub 30, O. N. C. Freight Systems, now being assigned April 10, 1973 (3 days), at Salt Lake City, Utah, in a hearing room to be later designated.

MC 123407 Sub 108, Sawyer Transport, Inc. now assigned March 19, 1973, at Chicago, will be held in room 865, Everett Mc-Kinley Dirksen Building, 219 South Dear-born Street, Instead of Tax Court Room 1743.

MC 105566 Sub 80, Sam Tanksley Trucking, Inc., now assigned March 20, 1973, at Chicago, Ill., will be held in room 865, Everett McKinley Dirksen Building, 219 South 219 South Dearborn Street, instead of the tax court room.

[SEAL]

ROBERT L. OSWALD, Secretary.

[FR Doc. 73-3733 Filed 2-27-73;8:45 am]

#### FOURTH SECTION APPLICATIONS FOR RELIEF

FEBRUARY 23, 1973.

An application, as summarized below, has been filed requesting relief from the requirements of section 4 of the Interstate Commerce Act to permit common carriers named or described in the application to maintain higher rates and charges at intermediate points than those sought to be established at more distant points.

Protests to the granting of an application must be prepared in accordance with Rule 1100.40 of the General Rules of Practice (49 CFR 1100.40) and filed on

or before March 15, 1973.

FSA No. 42630-Beet or cane sugar from and to points in western trunk line territory. Filed by Southwestern Freight Bureau, agent (No. B-382), for interested rail carriers. Rates on sugar, beet or cane, in carloads, in bulk, in covered hopper cars, as described in the application, from points in Colorado, Idaho, Kansas, Nebraska, Utah, and Wyoming, to points in Texas; also returned shipments in the reverse direction.

Grounds for relief-Market competition and rate relationship.

Tariff-Supplement 33 to Southwestern Freight Bureau, agent, tariff ICC 4815. Rates are published to become effective on March 31, 1973.

FSA No. 42631-Industrial sand from Crystal City, Mo. Filed by Southwestern Freight Bureau, agent (No. B-378), for interested rail carriers. Rates on sand, industrial, in carloads, as described in the application, from Crystal City, Mo., to points in southern territory.

Grounds for relief-Market competition.

Tariff-Supplement 176 to Southwestern Freight Bureau, agent, tariff ICC 4797. Rates are published to become effective on April 1, 1973.

FSA No. 42632-Sand to Austinburg. Ohio. Filed by Southwestern Freight Bureau, agent, (No. B-383), for interested rail carriers. Rates on sand, NOIBN, in carloads, as described in the application, from Klondike, Ludwig, and Pacific, Missouri, to Austinburg, Ohio.

Grounds for relief-Market competitions, modified short-line distance formula and grouping.

Tariff—Supplement 176 to Southwestern Freight Bureau, agent, tariff ICC 4797. Rates are published to become effective on April 1, 1973.

By the Commission.

[SEAL]

ROBERT L. OSWALD, Secretary.

[FR Doc.73-3734 Filed 2-27-73;8:45 am]

#### [Notice 7]

#### MOTOR CARRIER ALTERNATE ROUTE DEVIATION NOTICES

FEBRUARY 23, 1973.

The following letter-notices of proposals (except as otherwise specifically noted, each applicant states that there will be no significant effect on the quality of the human environment resulting from approval of its application), to operate over deviation routes for operating convenience only have been filed with the Interstate Commerce Commission under the Commission's Revised Deviation Rules—Motor Carriers of Property, 1969 (49 CFR 1042.4(d) (11)) and notice thereof to all interested persons is hereby given as provided in such rules (49 CFR 1042.4(d) (11)).

Protests against the use of any proposed deviation route herein described may be filed with the Interstate Commerce Commission in the manner and form provided in such rules (49 CFR 1042.4(d)(12)) at any time, but will not operate to stay commencement of the proposed operations unless filed on or

before March 30, 1973.

Successively filed letter-notices of the same carrier under the Commission's Revised Deviation Rules—Motor Carriers of Property, 1969, will be numbered consecutively for convenience in identification and protests, if any, should refer to such letter-notices by number.

#### MOTOR CARRIERS OF PROPERTY

No. MC-13235 (Deviation No. 1), CEN-TRALIA CARTAGE CO., 650 West Nolema Street, Centralia, IL 62801, filed January 5, 1973. Carrier's representative; Charles W. Singer, 2440 East Commercial Boulevard, Fort Lauderdale, FL 33308. Carrier proposes to operate as a common carrier, by motor vehicle, of general commodities, with certain exceptions, over deviation routes as follows: (1) From Marion, Ill., over Illinois Highway 13 to junction U.S. Highway 45, thence over U.S. Highway 45 to junction Illinois Highway 141, thence over Illinois Highway 141 to the Illinois-Indiana State line, thence over Indiana Highway 62 to Evansville, Ind., (2) from Evansville, Ind., over U.S. Highway 41 to junction U.S. Highway 50, thence over U.S. Highway 50, thence over U.S. Highway 50 to Lawrenceville, Ill., (3) from Mount Carmel, Ill., over Illinois Highway 15 to the Illinois-Indiana State line, thence over Indiana Highway 64 to junction U.S. Highway 41, thence over U.S. Highway 41 to Evansville, Ind., (4) from Mount Carmel, Ill., over Illinois Highway 15 to the Illinois-Indiana State line, thence

over Indiana Highway 64 to junction Indiana Highway 65, thence over Indiana Highway 65 to junction U.S. Highway 460, (5) from Mount Vernon, Ill., over Illinois Highway 148 to junction Illinois Highway 13, (6) from New Minden, Ill., over Illinois Highway 177 to junction U.S. Highway 51.

(7) From Carlyle, Ill., over Illinois Highway 127 to junction Interstate Highway 55 (also U.S. Highway 66), (8) from junction Illinois Highways 160 and 177 over Illinois Highway 160 to junction U.S. Highway 50, (9) from Fayetteville, Ill., over Illinois Highway 4 to Lebanon, Ill., (10) from Gordon, Ill., over Illinois Highway 33 to junction Illinois Highway 130, (11) from Greenup, Ill., over Illinois Highway 130 to Urbana, Ill., and (12) from junction U.S. Highway 40 and Illinois Highway 49 over U.S. Highway 40 to junction Illinois Highway 1, and return over the same routes, for operating convenience only. The notice indicates that the carrier is presently authorized to transport the same commodities, over pertinent service routes as follows: (1) From Marion, Ill., over Illinois Highway 37 to Benton, Ill., thence over Illinois Highway 14 to junction U.S. Highway 460, thence over U.S. Highway 460 to Evansville, Ind., (2) from Evansville, Ind., over U.S. Highway 460 to junction Illinois Highway 1, thence over Illinois Highway 1 to Lawrenceville, Ill., (3) from Mount Carmel, Ill., over Illinois Highway 1 to junction U.S. Highway 460, thence over U.S. Highway 460 to Evansville, Ind., (4) from Mount Carmel, Ill., over Illinois Highway 1 to junction U.S. Highway 460, thence over U.S. Highway 460 to junction Indiana Highway 65, (5) from Mount Vernon, Ill., over Illinois Highway 37 to junction Illinois Highway 13, thence over Illinois Highway 13 to junction Illinois Highway

(6) From New Minden, Ill., over Illinois Highway 127 to junction Illinois Highway 15, thence over Illinois Highway 15 to junction U.S. Highway 51, thence over U.S. Highway 51 to junction Illinois Highway 177, (7) from Carlyle, Ill., over U.S. Highway 50 to junction Interstate Highway 55 (also U.S. Highway 66), thence over Interstate Highway 55 to junction Illinois Highway 127, (8) from junction Illinois Highways 160 and 177 over Illinois Highway 177-to junction Illinois Highway 13, thence over Illinois Highway 13 to junction U.S. Highway 50, thence over U.S. Highway 50 to junction Illinois Highway 160, (9) from Fayetteville, Ill., over Illinois Highway 15 to junction U.S. Highway 50, thence over U.S. Highway 50 to Lebanon, Ill., (10) from Gordon, Ill., over Illinois Highway 1 to Lawrenceville, Ill., thence over U.S. Highway 50 to junction Illinois Highway 130, thence over Illinois Highway 130 to junction Illinois Highway 33, (11) Greenup, Ill., over Illinois Highway 130 to junction Illinois Highway 33, thence over Illinois Highway 33 to junction U.S. Highway 45, thence over U.S. Highway 45 to Urbana, Ill., and (12) from junction Illinois Highway 49 and U.S. Highway 40

over U.S. Highway 40 to junction Illinois Highway 130, thence over Illinois Highway 130 to junction U.S. Highway 50, thence over U.S. Highway 50 to junction Illinois Highway 1, thence over Illinois Highway 1 to junction U.S. Highway 40, and return over the same routes.

By the Commission.

[SEAL]

ROBERT L. OSWALD, Secretary.

[FR Doc.73-3740 Filed 2-27-73;8:45 am]

#### [Notice 16]

# MOTOR CARRIER APPLICATIONS AND CERTAIN OTHER PROCEEDINGS

FEBRUARY 23, 1973.

The following publications' are governed by the new Special Rule 1.247 of the Commission's rules of practice, published in the Federal Register, issue of December 3, 1963, which became effective January 1, 1964.

The publications hereinafter set forth reflect the scope of the applications as filed by applicant, and may include descriptions, restrictions, or limitations which are not in a form acceptable to the Commission. Authority which ultimately may be granted as a result of the applications here noticed will not necessarily reflect the phraseology set forth in the application as filed, but also will eliminate any restrictions which are not acceptable to the Commission.

#### MOTOR CARRIERS OF PROPERTY

APPLICATION FOR CERTIFICATE OR PERMIT WHICH ARE TO BE PROCESSED CONCURRENTLY WITH APPLICATION UNDER SECTION 5 GOVERNED BY SPECIAL RULE 240 TO THE EXTENT APPLICABLE

No. MC 34975 (Sub-No. 6), filed February 5, 1973. Applicant: TREDWAYS EXPRESS, INC., 512 Myrtle Avenue, Boonton, NJ 07005. Applicant's representative: William J. Augello, 120 Main Street, Huntington, NY 11743. Authority sought to operate as a common carrier, by motor vehicle, over irregular routes, transporting: General commodities (except those of unusual value, classes A and B explosives, household goods as defined by the Commission, commodities in bulk, and those requiring special equipment) between New York, and points in Nassau and Suffolk Counties, N.Y. Note: Applicant states that the requested authority can be tacked with its existing authority to serve various points in New York, New Jersey, and Pennsylvania. Common control may be involved. This application is a matter directly related to MC-F 11794 published in the Federal Register on February 14, 1973. If a hearing is deemed necessary, applicant requests it be held at New York, N.Y.

<sup>&</sup>lt;sup>3</sup> Except as otherwise specifically noted, each applicant (on applications filed after Mar. 27, 1972) states that there will be no significant effect on the quality of the human environment resulting from approval of its application.

APPLICATIONS UNDER SECTIONS 5 AND

The following applications are governed by the Interstate Commerce Commission's special rules governing notice of filing of applications by motor carriers of property or passengers under sections 5(a) and 210a(b) of the Interstate Commerce Act and certain other proceedings with respect thereto (49 CFR 1.240).

#### MOTOR CARRIERS OF PROPERTY

No. MC-F-11797. Authority sought for purchase by TRUCK TRANSPORT, IN-CORPORATED, 1931 North Geyer Road, St. Louis, MO 63131, of the operating rights of ROBERT BERNARD SCHILLI. TRUSTEE UNDER THE LAST WILL OF BERNARD RAYMOND SCHILLI DECEASED, doing business as SCHILLI TRANSPORTATION, 230 St. Clair Avenue, East St. Louis, IL 62201, and for acquisition by ROBERT B. SCHILLI, also of St. Louis, Mo. 63131, of control of such rights through the purchase. Applicants' representative: Jerry R. Ferris, of the immediately above-mentioned ad-dress. Operating rights sought to be transferred: Clay products and joint materials, as a common carrier over irregular routes, from St. Louis, Mo., to points in Alabama, Arkansas, Florida, Georgia, Illinois, Indiana, Iowa, Kentucky, Louisiana, Michigan, Minnesota, Mississippi (except Blue Mountain and Ripley), Nebraska, North Carolina, Ohio, Oklahoma, South Carolina, and Tennessee, with the transportation of clay products and joint materials on return movement; corrugated fiberboard boxes and interior parts, and corrugated pulpboard sheets, from Fenton, Mo., to certain specified points in Illinois, Arkansas, Oklahoma, Kansas, from Evansville, Ind., to Fenton, Mo.; clay, except in bulk, from points in Georgia (except Decatur, Grady, Thomas, Mitchell, and Colquitt Counties), and South Carolina, to points in Illinois (except Chicago Heights and points in the Chicago commercial zone as defined by the Commission); dry ammonium nitrate, in bulk, from the plantsite of the U.S. Powder Co., a division of Commercial Solvents Corp., at or near Ordill, Ill., to points in Arkansas, Indiana, Kansas, Kentucky, Ohio, Tennessee, and points in that part of Missouri on and south of Interstate Highway 70 (except the St. Louis commercial zone as defined by the Commission); manufactured dry fertilizers, from the shipping facilities of Monsanto Co., located with 5 miles of Crab Orchard Arsenal, at Ordill, Ill., to points in Arkansas, Indiana, Kansas, Kentucky, Michigan, Ohio, Tennessee, Wisconsin, and points in that part of Missouri on and south of Interstate Highway 70 (except the St. Louis commercial zone as defined by the Commission), from Cairo and Mounds, Ill., to points in Arkansas, Indiana, Iowa, Kansas, Kentucky, Michigan, Minnesota, Missouri, Ohio, Tennessee, and Wisconsin, from the shipping facilities of Monsanto Co.

and Mounds, Ill., to points in Arkansas, Indiana, Kansas, Kentucky, Michigan, Minnesota, Ohio, Tennessee, Wisconsin, and points in that part of Missouri, on and south of Interstate Highway 70 (except the St. Louis commercial zone as defined by the Commission); ammonium nitrate, in bulk, from the shipping facilities of Phillips Petroleum Co., located at Ordill, Ill., and points within 5 miles thereof, to points in Arkansas, Illinois, Indiana, Kentucky, Ohio, Tennessee, and points in that part of Missouri on and south of Interstate Highway 70 (except the St. Louis commercial zone as defined by the Commission); nitro-carbonitrate, from the plantsite of Monsanto Co., near Midland, Ind., to the plantsite of Monsanto Co., near Central City, Ky., from the plantsite of Monsanto Co., near Pyatts, Ill., to points in Indiana, Kentucky, and Missouri, from Central City, Ky., to points in Illinois, Indiana, and Missouri, from from Central City, Ky., to points in Lee, Wise, Buchanan, Dickenson, and Scott Counties, Va., and points in Tennessee. Vendee is authorized to operate as a common carrier in all of the States in the United States. Application has not been filed for temporary authority under section 210a(b).

No. MC-F-11798. Authority sought for purchase by H & W MOTOR EXPRESS COMPANY, 3000 Elm Street, Dubuque, IA 52001, of the operating rights of JOHN SCACHITTI, doing business as J&S CARTAGE COMPANY, 1916 South California Avenue, Chicago, IL 60608, and for acquisition by MARIE C. HAAS, 915 Victoria Place, Dubuque, IA 52001, and CYRIL H. WISSEL, 1849 Plymouth Road, Dubuque, IA 52001, of control of such rights through the purchase. Applicant's attorney: Carl L. Steiner, 39 South La Salle Street, Chicago, IL 60603. Operating rights sought to be transferred: Under a certificate of registration, in Docket No. MC-97218 (Sub-No. 1), covering the transportation of general commodities, as a common carrier, in interstate commerce, within the State of Illinois. Vendee is authorized to operate as a common carrier in Iowa, Illinois, Indiana, Minnesota, Missouri, and Wisconsin. Application has not been filed for temporary authority under section 210a(b). Note: MC-69224 (Sub-No. 40), is a matter directly related.

No. MC-F-11799. Authority sought for purchase by BEVERAGE TRANSPORT, INC., Post Office Box 88, East Bloomfield, NY 14443, of the operating rights of ROCHESTER CARTING COMPANY, 401 Pixley Road, Rochester, NY 14624, and for acquisition by JAMES L. FITZ-GERALD, also of East Bloomfield, N.Y. 14443, of control of such rights through the purchase. Applicant's attorney: S. Michael Richards, 44 North Avenue, Webster, NY 14580. Operating rights sought to be transferred: General commodities, excepting among others, classes A and B explosives, household goods and commodities in bulk, as a common carrier, over irregular routes, between points in Rochester, N.Y., between Rochester, and Commercial Solvents Corp., at Cairo N.Y., on the one hand, and, on the other,

points and places in Monroe County, N.Y. Vendee is authorized to operate as a common carrier in New Jersey, New York, New Hampshire, Maine, Massachusetts, Michigan, Connecticut, Ohio, Indiana, Pennsylvania, Rhode Island, and Vermont. Application has not been filed for temporary authority under section 210a(b).

No. MC-F-11800. Authority sought for purchase by GLENN H. BOWER, South Hills, Lewistown, Pa. 17044, of the operating rights of WILLIAM F. JONES, Rural Delivery No. 1, Stevens, Pa. 17578. Applicant's attorney: John M. Musselman, 410 North Third Street, Post Office Box 1146, Harrisburg, PA 17108. Operating rights sought to be transferred: Fresh and frozen meats, as a contract carrier over irregular routes, from Scottsbluff, Nebr., Denison and Sioux City, Iowa, and Rockport, Mo., to Philadelphia, Pa., with restriction; from points in Iowa (except Denison, Sioux City, and Dubuque), Kansas, Missouri (except Rockport), Nebraska (except Scotts-bluff), and South Dakota, to Philadelphia, Pa. Vendee is authorized to operate as a common carrier in Pennsylvania, Connecticut, Delaware, Illinois, Indiana, Kentucky, Maine, Maryland, Massachusetts, Michigan, New Hampshire, New Jersey, New York, Ohio, Rhode Island, Vermont, Virginia, West Virginia, Wis-consin, District of Columbia, Alabama, Florida, Georgia, Louisiana, North Carolina, South Carolina, Texas, Mississippi, and Tennessee, and as a contract carrier in Maryland, New Jersey, New York, and Pennsylvania. Application has not been filed for temporary authority under section 210a(b).

No. MC-F-11801. Authority sought for purchase by INTERSTATE DRESS CARRIERS, INC., 247 West 35th Street, New York, NY 10001, of a portion of the operating rights of GILBERT CARRIER CORP., 1 Gilbert Drive, Secaucus, NJ 07094, and for acquisition by JACK LIEBERMAN and ROBERT GIDDENS, both of 247 West 35th Street, New York, NY 10001, of control of such rights through the purchase. Applicant's attorney: Herbert Burstein, One World Trade Center, New York, N.Y. 10048. Operating rights sought to be transferred: Ladies' wearing apparel, and, materials and machinery used in the manufacture thereof, as a common carrier over irregular routes, between Newark, N.J., on the one hand, and, on the other, Cobleskill and Frankfort, N.Y., between Jersey City, N.J., on the one hand, and, on the other, Oneonta, Hudson Falls, Little Falls, and Wappingers Falls, N.Y., between Amsterdam, Cobleskill, Frank-fort, Glens Falls, Herkimer, Albany, and Little Falls, N.Y., on the one hand, and, on the other, New York, N.Y., between Cobleskill, Kingston, Frankfort, and St. Johnsville, N.Y., on the one hand, and, on the other, Jersey City, N.J., between Union City, N.J., on the one hand, and, on the other, Hoosick Falls, Fort Edward, Hudson and Poughkeepsie, N.Y., between Newark and Paterson, N.J., on the one hand, and, on the other, Ossining, N.Y.,

between Paterson, N.J., on the one hand, and, on the other, Cobleskill and Frankfort, N.Y., between Poughkeepsie, N.Y., and Rutland, Vt., on the one hand, and, on the other, Jersey City, N.J.; materials used in the manufacture of ladies' wearing apparel, from New York, N.Y., to Utica, Hudson Falls and Troy, N.Y., from Union City, N.J., to Chatham, N.Y., from Pittsfield, Mass., to Little Falls, Peekskill, Cohoes, Yonkers, Port Chester, Tucka-hoe, and New York, N.Y.; ladies' wearing apparel, on hangers, between Pittsfield, Mass., on the one hand, and, on the other, Little Falls, Peekskill, Cohoes, Yonkers, Port Chester, and Tuckahoe, NY, between New York, NY, on the one hand, and, on the other, Utica, Hudson Falls, and Troy, N.Y., between Union City, N.J., on the one hand, and, on the other, Chatham, N.Y., from Poultney, Vt., and Cohoes, N.Y., to New York, N.Y., from Oneonta, N.Y., to West New York, N.J., from Pittsfield, Mass., to New York, N.Y., from Kingston and St. Johnsville, N.Y., to New York, N.Y.; ladies wearing apparel, from Poughkeepsie, N.Y., to New Brunswick, N.J., from Troy, N.Y., to Jersey City, N.J.; materials and supplies used in the manufacture of ladies' wearing apparel, from New York, N.Y., to Poultney, Vt., and Cohoes, N.Y., from New York, N.Y., to Kingston and St. Johnsville, N.Y., from West New York, N.J., to Oneonta, N.Y., between Jersey City, N.J., on the one hand, and, on the other, Troy, N.Y., from New Brunswick, N.J., to Poughkeepsie, N.Y.; ladies' and children's wearing apparel, on hangers, and the materials used in the manufacture thereof. between Pittsfield, Mass. and Burlington, Vt., between New York, N.Y., on the one hand, and, on the other, points in Addison, Caledonia, Chittendon, Franklin, Lamoille, Rutland (except Poultney, Vt.), and Washington Counties, Vt.; ladies' and children's wearing apparel, on hangers, from New York, N.Y., to Pittsfield, Mass.; ladies' and children's wearing apparel and, materials used in the manufacture thereof, between Cooperstown, N.Y., and West New York, N.J. Vendee is authorized to operate as a common carrier in Maryland, New Jersey, New York, Pennsylvania, Tennessee, Virginia, and West Virginia. Application has been filed for temporary authority under section 210a(b).

SEABOARD COAST LINE RAILROAD COMPANY, Post Office Box 27581, Richmond, VA 23261, Represented by RICHARD A. HOLLANDER, and LOUISVILLE AND NASHVILLE RAILROAD COMPANY, Post Office Box 1198, Louisville, KY 40201, represented by JOSEPH L. LENIHAN of the same address, hereby give notice that on the 2d day of February 1973, they filed an application under section 5(2) of the Interstate Commerce Act seeking authority to permit the Seaboard Coast Line Railroad Co. and the Louisville and Nashville Railroad Co. to re-lease and to continue to operate the properties of Georgia Railroad and Banking Co., and to control through assignment of stock

pursuant to such lease the Atlanta and West Point Railroad Co. and the Western Railway of Alabama. Approval of this application, filed in Finance Docket No. 27298 would permit continuation by applicants of operations: By the Louisville and Nashville Railroad from Atlanta, Ga., to Montgomery and Selma, Ala., and by the Seaboard Coast Line Railroad between Atlanta, Ga., and Montgomery, Ala., and between Atlanta and Augusta, Applicant Louisville and Nashville Railroad Co. presently operates lines of railroad in Alabama, Florida, Georgia, Illinois, Indiana, Kentucky, Louisiana, Mississippi, Missouri, North Carolina, Ohio, South Carolina, Tennessee, and Virginia; and the Seaboard Coast Line Railroad Co. now operates in Alabama, Florida, Georgia, North Carolina, and South Carolina. In the opinion of the applicants, approval of this application will have no significant effect on the quality of the human environment. The proceeding will be handled without public hearings unless protests are received which contain information indicating a need for such hearings. Any protests submitted shall be filed with the Commission no later than March 30, 1973.

By the Commission.

[SEAL] ROBERT L. OSWALD, Secretary.

[FR Doc.73-3739 Filed 2-27-73;8:45 am]

[Notice 217]

## MOTOR CARRIER BOARD TRANSFER PROCEEDINGS

Synopses of orders entered by the Motor Carrier Board of the Commission pursuant to sections 212(b), 206(a), 211, 312(b), and 410(g) of the Interstate Commerce Act, and rules and regulations prescribed thereunder (49 CFR Part

1132), appear below: Each application (except as otherwise specifically noted) filed after March 27, 1972, contains a statement by applicants that there will be no significant effect on the quality of the human environment resulting from approval of the application. As provided in the Commission's special rules of practice any interested person may file a petition seeking reconsideration of the following numbered proceedings on or before March 20, 1973. Pursuant to section 17(8) of the Interstate Commerce Act, the filing of such a petition will postpone the effective date of the order in that proceeding pending its disposition. The matters relied upon by petitioners must be specified in their petitions with particularity.

No. MC-FC-74095. By order of February 6, 1973, the Motor Carrier Board approved the transfer to M. T. J. Motor Lines, Inc., Revere, Mass., of Certificate No. MC-118233 (Sub-No. 1) issued October 30, 1967, to Trioli Transport, Inc., Gloucester, Mass., authorizing the transportation of bananas, from points in the New York, N.Y., commercial zone as defined by the Commission, to Boston and Ipswich, Mass. George C. O'Brien, attor-

ney, 15 Court Square, Boston, MA 02108, applicants' attorney.

No. MC-74163. By order of February 6. 1973, the Motor Carrier Board approved the transfer to John J. Boyce Transportation, Inc., Atlantic City, N.J., of Certificate No. MC-37398 issued July 25. 1968, to Morris Weinstein and Jay H. Weinstein, doing business as John J. Boyce & Son, Atlantic City, N.J., authorizing the transportation of packinghouse products and byproducts and commodities used in the display and sale thereof. between Atlantic City, N.J., and Philadelphia, Pa., serving named intermediate and off-route points. Alan Kahn, 1920 2 Penn Center Plaza, Philadelphia, Pa. 19102, applicants' attorney.

[SEAL] ROBERT L. OSWALD, Secretary.

[FR Doc.73-3738 Filed 2-27-73;8:45 am]

[Notice 21]

#### MOTOR CARRIER TEMPORARY AUTHORITY APPLICATIONS

FEBRUARY 20, 1973.

The following are notices of filing of applications 1 for temporary authority under section 210a(a) of the Interstate Commerce Act provided for under the new rules of Ex Parte No. MC-67 (49 CFR Part 1131), published in the FED-ERAL REGISTER, issue of April 27, 1965, effective July 1, 1965. These rules provide that protests to the granting of an application must be filed with the field official named in the FEDERAL REGISTER publication, on or before March 15, 1973. One copy of such protests must be served on the applicant, or its authorized representative, if any, and the protests must certify that such service has been made. The protests must be specific as to the service which such protestant can and will offer, and must consist of a signed original and six (6) copies.

A copy of the application is on file, and can be examined at the Office of the Secretary, Interstate Commerce Commission, Washington, D.C., and also in field office to which protests are to be transmitted.

#### MOTOR CARRIERS OF PROPERTY

No. MC 19945 (Sub-No. 35 TA), filed February 9, 1973. Applicant: BEHNKEN TRUCK SERVICE, INC., Route 13, New Athens, Ill. 62264. Applicant's representative: Ernest A. Brooks II, 1301–02 Ambassador Bullding, St. Louis, Mo. 63101. Authority sought to operate as a common carrier, by motor vehicle, over irregular routes, transporting: Graphite scrap, in bulk, in dump vehicles, from the plantite and storage facilities of Dow Chemical U.S.A. at or near Russellville, Ark., to Bedford Park, Ill., for 180 days. Supporting shipper: Royce Jenkins, Traffic

<sup>&</sup>lt;sup>1</sup>Except as otherwise specifically noted, each applicant states that there will be no significant effect on the quality of the human environment resulting from approval of its application.

Manager, Dow Chemical U.S.A., Russellville, Ark. 72801. Send protests to: Harold C. Jolliff, District Supervisor, Bureau of Operations, Interstate Commerce Commission, 518 Leland Office Building, 527 East Capitol Avenue, Springfield, IL 62701.

No. MC 35807 (Sub-No. 29 TA), filed February 7, 1973. Applicant: WELLS FARGO ARMORED SERVICE COR-PORTATION, 210 Baker Street NW. (30313). Post Office Box 4313, Atlanta, GA 30302. Applicant's representative: Melvin E. Bailet (same address as applicant). Authority sought to operate as a contract carrier, by motor vehicle, over irregular routes, transporting: Food coupon books, from New York, N.Y., to Washington, D.C., for 180 days. Supporting shipper: United States of America, General Services Administration, Federal Supply Service, Washington, D.C. 20406. Send protests to: William L. Scroggs, District Supervisor, Interstate Commerce Commission, Bureau of Operations, 1252 West Peachtree Street NW., Atlanta, GA 30309.

No. MC 39249 TA, filed February 8, 1973. Applicant: MARTY'S EXPRESS, INC., 2335 Wheatsheaf Lane, Philadel-phia, PA 19137. Applicant's representative: Ira G. Megdal, Suite 501, 1750 M Street NW., Washington, DC 20038. Authority sought to operate as a common carrier, by motor vehicle, over irregular routes, transporting: Such merchandise as is dealt in by retail department stores, between Philadelphia and Cron-Heights, Bensalem Township, Bucks County, Pa., on the one hand, and, on the other, points in Delaware and New Jersey, restricted to the transportation of traffic originating at or destined to a Gimbel's store or warehouse, for 180 days. Supporting shipper: William F. Burns, Vice President, Gimbel Bros., Ninth and Market Streets, Philadelphia, PA 19107. Send protests to: F. W. Doyle, District Supervisor, Interstate Commerce Commission, Bureau of Operations, 1518 Walnut Street, Room 1600, Philadelphia, PA

No. MC 50069 (Sub-No. 50069 TA) filed February 6, 1973. Applicant: RE-FINERS TRANSPORT & TERMINAL CORPORATION, 445 Earlwood Avenue, Oregon, OH 43616. Applicant's representative: John A. Gollan (same address as above). Authority sought to operate as a common carrier, by motor vehicle, over irregular routes, transporting: Petroleum lubricating oil, in bulk, in tank vehicles, subsequent to rail movement, from points in Pennsylvania, in interstate or foreign commerce, from Rushville, Ind., to New Castle, Ind., for 180 days. Supporting shipper: Witco Chemical Corp., Bradford Petroleum Division, Bradford, Pa. 16701. Send protests to: Keith D. Warner, District Supervisor, Bureau of Operations, Interstate Commerce Commission, 313 Federal Building, 234 Summit Street, Toledo, OH 43604.

No. MC 52579 (Sub-No. 135 TA), filed February 5, 1973. Applicant; GILBERT

CARRIER CORP., 1 Gilbert Drive, Secaucus, NJ 07094. Applicant's representative: W. Abel (same address as applicant). Authority sought to operate as a common carrier, by motor vehicle, over irregular routes, transporting: Wearing apparel, on hangers, from Tupelo, Miss., to Halls, Tenn. and Philadelphia, Pa., for 180 days. Supporting shipper: The Foster Co., Hancock and Westmoreland Streets, Philadelphia, Pa. 19140. Send protests to: District Supervisor Robert E. Johnston, Bureau of Operations, Interstate Commerce Commission, 970 Broad Street, Newark, NJ 07102.

No. MC 59655 (Sub-No. 2 TA), filed February 8, 1973. Applicant: SHEEHAN CARRIERS, INC., 62 Lime Kiln Road, Suffern, NY 10901. Applicant's representative: George A. Olsen, 69 Tonnele Avenue, Jersey City, NJ 07306. Authority sought to operate as a contract carrier, by motor vehicle, over irregular routes, transporting: (1) Paper, paper products and materials, equipment, and supplies used or useful in the manufacture and sale of paper products, between the facilities of Clevepak in New York, New Jersey, and Pennsylvania, on the one hand, and, on the other, points in New York, New Jersey, Pennsylvania, Maryland, Delaware, Virginia, Connecticut, Massachusetts, Rhode Island, Maine, Vermont, New Hampshire, and the District of Columbia; and (2) paper and paper products; rollstock, pulpboard or fiberboard paper, covers, discs, fillers, partitions, platforms or wrappers, for packing, or interior packing forms, corrugated or not corrugated, and materials, equipment, and supplies used in the manufacture, sales and distribution of paper and paper products, for 180 days. Supporting shipper: Clevepak Corp., Milwaukee, Wis. Attention: Mr. Elroy W. Shelley, General Traffic Manager. Send protests to: Stephen P. Tomany, District Supervisor, Bureau of Operations, Interstate Commerce Commission, 26 Federal Plaza, Room 1807, New York, NY 10007.

No. MC 106688 (Sub-No. 19 TA), filed February 12, 1973. Applicant: EDWARD M. RUDER CARRIER CORP., R.F.D. No. 1, Failing Waters, W. Va. 25419. Applicant's representative: Francis J. Ortman, 1100 17th Street NW., Suite 613, Washington, DC 20036. Authority sought to operate as a contract carrier, by motor vehicle, over irregular routes, transporting: Mine rock bolt resin compound, in boxes, from the plantsite of E. I. du Pont de Nemours & Co. at or near Falling Waters, W. Va., to Morganfield, Ky., and Carbon (Kanawha County) and Winifred (Kanawha County), W. Va., for 180 days. Supporting shipper: E. I. du Pont de Nemours & Co., Wilmington, Del. 19898. Send protests to: Robert D. Caldwell, District Supervisor, Interstate Commerce Commission, Bureau of Operations, 12th and Constitution Avenue NW., Washington, D.C. 20423.

No. MC 111068 (Sub-No. 4 TA), filed February 2, 1973. Applicant: KENNETH GROTH, Route No. 2, Decorah, Iowa 52101. Applicant's representative: Jack

H. Blanshan, 29 South La Salle Street, Chicago, IL 60603. Authority sought to operate as a common carrier, by motor vehicle, over irregular routes, transporting: Meat, meat products, meat byproducts, and articles distributed by meat packinghouses, as described in sections A and C of Appendix I to the report in Descriptions in Motor Carrier Certifi-cates, 61 M.C.C. 209 and 766 (except hides and commodities in bulk), from the plantsite and storage facilities of Hygrade Food Products Corp., Postville, Iowa, to Chicago and Rockford, Ill.; and Jefferson, Kenosha, Madison, Milwaukee, and Racine, Wis., and commercial zones thereof, for 180 days. Supporting shipper: Hygrade Food Products Corp., Post Office Box 4771, Detroit, MI 48219. Send protests to: Herbert W. Allen, Transportation Specialist, Bureau of Operations, Interstate Commerce Commission, 875 Federal Building, Des Moines, Iowa 50309

No. MC 111729 (Sub-No. 374 TA), filed February 9, 1973. Applicant: PUROLA-TOR COURIER CORP., 2 Nevada Drive, Lake Success, NY 11040. Applicant's representative: John M. Delany (same address as above). Authority sought to operate as a common carrier, by motor vehicle, over irregular routes, transporting: (1) Exposed and processed film and prints, complimentary replacement film, incidental dealer handling, supplies, and advertising material moving therewith (excluding motion picture film used primarily for commercial theater and television exhibition); business papers records and audit and accounting media of all kinds moving therewith, between Springfield, Mass., and Flushing, N.Y., and (2) business papers, records, audit and accounting media of all kinds, and advertising material moving therewith, between Springfield, Mass., New Canaan and New Milford, Conn., for 90 days. Supporting shippers; Technicolor, Inc., 616 Dwight Street, Springfield, MA 01103; The Home Oil Co., 50 Pine Street. New Canaan, CT 06840. Send protests to: Anthony D. Giaimo, District Supervisor, Bureau of Operations, Interstate Commerce Commission, 26 Federal Plaza, New York, NY 10007.

No. MC 114533 (Sub-No. 273 TA), filed February 8, 1973. Applicant: BANKERS DISPATCH CORPORATION, 4970 South Archer Avenue, Chicago, IL 60632. Applicant's representative: Stanley Komosa (same address as applicant). Authority sought to operate as a common carrier, by motor vehicle, over irregular routes, transporting: Audit media and other business records, between Kansas City, Mo., on the one hand, and, on the other, points in the counties of Craig. Nowata, Osage, Ottawa, Tulsa, and Washington, Okla., for 180 days. Supporting shipper Attention Gene T. Waters, Manager Data Processing Department, 700 Scarrit Building, Kansas City, Mo., 64142. Send protests to: James A. Augustyn, Transportation Specialist, Bureau of Operations, Interstate Commerce Commission, Everett McKinley Dirksen Building, 219 South Dearborn Street, Room 1086, Chicago, IL 60604.

No. MC 115311 (Sub-No. 144 TA), filed February 7, 1973. Applicant: J&M TRANSPORTATION CO., INC., Post Office Box 488, Milledgeville, GA 31061. Applicant's representative: Paul M. Daniell, Suite 1600, First Federal Building, Atlanta, Ga. 30303. Authority sought to operate as a common carrier, by motor vehicle, over irregular routes, transporting: Pipe and pipe fitting, couplings, connections and accessories (except iron or steel and commodities because of size or weight require the use of special equipment), from the plantsite or warehouse sites of Armco Steel Corp., Metal Products Division in Montgomery County, Ala., to points in Arkansas, Colorado, Georgia, Florida, Kansas, Kentucky, Louisiana, Mississippi, New Mexico, North Carolina, Oklahoma, South Carolina, Tennessee, Texas, Virginia, and West Virginia, and restricted to traffic originating at the above plant or warehouse sites and destined to points shown above and further restricted against the transportation of oil field commodities as defined in Mercer-Extension-Oil-Field Commodity, MCC 459, for 180 days, Supporting shipper: Armeo Steel Corp. (ARMCO), 703 Curtis Street, Middletown, OH 45042. Send protests to: William L. Scroggs, District Supervisor, Bureau of Operations, Interstate Commerce Commission. 1252 West Peachtree Street NW., Room 309, Atlanta, GA 30309.

No. MC 117119 (Sub-No. 469 TA), filed February 9, 1973. Applicant: WILLIS SHAW FROZEN EXPRESS, INC., Post Office Box 188, Elm Springs, AR 72728. Authority sought to operate as a common carrier, by motor vehicle, over irregular routes, transporting: Frozen loodstuffs from Omaha, Nebr., to Dale, Ind.; Evansville, Ind.; and Vincennes, Ind., for 180 days. Supporting shipper: Campbell Soup Co., Omaha, Nebr. 68101. Send protests to: District Supervisor William H. Land, Jr., Bureau of Operations, Interstate Commerce Commission, 2519 Federal Office Building, 700 West Capitol, Little Rock, AR 72201

No. MC 119903 (Sub-No. 11 TA), filed January 10, 1973. Applicant: D. J. WAL-RAVEN, Post Office Box 1045, 501 South Broad Street, Rome, GA 30161. Applicant's representative: Archie B. Cul-breth, Suite 246, 1252 West Peachtree Street NW., Atlanta, GA 30309. Authority sought to operate as a contract carrier, by motor vehicle, over irregular routes, transporting: Aluminum extrusions, aluminum doors and windows, scrap aluminum, paint and chemicals between points in Alabama, Georgia, Plorida, Kentucky, Louisiana, Mississippi, North Carolina, South Carolina, Tennessee, Virginia, and West Virginia, for 180 days. Supporting shipper: V. E. Anderson Manufacturing Co., Rome, Ga. 30161. Send protests to: William L. Scroggs, District Supervisor, Bureau of Operations, Interstate Commerce Commission, 1252 West Peachtree Street NW., Room 309, Atlanta, GA 30309.

No. MC 123067 (Sub-No. 11 TA), filed February 12, 1973, Applicant: M & M TANK LINES INC., Post Office Box 30006, Washington, DC 20014. Applicant's representative: Michael A. Grimm (same address as applicant). Authority sought to operate as a common carrier, by motor vehicle, over irregular routes, transporting: Petroleum fuel oil, from Savannah, Ga., to Greenwood and Seneca, S.C., for 180 days. Supporting shipper: Colonial Oil Industries Inc., North Lathrop Avenue, Savannah, GA 31402. Send protests to: Robert D. Caldwell, District Supervisor, Interstate Commerce Commission, Bureau of Operations, 12th and Constitution Avenues NW., Washingotn, DC 20423.

No. MC 124796 (Sub-No. 103 TA), filed February 7, 1973, Applicant: CONTINENTAL CONTRACT CARRIER CARRIER CORP., 15045 East Salt Lake Avenue, Post Office Box 1257, City of Industry, CA 91749. Applicant's representative: William J. Monheim (same address as above). Authority sought to operate as a contract carrier, by motor vehicle, over irregular routes, transporting: Air conditioning equipment and furnaces and component parts and accessories therefor for the account of Carrier Corp., from Memphis, Tenn., to points in the United States (except Alaska and Hawaii). Restriction: The authority sought herein is to be restricted against the transportation of commodities which by reason of size or weight require the use of special equipment and will be limited to a transportation service to be performed under a continuing contract or contracts with Carrier Corp., for 180 days. Supporting shipper: Day & Night Co. and Payne Co. Operating Division of Carrier Corp., 855 Anaheim-Puente Road, City of Industry, CA. Send protests to: John E. Nance, Officer-in-Charge, Bureau of Operations, Interstate Commerce Commission, Room 7708. Federal Building, 300 North Los Angeles Street, Los Angeles, CA 90012.

No. MC 125123 (Sub-No. 4 TA), filed February 9, 1973. Applicant: MARY DICK and HOLLIS A. DICK, doing business as H. O. DICK TRANSFER CO., Bethany, Ill. 61914. Applicant's repre-sentative: Robert T. Lawley, 300 Reisch Building, Four West Old State Capitol Plaza, Springfield, IL 62701. Authority sought to operate as a contract carrier, by motor vehicle, over irregular routes, transporting: Custom fabricated metal tanks, vessels, machinery, dryers, condensers, exchangers, rotary processing equipment, rotocels, reactors, towers, columns, process equipment, related items and repair parts, from the plantsite of Superior Welding Co. at Decatur, Ill., to points in Alabama, Arkansas, Georgia, Indiana, Iowa, Kansas, Kentucky, Louisiana, Michigan, Minnesota, Mississippi, Missouri, Ohio, Pennsylvania, Tennessee, and Wisconsin, for the account of Superior Welding Co., Decatur, Ill., for 180 days. Supporting shipper: C. W. Shulke, Traffic Manager, Superior Welding Co.,

900 East Division Street, Decatur, IL 62526. Send protests to: Harold C. Jolliff, District Supervisor, Bureau of Operations, Interstate Commerce Commission, 518 Leland Office Building, 527 East Capitol Avenue, Springfield, IL 62701.

No. MC 128007 (Sub-No. 46 TA), filed February 7, 1973. Applicant: HOFER, INC., 4032 Parkview Drive, Post Office Box 583, Pittsburg, KS 66762. Applicant's representative: John E. Jandera, 641 Harrison, Topeka, KS 66603. Authority sought to operate as a common carrier, by motor vehicle, over irregular routes, transporting: Dry zinc sulfate and dry zinc oxide, from points in Montgomery County, Kans., to points in Illinois and Louisiana, for 180 days. Supporting shipper: Sherwin Williams Chemicals, Division of the Sherwin-Chemicals, Division of the Williams Co., Post Office Box 855, Coffeyville, KS 67337. Send protests to: M. E. Taylor, District Supervisor, Interstate Commerce Commission, Bureau of Operations, 501 Petroleum Building, Wichita, Kans. 67202.

No. MC 128030 (Sub-No. 39 TA), filed February 8, 1973. Applicant: THE STOUT TRUCKING CO., INC., Box 177, Rural Route No. 1, Urbana, IL 61801. Applicant's representative: R. C. Stout (same address as applicant). Authority sought to operate as a common carrier, by motor vehicle, over irregular routes, transporting: Malt beverages and empty containers on return from Milwaukee, Wis. to Decatur, Ill., for 180 days. Supporting shipper: Attention Michael N. Maurer, Maurer Distributing Co., Decatur, Ill. Send protests to: James A. Augustyn, Transportation Specialist, Bureau of Operations, Interstate Commerce Commission, Everett McKinley Dirksen Building, 219 South Dearborn Street, Room 1086, Chicago, IL 60604.

No. MC 133276 (Sub-No. 10 TA), filed February 9, 1973. Applicant: BERRY TRANSPORT, INC., 5315 Northwest St. Helens Road, Portland, OR 97210. Applicant's representative: Nick I. Goyak, 404 Oregon National Building, Portland, Oreg. 97205. Authority sought to operate as a common carrier, by motor vehicle, over irregular routes, transporting: General commodities, in cargo containers or cargo vans and empty containers and cargo vans between points in Oregon and Washington, for 180 days. Supporting shippers: Kerr Grain Corp., 3600 First National Bank Tower, Portland, Oreg. 97201; General Steamship Corp., Ltd., 208 Southwest Sixth Avenue, Portland, OR 97204; Ted L. Rausch Co., 208 Southwest Stark Street, Concord Building, Portland, OR 97204; J. T. Steeb & Co., Inc., 415 Oregon Pioneer Building, Portland, Oreg. 97204; and Williams, Dimond. & Co., Suite 406, Oregon Pioneer Building, Portland, Oreg. 97204. Send protests to: District Supervisor W. J. Huetig, Bureau of Operations, Interstate Commerce Commission, 450 Multnomah Building, 319 Southwest Pine Street, Portland, OR 97204.

No. MC 134388 (Sub-No. 6 TA), filed February 5, 1973. Applicant: HOME RUN, INC., 3 East Washington Street, Jamestown, OH 45335. Applicant's representative: Henry G. Harlow, 3309 Office Park Drive, Dayton, OH 45439. Authority sought to operate as a contract carrier, by motor vehicle, over irregular routes, transporting: Buildings, complete, knocked down, or in sections, and component parts, materials, supplies and fixtures used in the erection or assembly thereof, from the plantsite of Crest Component Systems, Division of Crest Communities, Inc., located in Whitewater Township at or near Harrison and Hamilton, Ohio., to points in Kentucky and Indiana, for 180 days. Supporting shipper: Crest Component Systems, Division of Crest Communities, Inc., Harrison, Ohio. Send protests to: Paul J. Lowry, District Supervisor, Bureau of Operations, Interstate Commerce Commission, 5514-B Federal Building, 550 Main Street, Cincinnati, OH 45202.

No. MC 134404 (Sub-No. 6 TA), filed February 7, 1973. Applicant: AMERI-CAN TRANS-FREIGHT, INC., Post Office Box 499, South Bound Brook, NJ 08880. Applicant's representative: Bert Collins, 140 Cedar Street, New York, NY 10006. Authority sought to operate as a contract carrier, by motor vehicle, over irregular routes, transporting: Plastic plumbing fixtures, including but not limited to plastic bath tubs, shower stalls, equipment, supplies, and accessories, (1) from the plantsites of American Standard, Inc., at Richmond, Mich., to points in Alabama, Florida, Georgia, North Carolina, South Carolina, and Virginia, and (2) from the plantsite of American Standard, Inc., at Metter, Ga., to points in Alabama, Florida, Georgia, Kentucky, Louisiana, Mississippi, North Carolina, South Carolina, Tennessee, and Virginia, for 180 days. Supporting shipper: American Standard, Post Office Box 2003, New Brunswick, NJ 08903. Send protests to: District Supervisor Robert S. H. Vance, Bureau of Operations, Interstate Commerce Commission, 970 Broad Street, Newark, NJ 07102.

No. MC 134765 (Sub-No. 9 TA), filed February 6, 1973. Applicant; SPE-CIALTY TRANSPORT, INC., Holland Road, Wales, Mass. 01081. Applicant's representatives: Marshall and Marshall, 135 State Street, Springfield, MA 01103. Authority sought to operate as a contract carrier, by motor vehicle, over irregular routes, transporting: Brick, tile, and structural clay and cement products and materials; (a) from points in Pennsylvania, Ohio, North Carolina, Virginia, Maryland, and New Jersey to points in Massachusetts, Connecticut, and Rhode Island; and (b) from points in Connecticut, Rhode Island, and Massachusetts (except for shipments originating in Attleboro, Bridgewater, East Bridgewater, and Middleboro, Mass., and points in Massachusetts and Rhode Island within 12 miles of Providence, R.I.), to points in Massachusetts, Connecticut, and Rhode Island, restricted to service under paragraph (b) above to shipments having a prior move by rall, under a continuing contract with P. L. Monroe & Son, Inc., and Dolben & Co., Inc., for 150 days. Supporting shippers: P. L. Monroe & Son, Inc., and Dolben & Co., Inc., Worthington Road, Cranston, RI 02920. Send protests to: District Supervisor Joseph W. Balin, Bureau of Operations, Interstate Commerce Commission, 338 Federal Building and U.S. Courthouse, 436 Dwight Street, Springfield, MA 01103.

No. MC 135124 (Sub-No. 2 TA), filed December 20, 1972. Applicant: DRESS-ING TRANSPORT, INC., Lake Street, Wilson, NY 14172. Applicant's representative: Kenneth T. Johnson, Bankers Trust of Jamestown, NY 14701. Authority sought to operate as a contract carrier, by motor vehicle, over irregular routes, transporting: Empty glass containers, from Port Allegany, Pa., to Springfield, Mo., for 30 days. Supporting shipper: Pierce Glass Co., Port Allegany, Pa. Send protests to: George M. Parker, District Supervisor, Bureau of Operations, Interstate Commerce Commission, 612 Federal Office Building, 111 West Huron Street, Buffalo, NY 14202.

No. MC 135359 (Sub-No. 5 TA), filed February 5, 1973. Applicant: BERNARD BAILEY, Bushwood, Md. 20618. Applicant's representative: Charles E. Creager, Suite 523, 815 Easley Street, Silver Spring, MD 20910. Authority sought to operate as a contract carrier, by motor vehicle, over irregular routes, transporting: Fertilizer, from Chesapeake, Va., to points in Calvert, Charles, Prince Georges and St. Marys Counties, Md., for 180 days. Supporting shipper: Royster Co., Post Office Drawer 1940, Norfolk, VA 23501. Send protests to: Robert D. Caldwell, District Supervisor, Bureau of Operations, Interstate Commerce Commission, 12th Street and Constitution Avenue NW., Washington, D.C. 20423.

No. MC 135877 (Sub-No. 10 TA), filed February 8, 1973. Applicant: RONALD R. BRADER, doing business as SPECIAL-IZED TRUCKING SERVICE, 1508 South Fourth Avenue, Yakima, WA 98902. Applicant's representative; Ronald Brader (same address as applicant), Authority sought to operate as a common carrier, by motor vehicle, over irregular routes, transporting: Pool tables, knocked down, table tennis tables, knocked down, and parts thereof and accessories used in connection with pool tables and table tennis tables when in mixed shipments from plant and warehouse facilities of Frederick-Willys, Inc., at or near Corcoran, Calif., to points in Oregon and Washington, for 180 days, Supporting shipper: James C. Wolf Co., Post Office Box 11172, Tacoma, WA 98411. Send protests to: District Supervisor W. J. Huetig, Bureau of Operations, Interstate Commerce Commission, 450 Multnomah Building, 319 Southwest Pine Street, Portland, OR 97204.

No. MC 136352 (Sub-No. 3 TA), filed United States and Canada at or new February 8, 1973. Applicant: GEORGE E. Blaine, Wash., to Riverside, Calif., un-

McLAUGHLIN, Post Office Box 243. Berwick, PA 18603. Applicant's representative: Kenneth R. Davis, 999 Union Street, Taylor, PA 18517. Authority sought to operate as a common carrier. by motor vehicle, over irregular routes, transporting: Plastic bottles and their caps, from the plantsite of Wheaton Plastics Co., at Mays Landing, N.J., Des Plaines and Centralia, Ill., to Tracy, Calif., for 180 days. Supporting shipper: Wheaton Plastics Co., Mays Landing, N.J. 08330. Send protests to: Paul J. Kenworthy, District Supervisor, Bureau of Operations, Interstate Commerce Commission, 309 U.S. Post Office Building, Scranton, Pa. 18503.

No. MC 136511 (Sub-No. 2 TA), filed February 7, 1973. Applicant: VIRGINIA APPALACHIAN LUMBER CORPORA-TION, Post Office Box 48, Big Island, VA 24526. Applicant's representative: Frank B. Hand, Jr., Union Trust Building, 740 15th Street NW., Washington, DC 20005. Authority sought to operate as a common carrier, by motor vehicle, over irregular routes, transporting: New furniture, crated, as described in Appendix II to the report in descriptions in Motor Carrier Certificates, 61 MCC 209, from Richmond and Kenbridge, Va., to points in Colorado, California, Arizona, Utah, Oregon, Washington, Wyoming, and Idaho, for 180 days. Supporting shipper: Lea Industries, Inc., Richmond. Va. Send Protests to: Clatin M. Harmon, District Supervisor, Bureau of Operations, Interstate Commerce Commission, 215 Campbell Avenue SW., Roanoke, VA 24011.

No. MC 136916 (Sub-No. 2 TA) February 8, 1973. Applicant: LENAPE TRANSPORTATION CO., INC., Post Office Box 227, Lafayette, NJ 07848. Applicant's representative: Bert Collins, 140 Cedar Street, New York, NY 10006. Authority sought to operate as a common carrier, by motor vehicle, over irregular routes, transporting: Topsoil (not exempt) and humus (exempt) in single or mixed shipments, from Sussex, N.J. (Wantage Township), to points in Massachusetts, Connecticut, Rhode Island, New York, Pennsylvania, New Jersey, Maryland, Virginia, West Virginia, and Washington, D.C., for 180 days. Supporting shipper: High Point Humus, Inc., Box 108, Rural Delivery 2, Sussex, NJ 07461. Send protests to: District Supervisor Thomas W. Hopp, Bureau of Operations, Interstate Commerce Commission, 970 Broad Street, Newark, NJ 07102.

No. MC 138029 (Sub-No. 1 TA), filed February 7, 1973. Applicant: J. & G. TRANSPORT, LTD., 8907 116th Street, Delta, BC, Canada, Applicant's representative: Joseph O. Earp. 411 Lyon Building, Seattle, Wash. 98104. Authority sought to operate as a contract carrier, by motor vehicle, over irregular routes, transporting: (A) Scrap aluminum, from the ports of entry on the international boundary line between the United States and Canada at or near Blaine, Wash., to Riverside, Calif., un-

der contract with Alcan Canada Products. Ltd., of Richmond, British Columbia, Canada, and (B) wheels, rims, hubs, and wheel attaching parts, from points in Los Angeles, Orange, and San Bernardino Counties, Calif.; Eugene, Oreg.; and Seattle, Wash., to the port of entry on the international boundary line between the United States and Canada, at or near Blaine, Wash., under contract with Keystone A&A Industries of Richmond. British Columbia, Canada, for 180 days. Supporting shippers: Alcan Canada Products Ltd., 1260 Vulcan Way, Richmond, BC, Canada, and Keystone A&A Industries Ltd., Box 200, 785 Alderbridge Way, Richmond, BC, Canada, Send protests to: L. D. Boone, District Supervisor, Bureau of Operations, In-terstate Commerce Commission, 6049 Federal Office Building, Seattle, Wash.

No. MC 138148 TA (Amendment), filed October 27, 1972, published in the Federal Register, November 21, 1972, amended and republished in part as amended this issue. Applicant: JOSEPH J. SCHMIDT, 7499 Montevideo Court, Jessup, MD 21202, Note: The purpose of this partial republication is to add Edmonston, Md., as a destination point. The rest of the application remains the same.

No. MC 138270 (Sub-No. 1 TA), filed January 29, 1973, Applicant: N. J. ARABIE, doing business as N. J. ARA-BIE TRUCK SERVICE, Route 2, Box 255, Kountze, TX 77625. Applicant's representative: N. J. Arable (same address as above). Authority sought to operate as a common carrier, by motor vehicle, over irregular routes, transporting: Gravel, from Longville, La., to Beaumont, Port Arthur, and Orange, Tex., for 180 days. Supporting shippers: Pyramid Concrete Pipe Co., Post Office Box 5562, Beaumont, TX 77706; Smith Material Corp., Post Office Box 3903, Beaumont, TX 77704; Varnado Concrete Products, 2703 Thomas Boulevard, Port Arthur, TX 77840. Send protests to: John C. Redus, District Supervisor, Bureau of Operations, Interstate Commerce Commission, Post Office Box 61212, Houston, TX 77061.

No. MC 138364 (Sub-No. 1 TA), filed February 6, 1973. Applicant: JOHN HOTH, doing business as HOTH TRUCKING, Garnavillo, Iowa 52049. Applicant's representative: Jack H. Blan-shan, 29 South La Salle Street, Chicago, IL 60603. Authority sought to operate as a common carrier, by motor vehicle, over irregular routes, transporting: Meat, meat products, meat byproducts, and articles distributed by meat packinghouses as described in sections A and C of Appendix I to the report in Descriptions in Motor Carrier Certificates, 61 MCC 209 and 766 (except hides and commoditles in bulk), from the plantsite and storage facilities of Hygrade Food Products Corp., at Postville, Iowa, to Chicago and Rockford, Ill., and Jefferson, Kenosha, Madison, Milwaukee, and Racine, Wis., and commercial zones thereof, for 180 days. Supporting shipper: Hygrade Food Products Corp., Post Office Box 4771, Detroit, MI 48219. Send protests to: Herbert W. Allen, Transportation Specialist, Bureau of Operations, Interstate Commerce Commission, 875 Federal Building, Des Moines, Iowa 50309.

No. MC 138366 (Sub-No. 1 TA), filed February 6, 1973. Applicant: DOUG RUCKDASCHEL, doing business as RUCKDASCHEL TRUCK LINE, Postville, Iowa 52162. Applicant's representative: Jack H. Blanshan, 29 South La Salle Street, Chicago, IL 60603, Authority sought to operate as a common carier, by motor vehicle, over irregular routes, transporting: Meat, meat products, meat byproducts and articles distributed by meat packinghouses, as described in sections A and C of Appendix I to the report in Descriptions in Motor Carrier Certificates, 61 MCC 209 and 766 (except hides and commodities in bulk), from the plantsite and storage facilities of Hygrade Food Products Corp., Postville, Iowa, to Chicago and Rockford, Ill., and Jefferson, Kenosha, Madison, Milwaukee, and Racine, Wis., and commercial zone thereof, for 180 days. Supporting shipper: Hygrade Food Products Corp., Post Office Box 4771, Detroit, MI 48219. Send protests to: Herbert W. Allen, Transportation Specialist, Bureau of Operations, Interstate Commerce Commission, 875 Federal Building, Des Moines, Iowa 50309.

No. MC 138388 TA, filed February 7, 1973. Applicant: CHESTER CAINE, JR., doing business as CAINE TRANSFER. Box 411, Lowell, WI 53557. Applicant's representative: Edward Solie, Suite 100 Executive Building, 4513 Vernon Boulevard, Madison, WI 53705. Authority sought to operate as a common carrier, by motor vehicle, over irregular routes, transporting: (1) (a) Animal and poultry feed and animal and poultry feed ingredients; and (b) animal and poultry supplements and medications and animal and poultry feeding devices, in mixed loads with the commodities in (1)(a) above. from Thiensville, Wis., to points in Illinois, Indiana, Iowa, Maine, Massachusetts, Michigan, Minnesota, Missouri, Nebraska, New York, North Dakota, Ohio, Pennsylvania, South Dakota, and Wis-consin; and (2) materials, equipment and supplies used in the manufacture, sale, and distribution of the commodities described in (1) above, from points in the States described in (1) above to Thiensville, Wis., restricted to traffic originating at or destined to the plantsite and facilities of XK Sales & Development, Inc., at Thiensville, Wis., for 180 days, Supporting shipper: XK Sales & Develop-ment, Inc., Thiensville, Wis. 53092 (Frank A. Wrazel, President). Send protests to: District Supervisor John E. Ryden, Bureau of Operations, Interstate Commerce Commission, 135 West Wells Street, Room 807, Milwaukee, WI 53203.

No. MC 138396 TA, filed February 9. 1973. Applicant: J. & G. SWARTZ, INC. 3755 Fenwick Drive, Spring Valley, CA 92077. Applicant's representative: Milton W. Flack, 4311 Wilshire Boulevard, Suite 300, Los Angeles, CA 90010. Authority sought to operate as a contract carrier, by motor vehicle, over irregular routes, transporting: Castings, hub castings, brake drum castings, brake assemblies, nuts and bolts from Tonnawanda, N.Y.; Tiffin, Ohio; South Bend, Ind.; South Beloit, Ill.; Chicago, Ill.; and Kansas City, Mo.; to San Marcos, Calif., for the account of Aquappliances, Inc., for 180 days, Supporting shipper: Aquappliances, Inc., 134 Bouquet Drive, San Marcos, CA 92069. Send protests to: John E. Nance, Officer-in-Charge, Interstate Commerce Commission, Bureau of Operations, 300 North Los Angeles Street, Room 7708, Los Angeles, CA

No. MC 138397 TA, filed February 9, 1973. Applicant: JOHN M. YONTS. Rushford, Minn. 55971. Authority sought to operate as a contract carrier, by motor vehicle, over irregular routes, transporting: Liquid feeds and molasses, from Rushford, Minn., to points in Iowa and Wisconsin, with return hauls from Dubuque, Iowa and Rothchild and Park Falls. Wis., for 180 days. Supporting shipper: Humble Fertilizer & Feed, Rushford, Minn. 55961. Send protests to: A. N. Spath, District Supervisor, Interstate Commerce Commission, Bureau of Operations, 448 Federal Building, and U.S. Court House, 110 South Fourth Street, Minneapolis, MN 55401.

No. MC 138398 TA, filed February 7, 1973. Applicant: CHARTER EXPRESS. INC., Post Office Box 3772, 1959 East Turner, Springfield, MO 65804. Applicant's representative: Warren Sapp, 910 Fairfax Building, 101 West 11th, Kansas City, MO. Authority sought to operate as a contract carrier, by motor vehicle, over irregular routes, transporting: (1) Earthenware from York, Pa., and East Liverpool and Wellsville, Ohio, to the plantsites and storage facilities of Rival Manufacturing Co., located at or near Kansas City, Sedalia, and Sweet Springs, Mo.; and (2) Sheet steel, from Youngstown, Ohio, to the plantsites and storage facilities of Rival Manufacturing Co., located at or near Kansas City, Sedalia, and Sweet Springs, Mo., under a continuing contract or contracts with Rival Manufacturing Company of Kansas City, Mo., for 180 days. Supporting shipper: Rival Manufacturing Co., 3600 Bennington, Kansas City, MO. Send protests to: John V. Barry, District Supervisor, Interstate Commerce Commission, Bureau of Operations, 600 Federal Office Building, 911 Walnut Street, Kansas City, MO 64106.

By the Commission.

[SEAL] ROBERT L. OSWALD, Secretary.

[FR Doc.73-3731 Filed 2-27-73;8:45 am]

[Notice 22]

#### MOTOR CARRIER TEMPORARY AUTHORITY APPLICATIONS

FEBRUARY 21, 1973.

The following are notices of filing of applications 1 for temporary authority under section 210a(a) of the Interstate Commerce Act provided for under the new rules of Ex Parte No. MC-67 (49 CFR Part 1131) published in the FED-ERAL REGISTER, issue of April 27, 1965, effective July 1, 1965. These rules provide that protests to the granting of an application must be filed with the field official named in the FEDERAL REGISTER publication, on or before March 15, 1973. One copy of such protests must be served on the applicant, or its au-thorized representative, if any, and the protests must certify that such service has been made. The protests must be specific as to the service which such protestant can and will offer, and must consist of a signed original and six (6)

A copy of the application is on file, and can be examined at the Office of the Secretary, Interstate Commerce Commission, Washington, D.C., and also in field office to which protests are to be transmitted.

#### MOTOR CARRIERS OF PROPERTY

No. MC 72442 (Sub-No. 40 TA), filed February 13, 1973. Applicant: AKERS MOTOR LINES, INCORPORATED, Post Office Box 10303, 4101 South Interstate 85, Charlotte, NC 28201. Applicant's representative: Lennox O. Boyles (same address as applicant). Authority sought to operate as a common carrier, by motor vehicle, over irregular routes, transporting: General commodities (except household goods as defined by the Commission, articles of unusual value, classes A and B explosives, commodities requiring special equipment, and commodities in bulk), between McRae, Ga., and Orangeburg. S.C., for 180 days. Supporting ship-Roper Corp., Newark Division, 550 Wehrle Avenue, Newark, OH 43055, Send protests to: Frank H. Wait, Jr., 800 Brian Creek Road, Room CC516, Bureau of Operations, Interstate Commerce Commission, Mart Office Building, Charlotte, NC 28205.

No. MC 107460 (Sub-No. 40 TA) (Correction), filed December 21, 1972, published in the Federal Register January 10, 1973, corrected and republished in part as corrected this issue. Applicant: WILLIAM Z. GETZ, INC., 3055 Yellow Goose Road, Lancaster, PA 17601. Applicant's representative: Donald D. Shipley (same address as above). Note: The purpose of this partial republication is to redescribe Part 3 to read as follows: Billets, from the plantsite of Bay Billets Corp., Sandusky, Ohio, to the plantsite

of Capitol Products Corp. located at or near Kentland, Ind. The rest of the application remains the same.

No. MC 107515 (Sub-No. 833 TA), filed February 12, 1973. Applicant: REFRIG-ERATED TRANSPORT CO., INC., Post Office Box 308, Forest Park, GA 30050. Applicant's representative: Paul M. Daniell, Suite 1600 First Federal Building, Atlanta, Ga. 30303. Authority sought to operate as a common carrier, by motor vehicle, over irregular routes, transporting: Meats, meat products and meat byproducts (except hides and commodities in bulk) from the plantsite of Country Fresh Foods Division of Dak Foods, Inc., at Hall County, Ga., to points in Alabama, Arkansas, Florida, Louisiana, Mississippi, Oklahoma, South Carolina, Tennessee, and Texas, for 180 days. Supporting shipper: Country Fresh Foods, Division of Dak Foods, Inc., 310 South Ridge Road, Cumming, GA 30130. Send protests to: William L. Scroggs, District Supervisor, Bureau of Operations, Interstate Commerce Commission, Room 309, 1252 West Peachtree Street NW., At-Ianta, GA 30309.

No. MC 113621 (Sub-No. 2 TA), filed February 13, 1973. Applicant: WILLIAM ROBERT BROOKHISER. BROOK-HISER, AND HAROLD BROOKHISER. doing business as BROOKHISER TRUCKING COMPANY, Wever, Iowa 52658. Applicant's representative: Kenneth F. Dudley, Post Office Box 279, Ottumwa, IA 52501. Authority sought to operate as a common carrier, by motor vehicle, over irregular routes, transporting: (1) Liquid fertilizer, in bulk, in tank vehicles, from West Point, Iowa, to Havana, Kilbourne, La Harpe, Marcelline, and Niota, Ill.; (2) liquid fertilizer, in bulk, in tank vehicles, from Athens and Havana, Ill., to West Point, Iowa; and (3) agua ammonia and phosphoric acid, in bulk, in tank vehicles, from Athens, Ill., to West Point, Iowa, for 180 days. Supporting shipper: Merschman Seed & Fertilizer, Inc., West Point, Iowa 52656. Send protests to: Herbert W. Allen, Transportation Specialist, Bureau of Operations, Interstate Commerce Commission, 875 Federal Building, Des Moines, Iowa 50309.

No. MC 113908 (Sub-No. 250) (Correction), filed November 22, 1972, published in the Federal Register as Sub-No. 247 on December 12, 1972, corrected and republished as corrected this issue. Applicant: ERICKSON TRANSPORT COR-PORATION, Post Office Box 3108, Glenstone Station, 2105 East Dale Street, Springfield, MO 65804. Applicant's representative: B. B. Whitehead (same address as above). Authority sought to operates as a common carrier, by motor vehicle, over irregular routes, transporting: Liquid soap products, cleaning commodities, and ingredients, in bulk, in tank, and hopper vehicles, from Denver, Colo., to points in St. Charles, St. Louis, and Jefferson Counties, Mo., and Madison, St. Clair, and Monroe Counties, Ill., and refused and rejected shipments on

return, for 180 days. Supporting shipper: Foresight, Inc., 1645 Court Place, Denver, CO 80202. Send protests to: John V. Barry, District Supervisor, Bureau of Operations, Interstate Commerce Commission, 1100 Federal Office Building, 911 Walnut Street, Kansas City, MO 64106. Note: The purpose of this republication is to change the Sub-No. 247, to Sub-No. 250, shown in error in previous publication.

No. MC 114989 (Sub-No. 17 TA), filed February 12, 1973. Applicant: KEN-TUCKY WESTERN TRUCK LINES, INC., Post Office Box 623, 1910 South Walnut Street, Hopkinsville, KY 42240. Applicant's representative: Richard D. Gleaves, 601 Stahlman Building, Nashville, Tenn. 37201. Authority sought to operate as a contract carrier, by motor vehicle, over irregular routes, transporting: Malt beverages and related advertising matter, from the plantsite of the Theodore Hamm Brewing Co., St. Paul, Minn., to Megan Distributing Co., Paducah, Ky., and to Kentucky Ace Beverage Distributors, Inc., Hopkinsville, Ky., for 180 days. Supporting shippers: Megan Distributing Co., 1035 South Fifth Street, Paducah, KY 42001, and Kentucky Ace Beverage Distributors, Inc., Post Office Box 497, Hopkinsville, KY 42240. Send protests to: Wayne L. Merilatt, District Supervisor, Bureau of Operations, Interstate Commerce Commission, 426 Post Office Building, Louisville, Ky. 40202

No. MC 115162 (Sub-No. 262 TA), filed February 13, 1973. Applicant: POOLE TRUCK LINE, INC., Post Office Box 500. Evergreen, AL 36401. Applicant's representative: Robert E. Tate (same address as above). Authority sought to operate as a common carrier, by motor vehicle, over irregular routes, transporting: Pipe and pipe fittings, couplings, connections, and accessories (except iron or steel and commodities because of size or weight require the use of special equipment), from the plant or warehouse sites of Armco Steel Corp., Metal Products Division, in Montgomery County, Ala., to points in Arkansas, Colorado, Georgia, Florida, Kansas, Kentucky, Louisiana, Mississippl New Mexico, North Carolina, Oklahoma, South Carolina, Tennessee, Texas, Virginia, and West Virginia. Restriction: Restricted to traffic originating at the above plant or warehouse sites and destined to points shown above and against the transportation of oilfield commodities as defined in Mercer-Extension-Oilfield Commodities, 74 M.C.C. 459, for 180 days. Supporting shipper: Armeo Steel Corp., 703 Curtis Street, Middle-town, OH 45042. Send protests to: Clifford W. White, District Supervisor, Bureau of Operations, Interstate Commerce Commission, Room 814, 2121 Building Birmingham, Ala. 35203.

No. MC 129727 (Sub-No. 4 TA), filed February 12, 1973. Applicant: CARROLL TRUCK LINES, INC., Box 4, West, MS 39192. Applicant's representative: Donald B. Morrison, Deposit Guaranty

<sup>&</sup>lt;sup>3</sup>Except as otherwise specifically noted, each applicant states that there will be no significant effect on the quality of the human environment resulting from approval of its application.

NOTICES

Bank Building, Jackson, Miss. 39201. Autherity sought to operate as a contract carrier, by motor vehicle over irregular routes, transporting: Salt, salt products, and mineral feed mixtures, having a prior movement by water or rail, from Vicksburg, Miss., to points in Alabama, Arkansas, Florida, Georgia, Illinois, Indiana, Kansas, Kentucky, Louisiana, Mississippi, Missouri, North Carolina, Oklahoma, South Carolina, Tennessee, Texas, and Virginia, under a continuing con-tract with the Carey Salt Co., a division and subsidiary of the Interpace Corp., for 180 days. Supporting shipper: Carey Salt Co., Hutchinson, Kans. Send protests to: Alan C. Tarrant, District Supervisor. Bureau of Operations, Interstate Commerce Commission, Room 212, 145 East Amite Building, Jackson, Miss.

No. MC 134978 (Sub-No. 5 TA), filed Pebruary 12, 1973. Applicant: C. P. BELUE, doing business as BELUE'S TRUCKING, Route 2, Chesnee, S.C. 29323. Applicant's representative; Mitchell King, Jr., Post Office Box 1628, Greenville, SC 29602. Authority sought to operate as a common carrier, by motor vehicle, over irregular routes, transporting: Dry fertilizer and dry fertilizer materials (except in bulk, in tank vehicles) from Spartanburg County, S.C., to points in Pickett, Fentress, Cumberland, Rhea, and Hamilton Counties, Tenn., and all Tennessee counties east thereof; to points in Bland, Wythe, and Carroll Counties, Va., and all Virginia counties west thereof; and to points in Rockingham, Guilford, Randolph, Montgomery, and Richmond Counties, N.C., and all North Carolina counties west thereof, for 180 days. Supporting shipper: International Minerals & Chemical Corp., Rainbow Division, Post Office Box 5398, Spartanburg, SC 29301. Send protests to: E. E. Strotheid, District Supervisor, Bureau of Operations, Interstate Commerce Commission, 300 Columbia Building, 1200 Main Street, Columbia, SC

No. MC 136894 (Sub-No. 3 TA), filed February 12, 1973. Applicant: MYRON MORRIS AND HORACE STURGIS, doing business as HOLMOR TRANSPORT COMPANY, Box 435, Main Street, Bingham, ME 04920. Applicant's representative: Frederick T. McGonagle, 36 Main Street, Gorham, ME 04038. Authority sought to operate as a contract carrier, by motor vehicle, over irregular routes, transporting: Wood chips, in bulk, from the port of entry located on the international boundary line between the United States and Canada at or near Jackman, Maine, to Jay, Maine; transportation to be restricted to shipments originating from the plantsite of Beaudry Lumber Co., Inc., in St. Aurelie, Quebec, Canada, for 180 days. Supporting shipper: Beaudry Lumber Co., Inc., 1500 Pacific Street, Sherbrook, PQ, Canada. Send protests to: Donald G. Weiler, District Supervisor, Bureau of Operations, Interstate Commerce Commission, Room 307, 76 Pearl Street, Post Office Box 167, PSS, Portland, ME 04112.

No. MC 138399 TA, filed February 12, 1973. Applicant: ALBINA TRANSFER COMPANY, INC., 705 North Cook Street, Portland, OR 97227, Applicant's representative: Burton L. Robinson (same address as applicant). Authority sought to operate as a contract carrier, by motor vehicle, over irregular routes, transporting: Asphalt roofing, roofing materials, and materials necessary to the manufacture and/or installation of roofing materials, between Lloyd A. Fry Roofing Co., Portland, Oreg., and points in Washington, for 180 days. Supporting shipper: Lloyd A. Fry Roofing Co., Post Office Box 4017, 3750 Northwest Yeon Avenue, Portland, OR 97208. Send protests to: District Supervisor W. J. Huetig, Bureau of Operations, Interstate Commerce Com-mission, 450 Multnomah Building, 319 Southwest Pine Street, Portland, OR

By the Commission.

[SEAL]

ROBERT L. OSWALD, Secretary.

[FR Doc.73-3732 Filed 2-27-73;8:45 am]

[No. MC-C-7999]

#### NATIONWIDE AUTO TRANSPORTERS, INC.

#### Notice of Filing of Petition

FEBRUARY 23, 1973.

Nationwide Auto Transporters, Inc., petition for a declaratory order. Petitioner: NATIONWIDE AUTO TRANS-PORTERS, INC., Fort Lee, N.J. Petitioner's representatives: Harold G. Hernly, Harold G. Hernly, Jr., Mel P. Booker, Jr., 2030 North Adams Street, Arlington, VA 22201. By petition filed February 1. 1973, petitioner seeks a declaratory order to determine (1) whether the commodity description "automobiles" encompasses authority to transport "motor homes." and (2) whether a movement from a specialty or body plant, such as a "motor home" plant, is a secondary movement. Petitioner states that it has acquired in No. MC-FC-72289, authority to transport automobiles (other than those moving to or from a point of manufacture or assembly), new, used, unfinished, and wrecked, in subsequent or secondary movement, in driveaway service, between points in the United States. except those in Alaska, Arizona, Hawaii, Nevada, Oregon, and Vermont, and except between plantsites or other facilities including railheads of the Ford Motor Co. in the Chicago, Ill., commercial zone, on the one hand, and, on the other, points in Illinois, Indiana, Michigan, Wisconsin, and Iowa.

Petitioner upon advice of counsel, filed a tariff in MF-ICC No. 2 and Supplements 5, 6, and 7, and at section 7 thereof sets forth rates covering the movement of motor homes. The tariff was accepted for filing by the Commission; however, subsequent thereto, by corrected order served December 18, 1972, Docket No. 35754, Tariff MF-ICC No. 2 of Nationwide Auto Transporters, Inc., Division 2, issued a show cause order requiring petitioner to inform the Commis-

sion in writing within 45 days of the service date of said order whether any reason exists why an order should not be entered striking section No. 7 of Tariff MF-ICC No. 2 as amended. This controversy having arisen, it was determined to file the instant petition as well as a petition in Docket No. 35754 seeking a stay of any determination in that matter pending disposition by the Commission of the captioned matter. In support of its position, it submits statements from Fleetwood Enterprises, Inc., of Riverside, Calif., and Redman Industries, Inc., of Arlington, Tex., producers of motor homes, contending that motor homes are automobiles. They produce smaller motor homes on van chassis and claim that many persons use motor homes as "second cars."

Petitioner states that motor homes are listed as passenger cars for licensing purposes in 28 States and can be driven with ordinary drivers' licenses in 33 States. Petitioner cites three review board decisions (not including American International Driveaway Ext.-Hawaii, 117 MCC 63) which concluded that motor homes are not automobiles,1 but it contends that those decisions did not directly confront the issue and did not employ proper standards in reaching those determinations. In addition, petitioner seeks a determination on the question of whether or not the movement of a motor home from a plant (1) where a body or "box" is placed on a chassis, or (2) where a van is modified to accomodate certain items such as a refrigerator, stove, or sunroof, is a "secondary" movement as opposed to an "initial" movement. Petitiner admits that this issue was resolved in the American International decision, supra, but seeks a further finding in this matter "out of an abundance of caution."

No oral hearing is contemplated at this time, but anyone (including petitioner) wishing to make representations in favor of, or against, the relief sought in the petition may do so by the submission of written data, views, or arguments. An original and 15 copies of such data, views, or arguments shall be filed with the Commission on or before April 24, 1973. A copy of each representation should be served upon petitioner's representatives. Written material or suggestions submitted will be available for public inspection at the Offices of the Interstate Commerce Commission, 12th and Constitution, Washington, D.C., during regular business hours. Notice to the general public of the matter herein under consideration will be given by depositing a copy of this notice in the Office of the Secretary of the Commission for public inspection and by filing a copy thereof

<sup>\*</sup>No. MC-106398 (Sub-No. 458), National Trailer Convoy, Inc., Extension—Motor Homes, Review Board No. I, Aug. 26, 1971 (not printed); No. MC-3468 (Sub-No. 160), F. J. Boutell Driveaway Co., Inc., Extension—Brighton, Mich., Review Board No. 3, July 23, 1971 (not printed); and No. MC-103993 (Sub-No. 524), Morgan Drive-Away, Inc., Extension—Recreational Vehicles, Review Board No. 3, Nov. 5, 1971 (not printed).

with the Director, Office of the Federal Register.

By the Commission.

I SEAL !

ROBERT L. OSWALD, Secretary.

[FR Doc.73-3735 Filed 2-27-73;8:45 am]

## NOTICE OF FILING OF MOTOR CARRIER INTRASTATE APPLICATIONS

FEBRUARY 23, 1973.

The following applications for motor common carrier authority to operate in intrastate commerce seek concurrent motor carrier authorization in interstate or foreign commerce within the limits of the intrastate authority sought, pursuant to section 206(a) (6) of the Interstate Commerce Act, as amended October 15. 1962. These applications are governed by Special Rule 1.245 of the Commission's rules of practice, published in the FED-ERAL REGISTER, issue of April 11, 1963, page 3533, which provides, among other things, that protests and requests for information concerning the time and place of State Commission hearings or other proceedings, any subsequent changes therein, any other related matters shall be directed to the State Commission with which the application is filed and shall not be addressed to or filed with the Interstate Commerce Commission.

Wisconsin Docket No. CC 815 (24) filed January 31, 1973. Applicant: FORE WAY EXPRESS, INC., 204 South Bellis Street, Wausau, WI 54401. Applicant's representative: Nancy J. Johnson, 4506 Regent Street, Madison, WI 53705. Certificate of public convenience and necessity sought to operate a freight service as follows: Transportation of property, (a) Highway 42 between Kewaunee and Manitowoc. Service to be authorized between Two Rivers and Kewaunce on the one hand and on the other hand, all points authorized to be served in certifi-cate CC-815. (b) Highway 147 between Two Rivers and Junction 141 (for operating convenience only). (c) Highway 29 between Kewaunee and Highway 141 (for operating convenience only). Note: Applicant proposes to amend CC-815 by deletion of Restriction 11 of Amendment 16 to C-815 which reads as follows: No local single-line service between Brokaw on the one hand, and on the other hand, Wausau, Rothschild, Schofield, Green Bay, Oshkosh, and Milwaukee, Both intrastate and interstate authority sought.

HEARING. April 9, 1973, at Brown County Courthouse, at 1 p.m., c.s.t. Requests for procedural information should be addressed to the Wisconsin Public Service Commission, Hill Farms State Office Building, 4802 Sheboygan Avenue, Madison, WI 53702, and should not be directed to the Interstate Commerce Commission.

Louisiana Docket No. T-12272, filed February 14, 1973. Applicant: MURPHY BONDED WAREHOUSE, INC., 4002 Mansfield Road, Shreveport, LA. Applicant's representative: Arthur R. Camody, Jr., 1708 Beck Building, Shreveport, La. Certificate of public convenience and necessity sought to operate a freight service as follows: Transportation of any and all merchandise handled through applicant's warehouse Shreveport, La., in LTL or truckload quantities, for the shippers or pool distribution to destinations in Louisiana within a radius of 125 airline miles from applicant's Shreveport warehouse. This authority applies only on outbound movements from Shreveport, reserving, however, the right to return to said warehouse damaged, refused, or otherwise undeliverable merchandise. Both intrastate and interstate authority sought.

HEARING: Date, time, and place not shown. Requests for procedural information should be addressed to the Louisiana Public Service Commission, Post Office Box 44035. Capitol Station, Baton Rouge, LA 70804, and should not be directed to the Interstate Commerce Commission.

Texas Docket No. 31084, filed Feb ruary 1, 1973. Applicant: LIQUID FOOD CARRIERS, INC., 3700 North Grove Street, Post Office Box 4524, Fort Worth, TX 76106. Applicant's representative: Clayte Binion, 1108 Continental Life Building, Fort Worth, Tex. 76102. Certificate of public convenience and necessity sought to operate a freight service as follows! Transportation of animal and vegetable fats and oils and blends thereof; syrups; and plastic pellets and powders, all in tank or hopper type vehicles, in intrastate and in interstate and foreign commerce, between points in the Dallas and Fort Worth commercial zones as defined by the Railroad Commission of Texas on the one hand, and, on the other, points in Texas. Both intrastate and interstate authority sought.

HEARING: Date, time, and place not shown. Requests for procedural information should be addressed to the Railroad Commission of Texas, Drawer 12967, Capitol Station, Austin, TX 78711, and should not be directed to the Interstate Commerce Commission.

Florida Docket No. 73093-CCT, filed February 13, 1973. Applicant: SMALLEY INVESTMENTS, INC., doing business as SMALLEY TRANSPORTATION COMPANY, 2202 38th Street, Tampa, FL. Applicant's representative: David C. G. Kerr and Ansley Watson, Jr., 512 North Florida Avenue, Tampa, FL. Certificate of public convenience and necessity sought to operate a freight service as follows: Transportation of general commodities, except those of unusual value,

class A and B explosives, household goods as defined by the Commission, commodities in bulk, garments on hangers, commodities requiring refrigerations, building and construction materials and supplies in truck load lots on flat bed equipment, and commodities the transportation of which because of size and weight, require the use of special equipment (except flat bed trailers), over regular routes and on regular schedules between Ocala, Fla., and Orlando, Fla., using State Road 50, U.S. 27, and U.S. 441, and between all points and places on such highways between Ocala. Fla., and Orlando, Fla.; and between all points and places in Jacksonville (Duval County), Fla.; and between Jacksonville (Duval County), Fla., and Ocala, Fla., using U.S. 301. Applicant also seeks authority to engage in transportation in interstate and foreign commerce within the limits of the intrastate authority sought herein. Applicant further seeks authority to tack the authority sought herein with the authority which it presently holds under FPSC Certificate No. 1013 and Interstate Commerce Commission Certificate of Registration No. MC 121667, and Subs thereunder. Both intrastate and interstate authority sought.

HEARING: Date, time, and place not shown. Requests for procedural information should be addressed to the Florida Public Service Commission, 700 South Adams Street, Tallahassee, FL, 32304, and should not be directed to the Interstate Commerce Commission.

By the Commission.

[SEAL]

ROBERT L. OSWALD, Secretary.

[FR Doc.73-3737 Filed 2-27-73;8:45 am]

[Rev. S.O. 994; Rev. ICC Order 79]

# ST. JOHNSBURY AND LAMOILLE COUNTY RAILROAD

## Rerouting or Diversion of Traffic

In the opinion of R. D. Pfahler, Agent, the St. Johnsbury & Lamoille County Railroad is unable to transport traffic over its line between Wolcott, Vt., and St. Johnsbury, Vt., because of track damage.

It is ordered, That:

(a) Rerouting traffic. The St. Johnsbury & Lamoille County Railroad, being unable to transport traffic over its line between Wolcott, Vt., and St. Johnsbury, Vt., because of track damage, that carrier and its connections are hereby authorized to reroute or divert such traffic via any available route to expedite the movement. The billing covering all such cars rerouted shall carry a reference to this order as authority for the rerouting.

(b) Concurrence of receiving roads to be obtained. The railroad desiring to divert or reroute traffic under this order NOTICES

shall receive the concurrence of other railroads to which such traffic is to be diverted or rerouted, before the rerouting or diversion is ordered.

(c) Notification to shippers. Each carrier rerouting cars in accordance with this order shall notify each shipper at the time each car is rerouted or diverted and shall furnish to such shipper the new routing provided under this order.

(d) Inasmuch as the diversion or rerouting of traffic is deemed to be due to carrier disability, the rates applicable to traffic diverted or rerouted by said Agent shall be the rates which were applicable at the time of shipment on the shipments as originally routed.

(e) In executing the directions of the Commission and of such Agent provided for in this order the common carriers involved shall proceed even though no contracts, agreements, or arrangements now exist between them with reference to the divisions of the rates of transportation applicable to said traffic. Divisions shall be, during the time this order remains in force, those voluntarily agreed upon by and between said carriers; or upon failure of the carriers to so agree, said divisions shall be those hereafter fixed by the Commission in accordance with pertinent authority conferred upon it by the Interstate Commerce Act .

(f) Effective date. This order shall become effective at 11:59 p.m., February 20, 1973.

(g) Expiration date. This order shall expire at 11:59 p.m., March 15, 1973,

unless otherwise modified, changed, or suspended.

It is further ordered, That this order shall be served upon the Association of American Railroads, Car Service Division, as agent of all railroads subscribing to the car service and car hire agreement under the terms of that agreement, and upon the American Short Line Railroad Association; and that it be filed with the Director, Office of the Federal Register.

Issued at Washington, D.C., February 15, 1973.

INTERSTATE COMMERCE COMMISSION, R. D. PFAHLER,

[SEAL] R. D. PFAHLER, Agent.

[FR Doc.73-3736 Filed 2-27-73;8:45 am]

# OFFICE OF THE FEDERAL REGISTER DELIVERY OF THE FEDERAL REGISTER

Request for Information

In our continuing efforts to improve all aspects of the Federal Register system, this office is seeking information from subscribers regarding the promptness of delivery of the Federal Register.


Some subscribers have complained that there is a significant delay between date of publication and date of receipt. Other subscribers say the Federal Register is not received on a regular day-to-day basis, but that often several days pass without delivery and then three or four issues are received at one time.


In order to take effective remedial action, we need to know the extent of the problem. We ask for your cooperation by completing the form set forth below and returning it to this office. Your response will be greatly appreciated and, hopefully, will lead to improved delivery service.


FRED J. EMERY, Director of the Federal Register.

Date you received this Federal Register: Average time lag between date of Federal Register and receipt date: In general, I (am) (am not) satisfied with delivery service: Comments: (List any comments or suggestions you may have)	(Number of days)
Your name or organization	

[FR Doc.73-3838 Filed 2-27-73;8:45 am]







WEDNESDAY, FEBRUARY 28, 1973 WASHINGTON, D.C.

Volume 38 ■ Number 39

PART II



# DEPARTMENT OF THE INTERIOR

NATIONAL PARK SERVICE

NATIONAL REGISTER OF HISTORIC PLACES

Advisory Council on Historic Preservation

Protection of Properties on the National Register; Procedures For Compliance

## DEPARTMENT OF THE INTERIOR

#### National Park Service NATIONAL REGISTER OF HISTORIC **PLACES**

Pursuant to the National Historic Preservation Act of 1966 (80 Stat. 915, 16 U.S.C. 470) the National Park Service. Department of the Interior has undertaken steps to implement the purposes of that act through: (1) Expansion of the National Register of Historic Places, (2) initiating a program of grants-in-aid for historic preservation, and (3) adoption of procedures and criteria for furthering the Nation's historic preservation program.

It is the purpose of this notice, through publication of information and materials included herein, to apprise the public, as well as governmental agencies, associations, and all other organizations and individuals interested in historic preservation of the implementing actions that have been taken in order that there will be a greater awareness of the means by which properties of State and local historical significance may be nominated for placement in the National Register and of the criteria used in evaluating the properties. The notice includes a list of the properties included in the National Register of Historic Places through February 1, 1973.

THOMAS FLYNN. Deputy Director, National Park Service.

THE NATIONAL HISTORIC PRESERVATION ACT

THE NATIONAL REGISTER OF HISTORIC PLACES AND PROCEDURES FOR REGISTRATION

A. Introduction. In the National Historic Preservation Act of 1966, 80 Stat. 915, 16 U.S.C. 470, the Congress found and declared:

(a) That the spirit and direction of the Nation are founded upon and reflected in its historic past;

(b) That the historical and cultural foundations of the Nation should be preserved as a living part of our community life and development in order to give a sense of orientation to the American people.

(c) That, in the face of ever-increasing extensions of urban centers, highways, and residential, commercial, and industrial developments, the present governmental and nongovernmental historic preservation programs and activities are inadequate to insure future generations a genuine opportunity to appreciate and enjoy the rich heritage of our Nation; and

(d) That, although the major burdens of historic preservation have been borne and major efforts initiated by private agencies and individuals, and both should continue to play a vital role, it is nevertheless necessary and appropriate for the Federal Government to accelerate its historic preser-vation programs and activities, to give maximum encouragement to agencies and individuals undertaking preservation by private means, and to assist State and local governments and the National Trust for Historic Preservation in the United States to expand and accelerate their historic preservation. ervation programs and activities.

In order to accomplish these purposes, the National Historic Preservation Act provided for three significant innova-

tions: An expanded National Register of Historic Places, a program of grants-inaid for historic preservation, and an Advisory Council on Historic Preservation empowered to comment upon all undertakings licensed, assisted, or carried out by the Federal Government that have an effect upon properties in the National Register.

Official notice is hereby given to the public and government agencies of the opportunities and restrictions provided by the National Historic Preservation Act. Detailed administrative procedures for the program may be found in the manuals, "Policies and Procedures for Historic Preservation Grants-in-Aid," and "How to Complete National Register Forms" September 1972 (U.S. Depart-16 U.S.C. 470) the National Park Service, Washington, D.C.).

B. Expanding the National Register of Historic Places. The Act authorizes the Secretary of the Interior to expand and maintain a National Register of districts, sites, buildings, structures, and objects significant in American history, architecture, archeology, and culture. Previously, the National Register included only nationally significant properties that are historical or archeological units of the National Park System or that have been declared eligible for designation as National Historic Landmarks. Because they must meet exacting criteria of national significance, such properties are few in number. The National Historic Preservation Act of 1966 provides a means for States to nominate properties of State and local significance for placement in the National Register.

The following officials have been designated by their Governors to act as State Liaison Officers responsible for State activities under the National Historic Preservation Act:

#### STATE LIAISON OFFICERS

#### ALABAMA

Chairman, Alabama Historical Commission, State Department of Archives and History, 305 South Lawrence Street, Montgomery, AL 36104.

Director, Division of Parks, Department of Natural Resources, 323 East Fourth Avenue, Anchorage, AK 99501.

#### ARIZONA

Director, State Parks Board, 1688 West Adams, Phoenix, AZ 85007.

Director, Arkansas Department of Parks and Tourism, State Capitol, Room 149, Little Rock, Ark. 72201;

#### CALIFORNIA

Director, Department of Parks and Recreation, State Resources Agency, Post Office Box 2390, Sacramento, CA 95811.

#### COLOBADO

State Liaison Officer, State Historical Society, Colorado State Museum, 200 14th Avenue, Denver, CO 80203.

#### CONNECTICUT

Chairman, Connecticut Historical Commis-sion, 59 South Prospect Street, Hartford, CT 06103.

#### DELAWARE

Director, Division of Historical and Cultural Affairs, Department of State, Dover, Del.

Director, Division of Archives, History, and Records Management, Department of State, 401 East Gaines Street, Tallahansee, FL 32304.

#### GEORGIA

Director, Georgia Historical Commission, 116 Mitchell Street SW., Atlanta, GA 30303.

#### HAWAII

Chairman, Department of Land and Natural Resources, State of Hawaii, Post Office Box 621, Honolulu, HI 96809.

Director, Idaho Historical Society, 610 North Julia Davis Drive, Boise, ID 83706.

Director, Department of Conservation, 102 State Office Building, 400 South Spring Street, Springfield, IL 62706.

Director, Department of Natural Resources, State of Indiana, 615 State Office Building, Indianapolis, Ind. 42604.

Assistant State Archeologist, University of Iowa, Iowa City, Iowa 52240.

Executive Director, Kansas State Historical Society, 120 West 10th, Topeka, KS 66612.

#### KENTUCKY

Executive Director, Kentucky Heritage Commission, 401 Wapping Street, Frankfort. KY 40601.

#### LOUISIANA

Chairman, Louisiana Historical Preservation and Cultural Commission, Old State Capitol, North Boulevard, Baton Rouge, La. 70802.

#### MAINE

Director, Maine Historic Preservation Commission, 31 Western Avenue, Augusta, ME 04330.

#### MARYLAND

Director, Maryland Historical Trust, 2525 Riva Road, Annapolis, MD 21401.

## MASSACHUSETTS

Secretary of the Commonwealth, Chairman, Massachusetts Historical Commission, 40 Beacon Street, Boston, MA 02133.

#### MICHIGAN

Acting Deputy Director, Recreation, Department of Natural Resources, Stevens T. Mason Building, Lansing, Mich. 48926.

#### MINNESOTA

Director, Minnesota Historical Society, 690 Cedar Street, St. Paul, MN 55101.

#### MISSISSIPPI

Director, State of Mississippi, Department of Archives and History, Post Office Box 571. Jackson, MS 39205.

#### MISSOURI

Director, Missouri State Park Board, Post Office Box 176, 1204 Jefferson Building. Jefferson City, MO 65101.

#### MONTANA

Chief of Recreation and Parks Division, Department of Fish and Game, State of Montana, Mitchell Building, Helena, Mont. 59601.

#### NEHRARKA

Director, The Nebraska State Historical Society, 1500 R Street, Lincoln, NE 68508.

Administrator, Division of State Parks, 201 South Fall Street, Room 221, Nye Building Carson City, NV 89701.

#### NEW HAMPSHIRE

Commissioner, Department of Resources and Economic Development, 856 State House Annex, Concord, NH 03301.

Commissioner, Department of Environmental Protection, Post Office Box 1420, Trenton, NJ 08625.

#### NEW MEXICO

Acting State Planning Officer, State Capitol, Capitol Building, Santa Fe, N. Mex.

Commissioner of Parks and Recreation, Room 303, South Swan Street Building, Albany, N.Y. 12226.

#### NORTH CAROLINA

State Historian and Administrator, Office of Archives and History, Department of Art, Culture and History, 109 East Jones Street, Raleigh, NC 27602.

#### NORTH DAKOTA

Superintendent, State Historical Society of North Dakota, Liberty Memorial Building, Bismarck, N. Dak. 58501.

#### OHIO

Director, The Ohio Historical Society, Columbus, Ohio 43211.

#### OKLAHOMA

Fresident, Oklahoma Historical Society, 1108 Colcord Building, Oklahoma City, Okla. 73102.

Administrator of Highways, State Highway Division, 135 State Highway Building. Salem, Oreg. 97310.

#### PENNSYLVANIA

Deputy Executive Director, Pennsylvania Historical and Museum Commission, Willam Penn Memorial Museum and Archives Building, Box 1026, Harrisburg, PA 17108.

#### BHODE ISLAND

Director, Rhode Island Department of Com-munity Affairs, C.I.C. Building, 289 Promenade Street, Providence, RI 02908.

#### SOUTH CAROLINA

Director, State Archives Department, 1430 Senate Street, Columbia, SC 29211.

#### SOUTH DAKOTA

Director, W. H. Over Dakota Museum, The University of South Dakota, Vermillion, S. Dak. 57069.

#### TENNESSEE

Executive Director, Tennessee Historical Commission, State Library and Archives Building, Nashville, Tenn. 37219.

#### TEXAS

Enecutive Director, Texas State Historical Survey Committee, Post Office Box 12276, Capitol Station, Austin, TX 78701.

Director, Department of Development Services, 312 State Capitol Building, Salt Lake City, Utah 84102.

#### VERMONT

Director, Vermont Division of Historic Sites, Pavilion Building, Montpelier, Vt. 05602.

Executive Director, Virginia Historic Landmarks Commission, Room 1106, Ninth Street State Office Building, Richmond, Va. 23219.

#### WASHINGTON

Director, Washington State Parks and Bec-reation Commission, Post Office Box 1128, Olympia, WA 98504.

#### WEST VIRGINIA

Director, Department of Archives and History, 1800 Kanawha Boulevard East, Charleston, WV 25305.

Director, State Historical Society of Wisconsin, 816 State Street, Madison, WI 53706.

Director, Wyoming Recreation Commission, 604 East 25th Street, Box 309, Cheyenne, WY 82001.

#### DISTRICT OF COLUMBIA

Deputy Mayor, District of Columbia Gov-ernment, Washington, D.C. 20004.

#### COMMONWEALTH OF PUERTO RICO

Executive Director, Institute of Puerto Rican Culture, Apartado 4184, San Juan, P.R. 00905.

Acting Director, Department of Commerce, Government of Guam, Post Office Box 682, Agana, GU 96910.

Planning Director, Virgin Islands Planning Board, Charlotte Amalie, St. Thomas, V.I. 00810.

#### SAMOA

Executive Secretary, Environment Quality Commission, Office of the Governor, Pago Pago, American Samos 96920.

The State Liaison Officer supervises a professional survey staff in conducting a statewide historic sites survey. From the survey findings a comprehensive statewide historic preservation plan is prepared. The plan must be reviewed and approved by a high-level professional review committee. The State Liaison Officer, in accordance with the plan, may then nominate properties for inclusion in the National Register. The nominated properties which are approved by the National Park Service are entered in the National Register of Historic Places by the Director, Office of Archeology and Historic Preservation, National Park Service.

The following criteria shall be used by the States in evaluating properties for nomination to the National Register of Historic Places and by the National Park Service in reviewing State nominations.

## National Register Criteria of Evaluation

The quality of significance in American history, architecture, archeology, and culture is present in districts, sites, buildings, structures, and objects of State and local importance that possess integrity of location design, setting, materials, workmanship, feeling, and association, and:

1. That are associated with events that have made a significant contribution to the broad patterns of our history; or

2. That are associated with the lives of persons significant in our past; or

3. That embody the distinctive characteristics of a type, period, or method of construction, or that represent the work of a master, or that possess high artistic values, or that represent a significant and distinguishable entity whose components may lack individual distinction; or

4. That have yielded, or may be likely to yield, information important in pre-

history or history.

Criteria considerations. Ordinarily cemeteries, birthplaces, or graves of historical figures, properties owned by religious institutions or used for religious purposes, structures that have been moved from their original locations, reconstructed historic buildings, properties primarily commemorative in nature, and properties that have achieved significance within the past 50 years shall not be considered eligible for the National Register. However, such properties will qualify if they are integral parts of districts that do meet the criteria or if they fall within the following categories:

(a) A religious property depriving primary significance from architectural or artistic distinction or historical

importance.

(b) A building or structure removed from its original location but which is significant primarily for architectural value, or which is the surviving structure most importantly associated with a historic person or event.

(c) A birthplace or grave of a historical figure of outstanding importance if there is no appropriate site or building directly associated with his productive

(d) A cemetery which derives its primary significance from graves of persons of transcendent importance, from age, from distinctive design features, or from association with historic events.

(e) A reconstructed building when accurately executed in a suitable environment and presented in a dignified manner as part of a restoration master plan, and when no other building or structure with the same association has survived.

(f) A property primarily commemorative in intent if design, age, tradition, or symbolic value has invested it with its own historical significance.

(g) A property achieving significance within the past 50 years if it is of excep-

tional importance.

C. Grants for historic preservation. The National Historic Preservation Act also authorizes a program of grants-inaid to States for comprehensive statewide historic site surveys and preservation plans. Grants are also authorized to States, local governments, private organizations, and individuals for preservation projects in accordance with an approved statewide plan. All grants are made through the States. The State Liaison Officer may then distribute the funds to other approved public and private recipients. Funds may be used for acquisition, protection, rehabilitation, restoration, and reconstruction of properties included in the National Register of Historic Places.

[FR Doc.73-3423 Filed 2-27-73;8:45 am]

# ADVISORY COUNCIL ON HISTORIC PRESERVATION

#### NATIONAL REGISTER OF HISTORIC PLACES

Protection of Properties; Procedures for Compliance

Pursuant to the National Historic Preservation Act of 1966 (80 Stat. 915, 16 U.S.C. 470), the Advisory Council on Historic Preservation has undertaken steps to implement the purposes of that Act through the publication of procedures for compliance with section 106 of the Act and information to define the role and function of the Advisory Council. It is the purpose of this notice, through publication of the following procedures and information, to apprise the public, as well as governmental agencies, associations, and all other organizations and individuals interested in historic preservation, of the implementing actions that have been taken in order that the historic preservation responsibilities of Federal agencies and the Advisory Council may be met. Inquiries regarding the substance of, and compliance with, the procedures and information set forth in this notice should be directed to the Executive Secretary, Advisory Council on Historic Preservation, Suite 430, 1522 K Street NW., Washington, DC 20005.

THOMAS FLYNN, Executive Director, Advisory Council on Historic Preservation.

THE NATIONAL HISTORIC PRESERVATION ACT PROTECTION OF PROPERTIES IN THE NA-TIONAL REGISTER OF HISTORIC PLACES

Introduction. The National Historic Preservation Act of 1966 created the Advisory Council on Historic Preservation, an independent agency of the Executive branch of the Federal Government, to advise the President and Congress on matters involving historic preservation. Its members are the Secretary of the Interior, the Secretary of Housing and Urban Development, the Secretary of the Treasury, the Secretary of Commerce, the Attorney General, the Secretary of Transportation, the Secretary of Agriculture, the Administrator of the General Services Administration, the Secretary of the Smithsonian Institution, the Chairman of the National Trust for Historic Preservation, and 10 citizen members selected on the basis of their outstanding service in the field of historic preservation.

The Council is authorized to review and comment upon undertakings carried out, licensed, or financially assisted by the Federal Government which have an effect upon properties listed on the National Register; to recommend measures

to coordinate activities of Federal, State, and local agencies and private institutions and individuals relating to historic preservation; and to secure from the appropriate Federal agencies certain information necessary to the performance of these duties.

#### I. PROCEDURES FOR COMPLIANCE WITH SECTION 106

The Council exercises an important function by reviewing and commenting upon undertakings carried out, licensed, or financially assisted by the Federal Government when the undertaking will affect a property listed on the National Register. This authority derives from section 106 of the National Historic Preservation Act, which provides that:

The head of any Federal agency having direct or indirect jurisdiction over a proposed Federal or federally assisted undertaking in any State and the head of any Federal department or independent agency having authority to license any undertaking shall, prior to the approval of the expenditure of any Federal funds on the undertaking or prior to the issuance of any license, as the case may be, take into account the effect of the undertaking on any district, site, building, structure, or object that is included in the National Register. The head of any such Federal agency shall afford the Advisory Council on Historic Preservation established under Title II of this Act a reasonable opportunity to comment with regard to such undertaking.

The Advisory Council desires to provide maximum assistance to Federal agencies in connection with section 106. Normally the Council anticipates that its comments will be required in only the most complex situations, and it requests that Federal agencies fulfill their obligations under section 106 by the use of the following procedures:

PROCEDURES FOR COMPLIANCE WITH SEC-TION 106 NATIONAL HISTORIC PRESERVA-TION ACT OF 1966

The Advisory Council on Historic Preservation hereby establishes the following procedures for agencies of the Federal Government having direct or indirect jurisdiction or authority over a Federal or federally financed or licensed undertaking for compliance with section 106 of the National Historic Preservation Act of 1966.

A. Definitions. As used in these procedures:

1. "National Historic Preservation Act" means Public Law 89-665, approved October 15, 1966, an "Act to establish a program for the preservation of additional historic properties throughout the Nation and for other purposes," 80 Stat. 915, 16 U.S.C. 470, hereinafter referred to as "the Act."

 "Undertaking" means any Federal action, activity, or program, or the approval, sanction, assistance, or support of any other action, activity, or program, such as the issuance of a license or permit, the granting of funds, or the development or funding of master or regional plans.

3. "National Register" means the National Register of Historic Places, which is a register of districts, sites, buildings, association with historic events.

structures, and objects, significant in American history, architecture, archeology, and culture, maintained by the Secretary of the Interior under authority of section 2(b) of the Historic Sites Act of 1935 (49 Stat. 666, 16 U.S.C. 461) and section 101(a) (1) of the National Historic Preservation Act. The National Register is published in its entirety in the Federal Registers each year in February. Addenda are published monthly.

4. "National Register Property" means a district, site, building, structure, or object, listed in the National Register, 5. "National Register Criteria" means

5. "National Register Criteria" means the following criteria established by the Secretary of the Interior for use in evaluating and determining the eligibility of properties for listing in the National Register:

The quality of significance in American history, architecture, archeology, and culture, is present in districts, sites, buildings, structures, and objects of State and local importance that possess integrity of location, design, setting, materials, workmanship, feeling and association and:

a. That are associated with events that have made a significant contribution to the broad patterns of our history; or

 b. That are associated with the lives of persons significant in our past; or

c. That embody the distinctive characteristics of a type, period, or method of construction, or that represent the work of a master, or that possess high artistic values, or that represent a significant and distinguishable entity whose components may lack individual distinction: or

tion; or d. That have yielded, or may be likely to yield, information important in prehistory or history.

Criteria considerations. Ordinarily cemeteries, birthplaces, or graves of historical figures, properties owned by religious institutions or used for religious purposes, structures that have been moved from their original locations, reconstructed historic buildings, properties primarily commemorative in nature, and properties that have achieved significance within the past 50 years shall not be considered eligible for the National Register. However, such properties will qualify if they are integral parts of districts that do meet the criteria or if they fall within the following categories:

 A religious property deriving primary significance from architectural or artistic distinction or historical importance.

(2) A building or structure removed from its original location but which is significant primarily for architectural value, or which is the surviving structure most importantly associated with a historic person or event.

(3) A birthplace or grave of a historical figure of outstanding importance if there is no appropriate site or building directly associated with his productive

(4) A cemetery which derives its primary significance from graves of persons of transcendent importance, from age, from distinctive design features, or from

(5) A reconstructed building when accurately executed in a suitable environment and presented in a dignified manner as part of a restoration master plan, and when no other building or structure with the same association has survived.

(6) A property primarily commemorative in intent if design, age, tradition, or symbolic value has invested it with its

own historical significance.

(7) A property achieving significance within the past 50 years if it is of excep-

tional importance.

5. "Criteria for Effect" means the following criteria established by the Advisory Council on Historic Preservation for use in determining the effect of an undertaking upon a National Register

property:

A federally financed or licensed undertaking shall be considered to have an effect on a National Register listing (districts, sites, buildings, structures, and objects, including their settings) when any condition of the undertaking causes or may cause any change in the quality of the historical, architectural, archeological, or cultural character that qualified the property under the National Register criteria for listing in the National Register.

Generally, adverse effects occur under conditions which include but are not

a Destruction or alteration of all or

part of a property; b. Isolation from or alteration of its

surrounding environment;

- c. Introduction of visual, audible, or atmospheric elements that are out of character with the property and its
- "Agency Official" means the head of the Federal Agency having responsibility for the undertaking or a subordinate employee of the Federal Agency to whom authority with respect to the evaluation of the effect of the proposed undertaking has been delegated.

8. "Executive Director" means the Executive Director of the Advisory Council on Historic Preservation established by Section 205 of the Act, or his designated

representative.

"State Linison Officer" means the official within each State, authorized by the State at the request of the Secretary of the Interior, to act as liaison for purposes of implementing the Act, or his

designated representative.

B. Agency procedures-1. Consideration of effect. At the earliest stage of planning or consideration of a proposed undertaking, including master and regional planning, the Agency Official shall: (a) Consult the National Register to determine if a National Register property is involved in the undertaking; and (b) upon finding involvement, apply the "Criteria for Effect." Upon applying the criteria and finding no effect, the undertaking may proceed.

2. Effect established. Upon finding that the undertaking will have an effect upon a National Register property, the Agency Official shall; (a) Notify the State Liaison Officer and the Executive Director; and (b) in joint consultation with them, determine whether or not the effect will be adverse.

3. Finding of no adversity. Upon finding the effect not to be adverse, the Agency Official, the State Liaison Officer and the Executive Director shall execute a joint memorandum acknowledging no adversity and forward the document to the Chairman of the Advisory Council for review pursuant to section C(1).

4. Finding of adversity. If any of the consulting parties find the effect to be adverse, the Agency Official shall consult further with the State Liaison Officer and the Executive Director to determine whether there is a feasible and prudent alternative to remove or satisfactorily mitigate the adverse effect.

5. Removal of adversity. If the Agency Official, the State Liaison Officer, and the Executive Director select and unanimously agree upon a feasible and prudent alternative to remove the adverse effect of the undertaking, they shall execute a joint memorandum acknowledging no adversity. This document shall be forwarded to the Chairman of the Advisory Council for review pursuant to section C(1).

6. Mitigation of adversity. If the consulting parties are unable to unanimously agree upon a feasible and prudent alternative to remove the adversity, the Agency Official shall consult with the State Liaison Officer and the Executive Director to determine whether there is a feasible and prudent alternative to satisfactorily mitigate the adverse effect of the undertaking. Upon finding and unanimously agreeing to such an alternative, they shall execute a joint memorandum acknowledging satisfactory mitigation of effect. This document shall be forwarded to the Chairman of the Advisory Council for review pursuant to section C(1).

7. Failure to remove or mitigate adversity. Upon the failure of the consulting parties to find and unanimously agree upon a feasible and prudent alternative to remove or satisfactorily mitigate the adverse effect, the Agency Official shall delay further processing of the undertaking and provide written notice affording the Advisory Council an opportunity to comment upon the proposed undertaking. Such notice shall include a record of the status of the proposal in the planning and funding sequence and an account of actions taken in accordance with the Procedures for Compliance. Upon request, the Agency Official shall submit a report of the undertaking to the Advisory Council.

C. Council procedures-1. Review of

joint memorandum. Upon receipt from the Agency Official of a joint memorandum acknowledging either no adversity or satisfactory mitigation of effect, the Chairman of the Council shall review the content of the document. Unless the Chairman, or in his absence a citizen member of the Council appointed by the membership for this purpose, shall notify the Agency Official that the matter has been placed on the agenda of the Council for final review and comment, the joint memorandum shall become final in 30 days and the undertaking may proceed.

The Chairman, or in his absence the Cruncil's appointee, may waive all or part of the 30-day review period by notice to the Agency Official, at which time the joint memorandum shall become final and the undertaking may proceed.

2. Preliminary action on notice affording opportunity for comment. Upon receipt of a written notice from an agency affording the Advisory Council an opportunity to comment pursuant to section B(7) of these procedures, the notice shall be acknowledged and a 30-day review period instituted during which:

a. It shall be determined whether the Procedures for Compliance have been

observed:

b. The Federal Agency, the State Liaison Officer and the Executive Director shall provide such information as may be

requested by the Council; and

c. The Chairman, or in his absence the Council's appointee under section C(1). shall determine whether or not the Council will comment. If the Council decides not to comment, the undertaking may proceed.

3. Decision to comment. Upon determination to comment upon an under-

taking, the Council shall:

a. Schedule the matter for consideration at a regular meeting no less than 60 days from the date the notice was received, or in exceptional cases, schedule the matter for consideration in an unassembled or special meeting;

b. Notify the Federal Agency of the date on which comments will be consid-

ered; and

c. Authorize preparation of a section

106 report.

4. Content of section 106 report. For purposes of arriving at comments under section 106 of the Act, the Advisory Council prescribes that certain reports be made available to it and accepts reports and statements from other interested parties. Specific informational requirements are enumerated below. Generally, the requirements represent an explication or elaboration of principles contained in the "Criteria for Effect." The Council notes, however, the Act recognizes that historical and cultural re-sources should be preserved "as a living part of our community life and development." Consequently, in arriving at final comments, the Council considers those elements in an undertaking that have relevance beyond historical and cultural concerns. To assist it in weighing the public interest, the Council welcomes information not only bearing upon physical, sensory, or esthetic effects but information concerning economic, social, and other benefits or detriments that will result from the undertaking.

5. Elements of the section 106 report. The report on which the Council relies

for comment shall consist of:

a. A report from the Executive Director to include a verification of the legal and historical status of the National Register property; an assessment of the historical, architectural, archeological, or cultural significance of the National Register property; a statement indicating the special value of features to be most affected by the undertaking; an evaluation

of the total effect of the undertaking upon the National Register property; and a critical review of any known feasible and prudent alternatives.

b. A report from the Federal Agency requesting comment to include a general discussion of the proposed undertaking; when appropriate, an account of the steps taken to comply with section 102(2)(A) of the National Environmental Policy Act of 1969 (83 Stat. 852, 42 U.S.C. 4332); an evaluation of the effect of the undertaking upon the National Register property. with particular reference to the impact on the historic scene; steps taken or proposed by the agency to take into account or minimize the effect of the undertaking; a discussion of alternatives, and, if applicable and available, a copy of the draft of the preliminary environmental impact statement prepared in compliance with section 102(2)(C) of the National Environmental Policy Act of 1969.

c. A report from any other Federal Agency having under consideration a plan or undertaking that will concurrently or ultimately affect the National Register property, including a general description of the plan or undertaking and a discussion of the effect the undertaking under consideration by the Council will have upon such proposals.

d. A report from the State Liaison Officer to include an assessment of the significance of the National Register property: an identification of features of special value; an evaluation of the effect of the undertaking upon the National Register property and its specific components; a consideration of known alternatives; a discussion of present or proposed participation of State and local agencies or organizations in preserving or assisting in preserving the National Register property; an indication of the support or opposition of units of government and public and private agencies and organizations within the State; and the recommendations of his office.

e. Other pertinent reports, statements, correspondence, transcripts, minutes, and documents, received by the Council from any and all parties, public or private.

6. Report by recipient or potential recipient. When the Federal Agency requests comment upon an application for funds, a grant, or license or some other form of Federal approval, sanction, assistance, or support, the Council will welcome the submission and presentation of a report by the applicant or potential recipient. Arrangements for the submission and presentation of reports by applicants or potential recipients should be made through the Federal Agency having jurisdiction in the matter.

7. Coordination of section 106 reports and statements. a. In considerations involving, either directly or indirectly, more than one Federal department, the agency requesting comment shall act as a coordinator in arranging for a full assessment and discussion of all interdepartmental facets of the problem and prepare a record of such coordination to be made available to the Council.

b. The Council may request the State Liaison Officer or other State officials to accept the responsibility for notifying appropriate governmental units and public and private organizations within the State of the pending comments of the Council, and to coordinate the presentation of written statements to the Council.

NOTICES

8. Council meetings. The Council will not hold formal hearings on section 106 matters. All meetings will be open except as otherwise ordered by the Chairman. Reports and statements will be presented to the Council in open session in accordance with a prearranged agenda and considered by the Council in executive session for the purpose of preparing comments. Regular meetings of the Council occur on the first Wednesday and Thursday of February, May, August, and November.

9. Oral statements to the Council. A schedule shall provide for oral statements from the Executive Director; the referring Federal Agency presently or potentially involved; the recipient or potential recipient; the State Liaison Officer; and representatives of national, State, or local units of government and public and private oragnizations. The Council requests that parties wishing to make oral remarks submit written statements of position in advance to the Council staff

10. Comments by the Council. The comments of the Council shall take the form of a three-part statement, including an introduction, findings, and a conclusion. The statement shall include notice to the Federal Agency of the report required under section C(11) of these procedures. Comments shall be made to the head of the Federal Agency requesting comment or having responsibility in the matter. Immediately thereafter, the comments of the Council will be forwarded to the President and the Congress as a special report under authority of section 202(b) of the Act and published as soon as possible in the FEDERAL REGISTER.

11. Report of agency action in response to Council comments. When a final decision on the undertaking is reached by the Federal Agency, the Agency Official shall submit a written report to the Council containing: (a) A description of actions taken by the Federal Agency subsequent to the Council's comments; (b) a description of actions taken by other parties pursuant to the actions of the Federal Agency; and (c) the ultimate effect of such actions on the National Register property involved. The Council may request supplementary reports if nature of the undertaking requires them.

12. Records of the Council. The records of the Council shall consist of an oral transcript of the proceedings at each meeting, the section 106 report prepared by the Executive Director, and all other reports, statements, transcripts, correspondence, and documents received. Records shall be maintained in the Office of the Council.

13. Continuing review jurisdiction. When the Council has formally commented pursuant to sections C(2) through C(10) or has approved a joint memorandum pursuant to section C(1) concerning an undertaking, such as a master plan, which by its nature requires subsequent action by the Federal Agency, the Council will consider its comments or approval to extend only to the undertaking as reviewed. The Agency Official shall insure that subsequent action related to the undertaking is submitted to the Council for review in accordance with these procedures when that action is found to have an effect on a National Register property.

#### II. OTHER POWERS OF THE COUNCIL

A. Comment or report upon non-Federal undertaking. The Council will exercise the broader advisory powers, vested by section 202(a) (1) of the Act, to comment or report upon a non-Federal undertaking that will adversely affect a National Register property or any other property determined by the Secretary of the Interior to meet the National Register criteria: (1) Upon request from the President of the United States, the President of the U.S. Senate, or the Speaker of the House of Representatives, or (2) when agreed upon by a unanimous vote of the members of the Council.

B. Comment or report upon Federal undertaking in special circumstances. The Council will exercise its broader advisory powers by commenting to Federal agencies in certain special situations even though written notice that an undertaking will have an effect has not been received. For example, the Council may choose to comment in situations where an objection is made to a Federal Agency finding of "no effect."

The following properties were listed on the National Register as of February 1. 1973. Those which are marked by an asterisk have been designated National Historic Landmarks by the Secretary of the Interior.

#### NATIONAL REGISTER ENTRIES ALAHAMA

#### Raldwin County

Gasque vicinity, \*Fort Morgan, western terminus of Alabama 180. Tensaw vicinity, Fort Mims Site, Sec. 46, R. 2

E. T. 3 N.

#### Barbour County

Eufaula, Bray-Barron Home, North Eufaula Avenue.

Eufaula, Cato House, 823 West Barbour Street.

Eufaula, Drewry-Mitchell-Moorer House, 640

North Eufaula Avenue. Eufaula, Fendall Hall, Barbour Street. Eufaula, Kendall Manor, 534 West Broad Street.

McNab Bank Building, Broad Eufaula.

Eufaula, Sheppard Cottage, East Barbour, Eufaula, Shorter Mansion, 340 North Eufaula Street

Eufaula, Sparks, Governor, House (H. C. Hart Avenue.

House), 257 Broad Street. Eufaula, The Tavern (River Tavern), 105 Riverside Drive.

Eufaula, Wellborn (Welborn) House, Livingston Avenue.

#### Blount County

Onsonta vicinity, Horton Mill Covered Bridge, 5 miles north of Oneonta on Route 3,

#### Calhoun County

Jacksonville, Francis, Dr. J. C., Office, 100 Gayle Street.

#### Cheroke County

Cedar Bluff vicinity, Cornwall Furnace, 2 miles north of Cedar Bluff.

Figrence vicinity, \*Wilson Dam, Tennessee River, on Alabama 133 (also in Lauderdale County).

Tuscumbia, Joy Green (Helen Keller Birthplace), 300 West North Common.

#### Dallas County

Selma, Morgan, John Tyler, House, 719 Tremont

Selma, Water Avenue Historic District, Water Avenue.

#### De Kalb County

Fort Payne, Alabama Great Southern Rail-Passenger Depot, Northeast Fifth

Fort Payne, Fort Payne Opera House, 510 Gault Avenue, North.

#### Elmore County

Wetumpka vicinity, \*Fort Toulouse, 4 miles southwest of Wetumpka at confluence of the Coosa and Tallapoosa rivers.

#### Greene County

Eutaw, Coleman-Banks House, 430 Springfield Road.

Eutaw, Greene County Courthouse, Court-

house Square.
Forkland vicinity, Rosemount, 1 mile northwest of Forkland.

### Hale County

Moundville vicinity, \*Moundville Site, 1 mile west of Moundville on County Route 21.

## Jackson County

Bridgeport vicinity, Russell Cave National Monument, 8 miles west of Bridgeport via U.S. 72 and County Routes 91 and 75.

#### Jefferson County

Bessemer, The McAdory House, 214 Eastern Valley Road.

Birmingham, Arlington (Mudd-Munger Home), 331 Cotton Avenue SW.

Birmingham, Sloss Blast Furnace Site, First Avenue at 32d Street.

#### Lauderdale County

Plorence, Karsner-Carroll House, 303 North Pine Street.

\*Wilson Dam (see Colbert County).

#### Lee County

Auburn vicinity, Noble Hall (Frazier-Brown House), Shelton Mill Road, 3 miles north of Auburn.

## Limestone County

Belle Mina vicinity, Belle Mina, south of Belle Mina on the Mooresville-Elkton Road.

Mooreaville, Mooresville.

#### Loundes County

Hayneville, Lowndes County Courthouse, Washington Street.

#### Macon County

Tuskegee vicinity, \*Tuskegee Institute, 1 mile northwest of Tuskegee on U.S. 80.

#### Madison County

830 Church Street.

Huntsville, Twickenham Historic District.

#### Marengo County

Dayton vicinity, Half-Chance Bridge, Sec. 32, T. 16 N., R. 4 E.

Demopolis, Bluff Hall, 405 North Commissioners Avenue.

Demopolis, Gaineswood, 805 South Cedar Street

Demopolis, White Bluff, Arch Street.

#### Mobile County

Mobile, Barton Academy, 504 Government Street.

Mobile, Bishop Portier Home, 307 Conti Street

Mobile, Bragg-Mitchell House, 1906 Springhill Avenue.

Mobile, Church Street East Historic District. Mobile, City Hell, 111 South Royal Street. Mobile, De Tonti Square Historic District. Mobile, Fort Condé-Charlotte, within an area

bounded roughly by Emanuel, Theater, Royal, and Church Streets, and extending slightly north of Church Street.

Mobile, Georgia Cottage, 2564 Springhill Avenue.

Mobile, Horst, Martin, House, 407 Conti Street.

Mobile, Oakleigh, 350 Oakleigh Street. Mobile, Old City Hospital, 900-950 St. Anthony Street.

Mobile, Semmes, Raphael, Home, 804 Government Street

Mobile, Washington Square Historic District (Oakleigh Garden Historic District).

## Montgomery County

Montgomery, \*Alabama State Capitol (First Confederate Capitol), Goat Hill, east end of Dexter Avenue.

Montgomery, Governor's Mansion, 1142 South Perry Street

Montgomery, The Murphy House, 22 Bibb Street.

Montgomery, Ordeman-Shaw Historic District, bounded on the west by a line midway between McDonough and Hull Streets; on the north by Randolph Street; on the east by a line midway between Hull and Decatur Streets (to Jefferson Street) and Decatur Street; and on the south by Madison Avenue.

Montgomery, Perry Street Historic District, bounded roughly by McDonough on the east, Sayre on the west, Washington on the north, and Donaldson on the south.

Montgomery, Semple House, 725 Monroe Street.

Montgomery, Winter Building, 2 Dexter Avenue.

## Morgan County

State Bank Building, Decatur Decatur. Branch, 925 Bank Street NE. Somerville, Somerville Courthouse.

#### Russell County

Fort Mitchell vicinity, Fort Mitchell Site, north of Fort Mitchell.

Holy Trinity vicinity, \*Apalachicola Fort, 1.5 miles east of Holy Trinity on Chattahoochee River.

#### St. Clair County

Ohatchee vicinity, Fort Strother, approxi-mately 3 miles west of Ohatchee on Coosa River.

#### Shelby County

Montevallo, Mansion House, campus of the University of Montevallo.

#### Sumter County

Livingston, Sumter County Courthouse.

#### Talladega County

Huntsville, Southern Railway System Depot, Talladega, Talladega Court House Square Historic District.

Talladega vicinity, \*Curry, J. L. M., Home, 3 miles northeast of Talladega on Alabama

#### Tallanoosa County

Dadeville vicinity, Horseshoe Bend National Military Park, Tallapoosa River, 12 miles north of Dadeville on Alabama 49.

#### Tuscaloosa County

Abernant vicinity, Tannchille Furnace, sec. 33, R. 5 W., T. 20S. Northport, Shirley, James, House, 512 Main

Avenue.

Tuscaloosa, Collier-Overby House, southeast corner of Ninth Street and 21st Avenue. Tuscaloosa, Friedman Civic and Cultural

Center, 1010 Greensboro Avenue.

Tuscaloosa, Gorgas-Manly Historic District, bounded approximately by Seventh and Eighth Avenues, Capstone Drive, and the street 1 block south of Third.

Tuscaloosa, Jemison-Vandegraaff House, 1305 Greensboro Avenue.

Tuscaloosa, President's Mansion, University of Alabama campus.

University, The Old Observatory, north of University Boulevard.

#### Walker County

Cordova vicinity, Gilchrist House, 12 miles southwest of Cordova on the Pleasantfield-Evansbridge Road

#### Washington County

St. Stephens vicinity, Site of Old St. Ste-phens, northeast of St. Stephens and bounded on the north by cement excava-tions, on the east by the Tombigbee River, on the south by woodland, and on the west by woodland and pasture.

#### ALASKA

#### Interior District

Eagle, Eagle Historic District, left bank of the Yukon River at the mouth of Mission Creek; secs. 24, 25, 36, T. 1 S., R. 32 E., secs. 19, 30, 31, T. 1 S., R. 33 E., sec. 1, T. 2 S., R.

32 E., secs. 4, 5, 6, T. 2 S., R. 33 E.
Fairbanks, George C. Thomas Memorial Library, 901 1st Avenue.
Pairbanks, Nemana (steamer), Alaskaland.
Flaxman Island, Leffinguell Camp, Arctic coast, 58 miles west of Barter Island.

Paxson vicinity (also in South Central Dis-trict, Tangle Lakes Archeological District, Denali Highway, western boundary is 40 miles west of Paxson.

#### Northwestern District

Barrow vicinity, \*Birnirk Site, 5 miles north-

east of Barrow. Cape Denbigh Peninsula, \*Iyatayet Site, Norton Sound.

Cape Prince of Wales vicinity, \*Wales Sites, adjacent to Cape Prince of Wales on Seward Peninsula.

Kiana vicinity, Onion Portage Archeological

District, east of Klana on the Kobuk River. Nome vicinity, \*Anvil Creek Gold Discovery Site, 4.25 miles north of Nome on Seward Peninsula at Anvil Creek

Point Hope Peninsula, \*Ipiutak Site, tip of Point Hope lat. 68°20' N., long. 167°50' W. St. Lawrence Island, \*Gambell Sites, Northwest Cape.

#### South Central District

Dutch Harbor, Unalaska Island, \*Church of the Holy Ascension, Unalaska.

Hope, Hope Historic District.

Kenal, \*Church of the Assumption of the Virgin Mary, east shore of Cook Inlet.

Kodiak, Kodiak Island, \*Erskine House (Baranov Warehouse), Main Street and Mission

Kodiak Island, Three Saints Bay Archeologi-cal Site, north of Cape Kasisk, T. 35 S., R. 27 W.

Kodiak vicinity, Fort Abercrombie State Historic Site, Kodiak Island.

Nikolski vicinity, \*Chaluka Site, Umnak Island, Aleutian Islands.

Pribilof Islands, St. Paul Island, \*Fur Seal

Rookeries. Rip Rock vicinity, Hawkins Island, \*Palugvik

Site, 3.75 miles east of Rip Rock on Prince William Sound.

Tangle Lakes Archeological District

(see Interior District). Yukon Island, \*Yukon Island Main Site, Kachemak Bay, Cook Inlet.

#### Southeastern District

Fort William H. Seward, Port Haines. Chilkoot.

Ketchikan, Alaska Totems, between Park and Deermont Avenues.

Ketchikan vicinity, Totem Bight State Historic Site, west coast of Revillagigedo Island.

Metlakatla, Duncan, Father William, House, Fifth Avenue and Atkinson Street

Sitka, Alaska Native Brotherhood Hall, Sitka

Camp No. 1; Katlean Street. tka, \*American Flag Raising Site, Castle HIII.

Sitka, \*Russian Mission Orphanage, Lincoln and Monastery Streets.

Sitka, \*St. Michael's Cathedral, Lincoln and Maksoutoff Streets.

Sitka, Sheldon Jackson Museum, Lincoln Street

Sitka, Baranof Island, Sitka National Monu-

ment.

Sitka vicinity, \*Old Sitka Site, 6 miles north of Sitka on Starrigavan Bay. Skagway and vicinity, \*Skagway Historic District and White Pass, head of Talya Inlet on Lynn Canal.

Wrangell, Chief Shakes State Historic Site, Shakes Island.

Yakutat vicinity, New Russia Archeological Site, southwest of Yakutat on Phipps Peninsula.

#### Southwestern District

Aleutians, Ananiuliak Island Archeological District, lat. 53° N., long. 168°50° W. Eklutna, Old St. Nicholas Russian Orthodox

Church, Eklutna Village Road,

#### AMERICAN SAMOA

Pagotogo, Navy Building 43. Pagotogo, Navy Building 38.

#### Western Samoa

Afao Village vicinity, Atauloma Girls School, Leone Village vicinity, Fagalele Boys School,

#### Tutuila Island

Pago Pago, Government House, Togotogo Ridge.

#### ABIZONA

#### Apache County

Chinle, Canyon de Chelly National Monument, east side of Chinle.

Ganado, Hubbell Trading Post National Historic Site, west side of Ganado.

Springerville vicinity, \*Casa Malpais Site, 2 miles north of Springerville.

#### Cochise County

Bisbee, Phelps Dodge General Office Building, Copper Queen Plaza, Intersection of

Main Street and Brewery Gulch.
Bisbee vicinity, Coronado National Memorial,
30 miles southwest of Bisbee via Arizona

92 and secondary road.
Bisbee vicinity, \*Lehner Mammoth-Kill Site,
10 miles west of Bisbee.

Bowle vicinity, Fort Bowle National Historic Site, 13 miles south of Bowle,

Douglas vicinity, \*Double Adobe Site, 12 miles northwest of Douglas on the west bank of Whitewater Creek.

Douglas vicinity, \*San Bernardino Ranch, 17 miles east of Douglas on the international boundary.

Fairbank vicinity, Quiburi, north of Fairbank.

Tombstone, St. Paul's Episcopal Church, Safford and Third Streets.

Tombstone, Tombstone City Hall, 315 East Fremont Street.

Tombstone, Tombstone Courthouse (Cochise County Courthouse), 219 East Toughnut. Tombstone, \*Tombstone Historic District.

Flagstaff vicinity, \*Lowell Observatory, 1 mile west of Flagstaff on Mars Hill.

Flagstaff vicinity, \*Merriam C. Hart, Base Camp Site, 20 miles northwest of Flagstaff, at Little Springs private enclave in Coconino National Forest.

Fingstaff vicinity, Walnut Canyon National Monument, 8 miles east of Flagstaff on U.S.

Flagstaff vicinity, Wupatki National Monu-ment, 30 miles north of Flagstaff off U.S. 89

Winona vicinity, \*Winona Site, 5 miles northeast of Winona on U.S. 66, Coconino National Forest.

#### Gila County

Globe vicinity, \*Roosevelt Dam, Salt River, 31 miles northwest of Globe on Arizona 88 (also in Maricopa County).

Globe vicinity, Tonto National Monument, 28 miles northwest of Globe on Arizona 88. Whiteriver vicinity, \*Kinishba Ruins, miles west of Whiteriver via Arizona 73 and secondary road.

#### Graham County

Bonita vicinity, "Sierra Bonita Ranch, southwest of Bonita.

Morenci vicinity, \*Point of Pines, 30 miles northwest of Morenci, San Carlos Indian Reservation.

#### Maricopa County

Gila Bend vicinity, Fortaleza, Gila Bend

Indian Reservation.
Gila Bend vicinity, \*Gatlin Site, 3 miles north of Gila Bend.

Phoenix, \*Hohokam-Pima Irrigation Sites, Park of the Four Waters.
Phoenix, \*Pueblo Grande Ruin, Washington

Avenue, Pueblo Grande City Park.
Phoenix, Rosson, Dr. Ronald, House, 139

North Sixth Street.

\*Roosevelt Dam (see Gila County)

Tempe, Farmer-Goodwin House, 820 Farmer Avenue. Mohave County

Fredonia vicinity, Pipe Spring National Mon-ument, 15 miles southwest of Fredonia.

#### Navajo County

Kayenta vicinity, Navajo National Monu-

ment, 30 miles southwest of Kayenta. Keams Canyon vicinity, \*Awatovi Ruins, 8 miles south of Keams Canyon, Hopi Indian Reservation.

Oraibi vicinity, \*Old Oraibi, 3 miles west of Oraibi on Arizona 264, Hopi Indian Reservation.

Snowflake, Flake, James M., Home, southwest corner of Stinson and Hunt Streets.

Snowflake, Smith, Jesse N., Home (Pioneer

Memorial Home), 203 West Smith Avenue.

#### Pima County

Santa Rosa vicinity, \*Ventama Cave, 11 miles west of Santa Rosa, Papago Indian Reservation.

Tucson, Cordova House, 173-177 North Meyer Avenue

Tucson, El Tiradito (Wishing Shrine), 221 South Main.

Tucson, Fremont House, 145-153 South Main Street

Tucson, The Old Adobe Patio (Charles O. Brown House), 40 West Broadway. Tucson, Old Main, University of Arizona

campus. Tucson vicinity, \*Desert Laboratory, west of

Tucson off West Anklam Road Tucson vicinity, \*San Xavier del Bac, 9 miles south of Tucson via Mission Road.

#### Pinal County

Chandler vicinity, \*Snaketown, 12 miles southwest of Chandler, Gila River Indian Reservation.

Coolidge vicinity, Casa Grande Ruine Na-tional Monument, 2 miles north of Coolidge on Arizona 87.

Florence vicinity, Adamsville Ruin, 3.5 miles southwest of Florence on Arizona 287,

#### Santa Cruz County

Nogales vicinity, Calabasas, north of Nogales on the east bank of the Santa Cruz River, Nogales vicinity, Guevavi Mission Ruins, approximately 6 miles above the international boundary.

Nogales vicinity, Tumacacori National Monument, 18 miles north of Nogales on Interstate 19.

Tubac, Old Tubac Schoolhouse.

Tubac, Tubac Presidio, Broadway and River Road.

#### Yavapai County

Camp Verde, Fort Verde District, bounded by Hance Street on the north, Coppinger Street on the east, and Woods Street on the west

Clarkdale vicinity, Tuzigoot National Monu-

ment, 2 miles east of Clarkdale.
Fingstaff vicinity. Montesuma Castle National Monument, 40 miles south of Fingstaff on Interstate 17.

Jerome, \*Jerome Historic District.

Prescott, Old Governor's Mansion, 400 block of West Gurley.

#### Yuma County

Ehrenberg vicinity, Old La Paz (Lagund de La Paz), northeast of Ehrenberg on the Colorado River Indian Tribas Reservation. Parker vicinity, Old Presbyterian Church (Mojave Indian Presbyterian Mission Church), southwest of Parker on Second

Yuma, \*Yuma Crossing and Associated Sites, banks of the Colorado River (also in Imperial County, Calif.) .

#### ARKANNAS

#### Arkansas County

Gillett vicinity, Arkansas Post National Mcmorfal, 8 miles southeast of Gillett on Arkansas 1 and 169.

#### Benton County

Pea Ridge, Pea Ridge National Military Park

#### Carroll County

Eureka Springs, Eureka Springs Historic District, enclosed by a rectangle, the coordinates of which are on the northwest corner latitude 36'24'42" N., longitude 93'44'54" W., on the northeast corner latitude 36°24'42" N., longitude 93°43'42" W., on the southeast corner latitude 36°23'30" N., longitude 36°23'30" N., longitude 93°44'54" W.

#### Clark County

Arkadelphia, Magnolia Manor, on Arkansas

#### Cleveland County

Fordyce vicinity, Mark's Mill Battlefield Park, intersection of Arkansas 8 and 97.

#### Columbia County

Bussey vicinity, Frog Level, SE¼ NW¼ sec. 11, T. 17 S., R. 22 W.

#### Crawford County

Van Buren, Drennen-Scott House, Drennen Reserve, North Third Street.

#### Cross County

Parkin vicinity, \*Parkin Indian Mound, north edge of Parkin,

#### Drew County

Selms, Selma Methodist Church, NW1/4 SW1/4 SE1/4 sec. 36, T. 11 S., R. 5 W.

#### Grant County

Leola vicinity, Jenkin's Ferry Battleground State Park, northeast of Leola on Arkansas

### Hempstead County

Washington, Confederate State Capitol (The

Hempstead County Courthouse).
Washington, Royston, Grandison D., House,
Alexander Street, 200 feet southwest of
Columbus Street (Arkansas 4) and approximately 450 feet southeast of Old Milli-

tary Road (Arkansas 195).
Washington, Washington Historic District,
boundaries correspond to original 1824 plat of Washington.

#### Independence County

Batesville, Garrott House (Case-Maxfield House), 561 East Main Street. Batesville, Morrow Hall, Seventh and Boswell

Streets.

### Jackson County

Jacksonport, Jacksonport State Park, 10cated between Avenue Main, and Dillard Streets, and the White River.

#### Jefferson County

Pine Bluff, Du Bocage, 1115 West Fourth Street.

Pine Bluff, Hudson-Grace-Borreson House, 716 West Barraque.

### Lawrence County

Powhatan, Powhatan Courthouse.

### Lee County

Blackton vicinity, Louisiana Purchase Survey Marker, southeast of Blackton at the corner of the three counties (also in Monroe and Phillips Counties.)

# Mississippi County

Wilson, \*Nodena Site, south edge of Wilson.

### Monroe County

Louisiana Purchase Survey Marker (see Lee County).

### Ouachita County

Camden, McCollum-Chidester House, 926 Washington Street NW.

Camden, Tate's Barn, 902 Tate Street.

Chidester vicinity, Poison Spring State Park, E1/2NE1/4 sec. 1, T. 13 S., R. 19 W.

## Phillips County

Louisiana Purchase Survey Marker (see Lee County).

### Pope County

Pottsville, Potts' Inn, Main and Center Streets.

### Pulaski County

Little Rock, The Little Rock, on the south bank of the Arkansas River at the foot of Rock Street.

Little Rock, Mount Holly Cemetery, 12th Street and Broadway.

Little Rock, Old Statehouse, 300 West Markham Street.

Little Rock, Pike-Fletcher-Terry House, 411 East Seventh Street.

Little Rock, The Tavern, Arkansas Territorial Restoration, 214 East Third Street. Little Rock, U.S. Arsenal Building, Mac-

Arthur Park, Ninth and Commerce Streets. ttle Rock, Villa Marre (Angelo Marre Little Rock, Villa Marre House), 1321 Scott Street.

Mabelvale vicinity, Ten Mile House (Stage coach House), north of Mabelvale on Arkansas 5.

#### Sebastian County

Fort Smith, Bonneville House, 318 North Seventh Street.

Fort Smith, Clayton, W. H. H., Home, 514 North Sixth Street,

Fort Smith, Fort Smith National Historic

Fort Smith, Joseph Knoble's Brewery, North Third and E Streets.

Fort Smith, Sparks, James, House, 201 North 14th Street.

### Washington County

Fayetteville, Headquarters House (Tebbetts House), 118 East Dickson Street.

Fayetteville, Old Main, University of Arkansas, Arkansas Avenue. Fayetteville, Ridge House, Thc, 230 West Cen-

ter Street.

Payetteville, Stone House, 207 Center Street. Payetteville, Washington County Courthouse, College Avenue and East Center Street

Prairie Grove, Prairie Grove Battlefield Park, within a triangle formed by North Road on the northwest and U.S. 62 on the south.

#### CALIFORNIA

### Alameda County

Berkeley, \*Room 307 Gilman Hall, University of California, University of California campus.

Fremont, California Nursery Co. Guest House (Jose de Jesus Vallejo Adobe), California Nursery Co., Niles Boulevard at Nursery Avenue.

Fremont (Mission San José District), Mis-ston San José, Mission Boulevard at Washington Boulevard.

Oakland, The Abbey (Joaquin Miller House), Joaquin Miller Road and Sanborn Drive. Oakland, Dunsmuir House, Peralta Oaks Court

Oakland, \*Lake Merritt Wild Duck Rejuge, Lakeside Park, Grand Avenue.

Oakland, Mills Hall, Mills College campus. Oakland, Old Oakland Public Museum (Cameron-Stanford House), 1426 Lakeside

### Amador County

Jackson, Amador County Hospital Building, 810 Court Street.

Volcano vicinity, Indian Grinding Rock (Chaw'se), 2.25 miles southwest of Volcano on Pine Grove-Volcano Road.

### Butte County

Chico, Bidwell Mansion, Sowillenno Avenue, Paradise vicinity, Centerville Schoolhouse, 2 miles northwest of Paradise on Humbug Road.

Chico vicinity, Patrick Rancherla, 3 miles south of Chico.

Chico vicinity, Patrick, William G., Home, 3 miles southeast of Chico off U.S. 99 E.

#### Calaveras County

Angels Camp, Angels Hotel, Main Street at Birds Way

Murphys, Murphys Hotel (Mitchler Hotel), Main and Algiers Streets.

San Andreas, Calaveras County Courthouse, Main Street.

San Andreas, Thorn House, 87 East St. Charles Street.

#### Colusa County

Grimes vicinity, Nowi Rancheria, 1 mile southeast of Grimes on California 45.

#### Contra Costa County

Byron vicinity, Marsh, John, Home, Marsh Creek Road, approximately 6 miles west of Byron.

Danville vicinity, \*O'Neill, Eugene, House (Tao House), 1.5 miles west of Danville. Martinez, John Muir National Historic Site, 4440 Alhambra Avenue.

Orinda, Moraga Adobe, 24 Adobe Lane. Richmond vicinity, East Brother Island Light Station, on the East Brother Island west of Point San Pablo.

### El Dorado County

Placerville vicinity, \*Goloma, 7 miles north-west of Placerville on California 49.

#### Frenno County

Fresno, Old Fresno Water Tower, 2444 Fresno Street.

#### Humboldt County

Eureka, Tsahpek, 3431 Fort Avenue. Eureka vicinity, \*Gunther Island Site 67 (Tolowot), northeast end of Gunther Island in Humboldt Bay north of Eureka.

#### Imperial County

Winterhaven, \*Yuma Crossing and Associated Sites (see Yuma County, Ariz.).

#### Invo County

China Lake vicinity, \*Big and Little Petro-glyph Canyons, China Lake Navai Ord-nance Test Station.

#### Kern County

Bakersfield, \*Walker Pass, 60 miles northwest of Bakersfield, on California 178.

Johannesburg vicinity, Last Chance Canyon, 16 miles west of Johannesburg on U.S. 305. Lebec vicinity, Fort Tejon, 3 miles northwest of Lebec on U.S. 39.

### Kings County

Hanford, Taoist Temple, No. 12 China Alley. Kettleman City vicinity, Witt Site, 12 miles west of Kettleman City on Utica Avenue.

#### Lake County

Clearlake Oaks vicinity, Patwin Indian Site, 6 miles northwest of Clearlake Oaks. Lake County Courthouse, 255 Lakeport,

### Los Angeles County

North Main Street.

Aqua Dulce, Vasquez Rocks, T. 5 N., R. 14 W., sec. 27, El<sub>2</sub> of SEl<sub>4</sub>; sec. 26, Wl<sub>2</sub> of SWl<sub>4</sub>.
Encino, Rancho El Encino (Los Encinos State
Historic Park), 16756 Moorpark Street.
Long Beach, \*Los Cerritos Ranch House, 4600

Virginia Road.

Los Angeles, Barnsdall Park, 4800 Hollywood Boulevard.

Los Angeles, Bradbury Building, 304 South Broadway.

Los Angeles, Catholic-Protestant Chapels, Eisenhower Avenue near Bonsall Avenue. Los Angeles, Ennis House, 2607 Glendower Avenue.

Los Angeles, Freeman, Samuel, House, 1962 Glencoe Way

Los Angeles, Hale House, 3800 North Homer Street.

Los Angeles, Los Angeles Central Library, 630 West 5th Street.

Los Angeles, Los Angeles Plaza Historic District, generally bounded by Spring Street, Macy Street, Alameda Street, and Arcadia Street.

Los Angeles, Lovell House, 4616 Dundee

Los Angeles, Lummis Home, 200 E Avenue 43. Los Angeles, Schindler House, 833 North Kings Road. Los Angeles, Souden, John, House, 5121 Pranklin Avenue.

Los Angeles, Storer House, 8161 Hollywood Boulevard.

Los Angeles, Streetcar Depot (Building No.

66), Pershing and Dewey Avenues. Los Angeles, Will Rogers State Historic Park (Will Rogers House), 14253 Sunset Boulevard.

Mission Hills, Pico-Romulo Adobe, 10940 Sepulveda Boulevard.

Montrovia, \*Sinclair, Upton, House, 464 North Myrtle Avenue.

Pasadena, Gamble House (Greene and Greene Library), 4 Westmoreland Place

Pasadena (San Marino), Old Mill (El Molino Viejo), 1120 Old Mill Road.

Pomona, Palomares Adobe, corner of Arrow Highway and Orange Grove Avenue.

San Dimas, San Dimas Hotel, 121 North San Dimas Avenue.

San Fernando, Lopez Adobe, 1100 Pico Street. San Fernando, San Fernando Mission, 15151

San Fernando Mission Boulevard, San Fernando vicinity, \*Well No. 4, Pico Canyon Oil Field, 9.6 miles north of San Fernando and west of U.S. 99.

San Gabriel, San Gabriel Mission, Junipero Street and West Mission Drive. San Pedro, Point Fermin Lighthouse, 805 Paseo Del Mar.

Miltimore House, 1301

South Pasadena, South Chelten Way. Tujunga, Bolton Hall (Tujunga City Hall),

10116 Commerce Avenue

Wilmington, Banning Home, 401 East M

Wilmington, Drum Barracks, 1053 Carey

### Madera County

Madera, Madera County Courthouse, 210 West Yosemite Avenue.

#### Marin County

San Rafael, The Dixie Schoolhouse, 2255 Las Gallinas Avenue.

San Rafael, Dollar, Robert, Estate, 1408 Mission Avenue.

San Rafael, Miller Creek School Indian Mound, 2255 Las Gallinas Avenue.

Tiburon vicinity, Angel Island, southeast of Tiburon in San Francisco Bay.

#### Mendocino County

Mendocino, Mendocino and Headlands Historic District, bounded approximately by the Pacific Ocean on the west and south, Little Lake Street on the north, and U.S. 1 on the east

Pine Grove vicinity, Point Cabrillo Site, 0.75 mile west of Pine Grove and California 1.

# Mono County

Bridgeport vicinity, \*Bodie Historic District, 7 miles south of Bridgeport on U.S. 395, then 12 miles east on secondary road.

### Monterey County

Carmel, \*Carmel Mission, Rio Road.

Jolon vicinity, Dutton Hotel, Stagecoach Sta-tion, King City-Jolon Road.

Monterey, El Castillo, on Presidio Headlands facing Lighthouse Avenue.

Monterey, \*Larkin House, 464 Calle Principal. Monterey, \*Monterey Old Town Historic Dis-trict. Two districts. The southern one bounded by Dutra Street on the west, Madison Street on the east, Polk Street on the south, and Jefferson Street on the north; northern district bounded by Pacific Street on the west, Scott Street on the south, by Alvardo Street on the east, and Decatur Street on the north.

conterey, Monterey State Historic Park, Houston Street between Pearl and Webster. Monterey. \*Royal Presidio Chapel, 550 Monterey, Church Street.

Monterey, \*U.S. Customhouse (Old Custom-house), Calle Principal at Decatur Street,

### Napa County

St. Helena, Pope Street Bridge, Pope Street, over the Napa River.

St. Helena, Rhine House, 2000 Main Street. St. Helena vicinity, Bale Mill, 3 miles northwest of Saint Helena off California 128.

#### Nevada County

French Corral vicinity, Bridgeport Covered Bridge, across the South Fork of the Yuba River on the road between French Corral and Smartville. French Lake vicinity, Meadow Lake Petro-

glyphs, east of French Lake, sec. 22, T. 18 N., R. 13 E.

Truckee vicinity, \*Donner Camp, 2.6 miles west of Truckee on U.S. 40.

Costa Mesa, Fairview Indian Site, west of Harbor Boulevard, south of Adams Street. Modjeska, Modjeska House, Modjeska Canyon Road.

San Juan Capistrano, Mission San Juan Capistrano, Camino Capistrano and Ortega Highway.

Yorba Linda, Nixon, Richard, Birthplace, 18061 Yorba Linda Boulevard.

### Placer County

Old Auburn Historic District, Auburn. bounded approximately by Interstate 80, Maple Street, and Hamilton Lane on the north. High Street on the south, and including the westerly frontage on Spring Street, the easterly frontage on Lincoln Way and Sacramento Street, and the Traveler's Rest and Winery property at the southeast of the historic district.

Roseville vicinity, Strap Ravine Nisenon Maidu Indian Site, north of Roseville, 1 mile east of intersection of Douglas Boulevard and Highway 80.

Tahoe City, Outlet Gates and Gatekeeper's Cabin, at Calif. 89 and Truckee River.

#### Plumas County

Gold Lake vicinity, Lakes Basin Petroglyphs, northwest of Gold Lake, sec. 8, T. 21 N., R.

### Riverside County

Palm Springs, Andreas Canyon, South Palm Canyon Drive.

Palm Springs vicinity, Tahquitz Canyon, southwest of Palm Springs.

Riverside, Mission Inn, 3649 Seventh Street. Valerie vicinity, Coachella Valley Fish Traps, 2 miles west of Valerie.

#### Rumsey

Rumsey Town Hall, California 16 at Manzanita Street.

#### Sacramento County

Locke, Locke Historic District, bounded on the west by the Sacramento River, on the north by Locke Road, on the east by Alley Street, and on the south by Levee Street Locke vicinity, Delta Meadows Site, 1 mile northeast of Locke.

Sacramento, California Governor's Mansion, southwest corner of 16th and H Streets. Sacramento, Crocker, E. B., Art Gallery, 216

O Street Sacramento, Joe Mound, Discovery Park, 0.5 mile east of Interstate 5.

Sacramento, \*Old Sacramento Historic District, junctions of U.S. 40, 50, 99, and California 16 and 24.

Sacramento, \*Pony Express Terminal (B. F. Hastings Building), 1006 Second Street.
Sacramento, Stanford-Lathrop Home, 800 N

Street. Sacramento, \*Sutter's Fort, 2701 L Street, Sacramento, Woodlake Site, 0.5 mile southwest of KXOA radio towers.

Sacramento vicinity, Bennett Mound, 9 miles

northwest of Sacramento on the Garden Highway.

#### Salano County

Collinsville vicinity, Hastings Adobe, One-Third mile north of Collinsville on County Route 68, then east 1.25 miles on County Route 493.

### San Benito County

San Juan Bautista, \*Anna House, Third and Franklin Streets.

San Juan Bautista, \*Castro, Jose, House, south side of the Plaza.

San Juan Bautista, \*San Juan Bautista Placa Historic District, beginning at the intersection of Washington Street and Second Street, northwest along Second to Mariposa Street, northeast along Mariposa to First Street, southeast on First to Washing Street, southwest on Washington to Second Street.

#### San Diego County

Camp Joseph H. Pendleton, \*Las Flores Adobe, Stuart Mesa Road, about 7 miles north of its junction with Vandegrift Boulevard.

Camp Pendleton, Santa Margarita Ranch House, off Vandegrift Boulevard.

Coronado, Hotel Del Coronado, 1500 Orange Avenue.

Oceanside vicinity, \*San Luis Rey Mission Church, 4 miles east of Oceanside on California 76.

San Diego, \*Estudillo House, 4000 Mason Street

San Diego, \*Old Mission Dam, north side of

Mission Street-Gorge Road. San Diego, Old Town San Diego Historic District, approximately from the easterly line of Wallace and Washington Streets to the westerly line of Twiggs Street, and from the northerly line of Congress Street to the

southerly line of Juan Street. San Diego, San Diego Presidio, Presidio Park.

San Diego, Santa Fe Depot (Union Station). 1050 Kettner.

San Diego, \*Star of India, San Diego Embar-

San Diego, Villa Montecuma (Jesse Sheperd House), 1925 K Street.

San Diego vicinity, Cabrillo National Monu-ment, 10 miles from San Diego off U.S. 101,

ment, 10 miles from San Diego off U.S. 101, near the southern tip of Point Loma. San Diego vinicity, \*San Diego Mission Church, 5 miles east of Old Town San Diego on Friars Road. Spring Valley, \*Bancroft, Hubert H., Ranch House, Bancroft Drive off California 94.

Vista vicinity, \*Guajome Ranch House, 2.5 miles northeast of Vista.

Warner Springs vicinity, \*Oak Grove Butterfield Stage Station, 13 miles northwest of Warner Springs on California 79.

Warner Springs vicinity, \*Warner's Ranch,

Warner Springs vicinity, \*Warner's Ranch, 4 miles south of Warner Springs on secondary road.

# San Francisco County

San Francisco, \*C. A. Thayer, San Prancisco Maritime State Historic Park. San Prancisco, Feusier Octagon House, 1067

San Francisco, \*Flood, James C., Mansion, California and Mason Streets . San Francisco, Fort Mason Historic District, northeast corner of Fort Mason, north and east of Franklin Street and McArihur

San Francisco, Fort Point National Historie Site, northern tip of San Francisco Peninsula on U.S. 101 and Interstate 480.

San Francisco, Golden Gate Park Conservatory, Mount Lick, north of John P. Kennedy Drive, at the east end of Golden Gate San Prancisco, Hallidie Building, 130 Sutter

San Francisco, Jackson Square Historic District, bounded roughly by Sansome Street on the east; by Washington Street on the south; by Columbus Avenue (between Washington and Kearny) and Kearny Street on the west; and on the north by an irregular line midway between Pacific Avenue and Broadway. San Francisco, McElroy Octagon House, 2645

Gough Street.

San Francisco, Mission Dolores, 320 Dolores

San Francisco, \*Old United States Mint, Fifth and Mission Streets. San Francisco, Phelps, Abner, House, 329 Divisadero Street.

San Francisco, The Presidio, northern tip of San Francisco peninsula on U.S. 101 and I-480.

San Francisco, \*San Francisco Cable Cars. San Francisco, U.S. Post Office and Courthouse, northeast corner of Seventh and Mission Streets.

### San Joaquin County

Lockeford, Locke Home and Barn, 19960 West Elliott Road.

### San Luis Obispo County

Nipomo, Dana Adobe, southern end of Oak Glen Avenue San Miguel, Caledonia Adobe, 0.5 mile south

of 10th Street.

San Miguel, Mission San Miguel, U.S. 101. San Simeon vicinity, Hearst San Simeon State Historic Park, about 3 miles northeast of San Simeon.

#### San Mateo County

Belmont, \*Ralston, William C., Home, college of Notre Dame campus.

San Bruno vicinity. \*San Francisco Bay Dis-covery Site, 4 miles west of San Bruno via Skyline Drive and Sneath Lane.

## Santa Barbara County

Lompoc vicinity, \*La Purisima Mission, 4 miles east of Lompoc. Los Alamos vicinity, \*Los Alamos Ranch House, 3 miles west of Los Alamos on old U.S. 101.

Santa Barbara, \*Gonzales House, 835 Laguna Street.

Santa Barbara, \*Santa Barbara Mission, 2201 Laguna Street.

Santa Barbara vicinity, Painted Cave, 11 miles north of Santa Barbara off Calif. 150.

### Santa Clara County

Cupertino, Le Petit Trianon, De Anza College campus.

Gilroy Hot Springs vicinity, Coyote Creek
Archeological District, Henry W. Coe State
Fark, north of Gilroy Hot Springs.
Gilroy vicinity, \*Norris, Frank, Cabin, 10

miles west of Gilroy via California 152 and

secondary roads.

Morgan Hill vicinity, Poverty Flat Site, west
of Morgan Hill in Henry Williard Coe State

Palo Alto, Squire, John Adams, House, 900 University Avenue

San Jose vicinity, \*New Alamaden, 14 miles south of San Jose on County Route G8.

# Santa Cruz County

Santa Cruz, McHugh and Bianchi Building, Pacific Avenue and Mission Street. Santa Cruz, Octagon Building, corner of

# Front and Cooper Streets. Shasta County

Cottonwood vicinity, Reading Adobe Site, Adobe Lane, 5 miles east of the center of Cottonwood.

Prench Gulch, French Gulch Historic District. Miliville vicinity, Cow Greek Petroglyphs, 2.25 miles east of Miliville.

fillville vicinity, Dersch-Taylor Petro-glyphs, on Dersch Road, 5 miles east of Millville vicinity,

Deschutes Road, southeast of Millville. Redding vicinity, Benton Tract Site, 0.5 mile northeast of Redding on the Sacramento

Redding vicinity, Olsen Petroglyphs, Bear Mountain Road, northeast of Redding. Shasta, Shasta State Historic Park, U.S. 209.

#### Sierra County

Gold Lake vicinity. Hawley Lake Petroglyphs, west of Gold Lake, sec. 14, T. 21 N., R. 11 E. Loyalton vicinity, Kyburz Flat Site, south of Loyalton in Tahoe National Forest on Henness Pass Road.

Truckee vicinity, Sardine Valley Archeolog-ical District, Portions of secs. 7 and 18, ical District, Po T. 19 N., R. 17 E.

Verdi vicinity, Stampede Site, west of Verdi, sec. 17, T. 19 N., R. 17 E.

#### Siskiyou County

Dorris vicinity, \*Lower Klamath National Wildlife Refuge, Lower Klamath Lake, east of Dorris (also in Klamath County, Oreg.).

Yreka, West Miner Street-Third Street Historic District, 102-402 West Miner Street; 122-419 Third Street.

#### Solano County

Benicia Capitol-Courthouse, First and G Streets.

Benicia, Old Masonic Hall, 106 West J Street. Vacaville vicinity, Pena Adobe, 2 miles southwest of Vacaville on Interstate 80.

#### Sonoma County

Bodega Bay vicinity, The Ranch Site, 2 miles

west of Bodega Bay.
Fort Ross vicinity, \*Fort Ross, north of Fort Ross on California 1, Fort Ross State Historical Monument.

Fort Ross vicinity, \*Fort Ross Commander's House, north of Fort Ross on California 1, Fort Ross State Historical Monument.

Glen Ellen vicinity, \*London, Jack, Ranch, 0.4 mile west of Glen Ellen, Jack London Historical State Park

Jenner vicinity, Duncans Landing Site, south of Jenner on U.S. 1.

Petaluma vicinity, \*Petaluma Adobe, 4 miles east of Petaluma on Casa Grande Road. Santa Rosa, \*Burbank, Luther, House and

Garden, 200 block Santa Rosa Avenue. Sonoma, \*Sonoma Plaza, center of Sonoma, Sonoma, Vallejo House, corner of Spain and West Third Street

Stewarts Point vicinity, Salt Point State Park Archeological District, 15 miles south of Stewarts Point on California 1.

### Stanislaus County

La Grange vicinity, Gold Dredge, off county road.

# Trinity County

#### Tulare County

Allensworth, Allensworth Historic District.

### Tuolumne County

Sonora vicinity, \*Columbia Historic District, 4 miles northwest of Sonora on California 49.

### Ventura County

Oxnard, Oxnard Public Library (Oxnard Chamber of Commerce-Art Club of Oxnard), 424 South C Street,

Ventura, Ventura County Courthouse, 501 Poli Street.

### Yolo County

Broderick, \*First Pacific Coast Salmon Cannery Site, on the Sacramento River, op-posite the foot of K Street.

Brooks vicinity, Cañon School, north of

Woodland. Woodland, Hershey, House, 320 Second Street.

Woodland vicinity, Nelson Ranch, California 18C between Routes 113 and 102.

#### COLORADO

#### Arapahoe County

Strasburg vicinity, Comanche Crossing of the Kansas Pacific Railroad, on the Union Pacific Railroad tracks east of the Strasburg depot.

#### Archuleta County

Chimney Rock vicinity, Chimney Rock Ar-cheological Site, San Juan National Forest, 2 miles east of the Piedra River and 1.5 miles north of Colorado 151.

#### Clear Creek County

Georgetown, Hamill House, Argentine Street and Third.

Georgetown, Hotel de Paris, Alpine Street. Georgetown, McClellan House, 919 Taos Street.

Georgetown, Toll House (Julius G. Pohle House), south side of town adjacent to Interstate 70 right-of-way.

Georgetown vicinity, Ore Processing Mill and Dam, approximately 1 mile southwest of Georgetown, adjacent to Interstate 70 and Clear Creek.

Georgetown-Silver Plume vicinity, \*George-

town-Silver Plume Historic District. Silver Plume, Silver Plume Depot, Interstate 70.

Silver Plume vicinity, Lebanon and Everett Mine Tunnels, northeast of Silver Plume, adjacent to Interstate 70 right-of-way.

#### Conejos County

Sanford vicinity, \*Pike's Stockade, 4 miles east of Sanford on Colorado 136,

### Costillo County

Fort Garland, Fort Garland, on Colorado 159, one block south of U.S. 10-160.

### Denver County

Denver, Brown, Molly, House, 1340 Pennsylvania Street.

Denver, Brown Palace Hotel, 17th Street and Tremont Place Denver, Byers-Evans Home, 1310 Bannock

Street. Denver, Constitution Hall (First National

Bank Building), 1507 Blake Street. Denver, Daniels and Fisher Tower, 1101 16th Street.

Denver, Denver Mint, West Colfax Avenue and Delaware Street

Denver, Emmanuel Shearith Israel Chapel (Emmanuel Episcopal Chapel), 1201 10th Street

Weaverville, Weaverville Historic District, Denver, Four Mile House, 715 South Forest both sides of Main Street. Street.

Governor's Mansion, 400 East Eighth Avenue.

Denver, Grant-Humphreys House, 770 Pennsylvania Street Denver, Pearce-McAllister Cottage, 1880 Gay-

lord Street.

Denver, St. Elizabeth's Church, 1062 11th Street.

Denver, Trinity United Methodist Church, East 18th Avenue and Broadway.

#### El Paso County

Colorado Springs, El Paso County Courthouse, 215 South Tejon Street.

Colorado Springs vicinity, \*Pikes Peak, 15 miles west of Colorado Springs, Pike National Forest.

# Gilpin County

Central City, \*Central City Historic District.

#### Jefferson County

Golden vicinity, Mount Vernon House (Rob-ert W. Steele House), about 1 mile south the Golden city limits at the junction of Interstate 70, Colorado 26, and Mount Vernon Canyon Road.

#### Lake County

Leadville, Dexter Cabin, 912 Harrison Avenue, Leadville, Healy House, 912 Harrison Avenue. Leadville, \*Leadville Historic District.

#### La Plata County

Durango, \*Durango-Silverton Narrow Gauge Railroad, right-of-way between Durango and Silverton (also in San Juan County).

Durango vicinity, Ute Mountain Ute Mancos Canyon Historic District, that portion of the Ute Mountain Ute Indian Reservation lying north of the Colorado-New Mexico State line and east of Colorado 666 (also in Montesuma County).

#### Larimer County

Fort Collins, Avery House, 328 West Mountain Avenue

Fort Collins vicinity, \*Lindenmeier Site, 28 miles north of Fort Collins.

#### Las Animas County

Trinidad, Baca House and Outbuilding, 300 block of Main Street

Trinidad, Bloom, Frank G., House, 300 block of Main Street.

Trinidad. Jaffa Opera House, 100-116 West Main Street

Trinidad vicinity, \*Raton Pass, U.S. 85-87, Colorado-New Mexico border (see Colfax County, N. Mex.)

#### Montesuma County

Cortez vicinity, Hovenweep National Monument, northwest of Cortez (also in San Juan County, Utah)

Cortez vicinity, Mesa Verde National Park, 10 miles east of Cortez on U.S. 160.

Cortez vicinity, Yucca House National Monument, 12 miles south of Cortez via U.S. 666 and secondary roads.

Pleasant View vicinity, \*Lowry Ruin, 30 miles northwest of Cortex via U.S. 160 and secondary road.

Ute Mountain Ute Mancos Canyon Historic District (see La Plata County).

### Montrose County

Montrose vicinity, Ute Memorial Site, 2 miles south of Montrose on U.S. 550.

### Otero County

La Junta vicinity, Bent's Old Fort National Historic Site, 8 miles east of La Junta on Colorado 104.

### Pitkin County

Aspen, Wheeler Opera House, 330 East Hyman Avenue.

Redstone vicinity, Osgood Castle (Cleveholm), approximately 1 mile south of Redstone on Colorado 133.

### San Juan County

\*Durango-Silverton Narrow Gauge Railroad (see La Piata County).

Silverton, \*Silverton Historic District.

#### San Miguel County

Telluride, \*Telluride Historic District.

#### Teller County

Cripple Creek, \*Cripple Creek Historic Dis-

### Weld County

Greeley, Mecker Memorial Museum, 1324 Ninth Avenue.

Platteville vicinity, Fort Vasquez, on U.S. 85.

#### CONNECTICUT

### Fairfield County

Bridgeport, Barnum Museum, 805 Main Street.

Brooks, Captain John, Senior, Bridgeport,

House, 199 Pembroke Street. arian, \*Mather, Stephen Tyng, Home, Stephen Mather Road. Darlan,

Fairfield, Bronson Windmill, 3015 Bronson

Fairfield Historic Fairfield. District, buildings bordering the Old Post Road from its intersection with the Post Road to the intersection with Turney Road (including buildings southeast and north-east of the Town Hall on both sides of Beach Road and the Old Burying Ground).

airfield, Southport Historic District, bounded generally by the New York, New Haven & Hartford Railroad on the north; Fairfield. by Mill River and Southport harbor on the south; on the west by Old South Road (including properties on both sides of the road); and on the east by Rose Hill Road (including properties on Church Street and both sides of Rose Hill Road, but excluding commercial and industrial property along Pequot Avenue)

Greenfield Hill, Greenfield Hill Historic District, the area comprising the village green and adjacent properties on Meeting House Lane, Hillside Road, and Old Academy Road; extending south on both sides of Bronson Road and Hillside Road to a point beyond the Old Cemetery on the former and to a point beyond Verna Hill Road on the latter.

\*Rogers, John, Studio, 10 New Cansan. Cherry Street.
Norwalk, \*Lockwood-Mathews Mansion, 295

West Avenue.

Redding, Putnam Memorial State Park, intersection of Routes 58 (Black Rock Turn-pike) and 107 (Park Road).

Ridgefield, \*Remington, Frederic, House, Stamford, Hoyt-Barnum House, 13 Bedford Street.

Stamford, Old Town Hall.

### Hartford County

Avon, Avon Congregational Church, at the junction of U.S. 202 and U.S. 44.

Bloomfield, Old Farm School House, Park Avenue and School Street.

Burlington, Brown Tavern, George Washington Turnpike.

East Granby, Old Newgate Prison, Newgate Road

East Granby, Viets' Tavern, Newgate Road. Farmington, Farmington Historic District. Farmington, \*Stanley-Whitman House, 37

High Street.

Glastonbury, Hollister, John, House, 14 Tryon Street. Glastonbury, Welles, Gideon, House, 37

Hebron Avenue. Hartford, \*Armsmear (Samuel Colt Home),

80 Wethersfield Avenue. Hartford, \*Barnard, Henry, House, 118 Main

Street Hartford, Bull, Amos, House, 59 South

Prospect Street. Hartford, Bushnell Park, bounded by Elm,

Jewell, and Trinity Streets, Hartford, Butler-McCook Homestead, 396

Main Street. Hartford, Cheney Building (G. Fox Build-

ing), 942 Main Street. Hartford, \*Connecticut State Capitol, Capitol Avenue

Hartford, \*Connecticut Statehouse (Old Statehouse), Main Street at Central Row. Hartford, Day House, 77 Forest Street.

Hartford, First Church of Christ and the Ancient Burying Ground, 60 Gold Street. Hartford, Stowe, Harriet Beecher, House, 73 Forest Street.

Hartford, \*Twain, Mark, House, 351 Farm-

ington Avenue.

Hartford, Wadsworth Atheneum, 25 Atheneum Square North.

New Britain, Hanna's Block, 432 Main Street.

Simsbury, Phelps, Captain Elisha, House, 800 Hopmendow Street

West Hartford, \*Webster, Noah, Birthplace, 227 South Main Street.

Wethersfield, \*Buttolph-Williams House, 249 Broad Street.

Wethersfield, Deane, Silas, House, 203 Main Street.

Wethersfield, Old Wethersfield Historic District, bounded on the north and west by the New York, New Haven & Hartford Rallroad tracks, on the east by Interstate 91, and also on the north by Wethersfield Cove.

Wethersfield, \*Webb, Joseph, House, 211 Main Street.

Windsor, Chaffee, Hezekiah, House, Meadow Lane, off Palsado Green.

Windsor, Ellsworth, Oliver, Homestead (Elm-

wood), 778 Palisado Avenue. Windsor, Farmington River Railroad Bridge, west of Palisado Avenue.

### Litchfield County

Colebrook, Phelps, Arah, Inn, east side of Connecticut 183 at its junction with Prock Hill Road.

Cornwall, Cornwall Bridge Railroad Station, at the junction of Poppleswamp Brook Road and Kent Road.

Kent vicinity, Bull's Bridge, approximately 3 miles southwest of Kent on Bull's Bridge Road over the Housatonic River.

Litchfield, \*Litchfield Historic District, east and west sides of North and South Streets (to rear property lines), Prospect Street to Gallows Lane, village green between East and West Streets, and structures on north-

east side of the green. Litchfield, \*Reeve, Tapping, House and Law School, South Street

Litchfield, \*Wolcott, Oliver, House, South Street.

North Canaan, Union Depot, U.S. 44. Thomaston, Thomaston Opera House, Main

Washington, Kirby Brook Site, The, Tunnel

and Curtis Road.

Woodbury, Bacon, Jabez, House, north side of Hollow Road just above the intersection with U.S. 6.

Woodbury, Glebe House, south side of Hollow Road at the head of Hollow Road No. 2.

Woodbury, Woodbury Historic District No. 1. both sides of Main Street (U.S. 6) for a distance of 2 miles; the southern boundary is the Davis parcel (No. 1) and the Bull parcel (No. 2); the northern limit is the Stewart parcel (No. 127) and the Morgan parcel (No. 168) at the boundary of the regional school property (No. 14); also included are Hollow Road and Sycamore Street to the Pomperaug River, Judson Avenue to the river, School Street, Orenaug and Park Roads up to Orenaug Park. and Pleasant Street including the Merriman parcel (No. 128)

Woodbury, Woodbury Historic District No. 2, both sides of Main Street from the Woodtown line to Middle bury-Southbury Quarter.

#### Middlesex County

Chester, Old Town Hall (Second Congregational Meetinghouse), on the green be-tween Liberty Street and Goose Hill Road. Chester, Pratt, Dr., House, Pratt Street. East Haddam, Day, Amasa, House, Plains

Road.

East Haddam, The Goodspeed Opera House, Norwich Road.

Middletown, Alsop House (Davison Art Center), 301 High Street.

Middletown, Russell House, corner of Washington and High Streets.

Middletown, Wetmore, Seth, House (Oak Hill), northwest corner of Route 66 and Camp Road.

Old Saybrook, Eliot, Samuel, House, 500 Main

Street

Old Saybrook, Hart, General William, House, 350 Main Street.

Old Saybrook, Pratt, Humphrey, Tavern, 287 Main Street.

#### New Haven County

Ansonia, Humphreys, General David, House, 37 Elm Street.

Mansfield, Richard, House, 35 Ansonia. Jewett Street.

Branford, Stick Style House at Stony Creek, 34 Prospect Hill.

Derby, The Sterling Opera House, northwest corner of Fourth and Elizabeth Streets. Guilford, Whitfield, Henry, House, Old Whit-

field Street.

New Haven, \*Connecticut Agricultural Experiment Station, 123 Huntington Street. New Haven, \*Connecticut Hall, Yale University, bounded by High, Chapel, Elm, and College Streets.

New Haven, "Dana, James Dwight, House, 24 Hillhouse Avenue.

New Haven, \*First Telephone Exchange, 741 Chapel Street

New Haven, Fort Nathan Hale, at the southern end of Woodward Avenue

New Haven, \*Marsh, Othniel C., House, 360 Prospect Street.

New Haven, Morris House, 325 Lighthouse

New Haven, \*New Haven Green Historic District, bounded by Chapel, College, Elm, and Church Streets.

New Haven, Wooster Square Historic District, includes Wooster Square; all structures facing the square from Chapel, Academy, and Greene Streets and Wooster Place; those which face each other on Court Street between Academy and Olive; those facing south on Chapel from Olive to Interstate 91; those which face north on Chapel from Olive to Chestnut; and a few structures facing south on Wooster and north on Columbus Streets.

Northford, Williams, Warham, House, Intersection of Old Post Road with Connecticut

17 and 22,

Southbury, Bullet Hill School, west side of Main Street at the intersection of Seymour

Southbury, Southbury Historic District No. 1 Main Street from Woodbury town line to Old Waterbury Road.

# New London County

Colchester, Champion, Henry, House, Westchester Road.

Colchester, Hayward House, 9 Haywood Ave-

East Lyme, Lee, Thomas, House, southeast corner of Connecticut 156 and Giant's Neck Road.

Groton, Fort Griswold, bounded by Baker Avenue, Smith Street, Park Avenue, Monu-

ment Avenue, and the Thames River. Lebanon, \*Trumbull, John, Birthplace (Governor Jonathan Trumbull House). The Common.

Lebanon, War Office (Captain Joseph Trumble Store and Office). West Town Street. Lebanon, "Williams, William House, south-east corner of junction of Connecticut 207

Ledyard, Lester, Nathan, House, Vinegar Hill Road.

Ledyard, Main Sawmill, Iron Street.

Mystic, "Charles W. Morgan, Mystic Seaport. New London, Deshon-Allyn House, 613 Williams Street.

New London, Fort Trumbull, Fort Neck. New London, Fort Trumbult, Fort Neck.
New London, Hempsted, Nathaniel, House
(Old Huguenot House), corner of Jay,
Hempsted, Colt, and Truman Streets. Hempsted Street

New London, \*Monte Cristo Cottage, (Eugene

O'Neill House), 325 Pequot Avenue. New London, New London County Courthouse (State Courthouse), 70 Huntington Street

New London, New London Customhouse, 150 Bank Street.

New London, New London Public Library, 63 Huntington Street

New London, New London Railroad Station, at the foot of State Street.

New London, Shaw Mansion, 11 Blinman Street.

New London, Whale Oil Row, 105-119 Huntington Street.

Norwich, Backus, Nathaniel, House, 44 Rockwell Street. Norwich, Converse House and Barn, 185

Washington Street. Norwich, East District School, 365 Washing-

ton Street. Colonel Joshua,

Norwich, Huntington, Colo House, 11 Huntington Lane.

Norwich, Little Plain Historic District, the east and west sides of Broadway and Union Street to the rear property lines extending from Otis Street on the northwest to 161 Broadway and 71 Union Street on the south; the south side of Otis Street to the northeast boundary of the sixth property on that street; includes all residences around Little Plain Park and Huntington Piace.

Norwich, Yantic Falls Historic District, Yantic Street.

Norwichtown, Bradford-Huntington House, 16 Huntington Lane.

Norwichtown, Carpenter House (Red House), 55 East Town Street.

Norwichtdwn, Carpenter, Joseph, Silversmith Shop, 71 East Town Street.

Norwichtown, Charlton, Captain Richard, House, 12 Mediterranean Lane. Norwichtown, Huntington, General Jedidiah,

House, 23 East Town Street. Norwichtown, Huntington, Governor Samuel, House, 34 East Town Street.

Norwichtown, Lathrop, Dr. Daniel, School, 69 East Town Street.

Norwichtown, Lathrop, Dr. Joshua, House, 377 Washington Street.

Norwichtown, Leffingwell Inn, 348 Washington Street.

Norwichtown, Turner, Dr. Philip, House, 29 West Town Street.

Old Lyme, Old Lyme Historic District, along Lyme Street from Shore Road to Sill Lane along the Old Boston Post Road from Sill Lane to Rose Lane.

# Tolland County

Coventry, Hale, Nathan, Homestead (Deacon Richard Hale House), South Street. Mansfield, Mansfield Center Historic District,

Storrs Road.

Mansfield Center, Williams, Eleazer, House, east side of Storrs Road just south of the intersection with Dobbs Road.

## Windham County

Brooklyn. Trinity Church, east side of Church Street.

Brooklyn, Unitarian Meeting House, at the

junction of Route 169 and 6. Canterbury, Clark, Captain John, House (Dyer-Clark House), east side of Route 169.

Canterbury, Payne, Elisha, House (Prudence Crandall House), southwest corner of the intersection of Connecticut 14 and 169.

Chaplin, Witter House, Chaplin Street. Scotland, \*Huntington, Samuel, Birthplace, on Highway 14, 2 miles west of junction with Connecticut 97.

Willimantic, Jillson, William, Stone House, 561 Main Street.

New London, Hempsted, Joshua, House, 11 Windham Center, Hunt, Dr. Chester, Office, Windham Center Road.

#### DELAWARE

#### Kent County

Cowgill vicinity, Eight-square Schoolhouse, east of Cowgill off Delaware 9. Dover, Bradford House, 419 South State

Street. Dover, Christ Church, Southeast corner of

South State and Water Streets.

Doyer, Delaware State Museum, 316 South Governors Avenue. Governor's House, The, Kings

Highway. Dover, Loockerman Hall, Delaware State Col-

lege campus.

Dover, Old Statehouse, The Green.

Dover, Town Point, Kitts Hummock Road. Dover vicinity, \*Dickinson, John, House, 5 miles southeast of Dover and 3 miles east

of U.S. 113 on Kitts Hummock Road Dutch Neck Crossroads vicinity, Allee House, Dutch Neck Road east of Delaware 9.

Frederica vicinity, Barratt's Chapel, north of Frederica on U.S. 113.

Kenton vicinity, \*Aspendale, c. 1 mile west of Kenton on Delaware 300.

Magnolia, Lowber, Mathew, House, east of Main Street, north of the intersection.

Milford, Parson Thorne Mansion, 501 Northwest Front Street. Smyrna, Belmont Hall, 1 mile south of

Smyrna on U.S. 13. Smyrna vicinity, Duck Creek Village, Dela-

ware 65, between Duck Creek and Green's Branch.

South Bowers vicinity, Island Field Site, 0.5 mile southeast of Bowers Beach.

### New Castle County

Centerville, Center Meeting and Schoolhouse, Centermeeting Road.

Claymont, Blockhouse and Robinson House,

Naaman's Corner.

Delaware City, Fort Delaware on Pea Patch
Island, Pea Patch Island in the Delaware River.

Middletown. Middletown Academy (Town Hall), 218 North Broad Street.

New Castle, \*New Castle Historic District, bordered by Harmony Street, The Strand, Third Street, and Delaware Street.

New Castle Hundred, Buena Vista, on U.S. 13, 1.5 miles south of its junction with U.S. 40.

Newark, England House (Red Mill Farm), 81 Red Mill Road. Newark, Rotheram Mill House, 318 Harmony

Road. Odessa, Appoquinimink Friends Meeting House, Main Street.

Odessa, \*Corbit-Sharp House, southwest corner of Main and Second Streets.

Odessa, Odessa Historic District, bounded by Appoquinimink Creek on the southeast; by the rear property lines of properties fronting on High Street on the northeast; on the northwest by Fourth Street; and on the southwest by the rear lines of prop-

erties fronting on Main Street.
Rockland, Rockland, intersection of Rockland and Mount Lebanon roads, Brandywine, and Routes 232 and 235.

Stanton vicinity, Hale-Byrnes House, south of Stanton at corner of Routes 7 and 4.

Wilmington, Brandywine Village Historic District, bounded roughly by Tatnall Street, 22d Street, Vandever Avenue, Mabel Street, and Brandywine Creek.

Wilmington, Breck's Mill Area (Henry Clay Village), Breck's Lane and Creek Road.

Wilmington, Dingee, Jacob, House, 105 East Seventh Street.

Wilmington, Dingee, Obadiah, House, 107 East Seventh Street.

Wilmington, Ferris, Zachariah, House, 414 West Second Street.

Wilmington, \*Fort Christina, East Seventh Street and the Christina River, Fort Christina State Park.

Wilmington, \*Holy Trinity (Old Swedes)
Church, Seventh and Church Streets.

Wilmington, Lowbardy Hall, U.S. 202. Wilmington, Louviers (Upper Louviers and Black Gates), 10 Black Gates Road.

Wilmington, Lower Louviers and Chicken Alley, 1 Black Gates Road.

Wilmington, Masonic Hall and Grand Thea-ter, The, 818 North Market Street.

Wilmington, Mendenhall, Captain Thomas,

House, 205 East Front Street.
Wilmington, Old First Presbyterian Church
of Wilmington, West Street on the Brandywine Park Drive.

Wilmington, Starr House, 1310 King Street. Wilmington, Walker's Mill and Walker's Banks, east bank of Brandywine at Rising Sun Lane Bridge,

Wilmington vicinity, Brandywine Manufacturers Sunday School, north of Wilming-

ton on Hagley Road.
Wilmington vicinity, \*Eleutherian Mills,
north of Wilmington on Delaware 141 at

Brandywine Creek Bridge. Wilmington vicinity, The Winterthur Mu-seum and Gardens, 6 miles northwest of Wilmington on Delaware 52.

#### Sussex County

Cool Spring vicinity, Fisher House, southeast of Cool Spring, Broadkill Hundred.

Dagsboro vicinity, Prince George's Chapel, east of Dagsboro on Delaware 26.

Georgetown, Old Sussex County Courthouse, South Bedford Street.

South Bedford Street.

Laurel vicinity, Old Christ Church, on the south side of Chipman's Pond at the Junction of County Routes 465 and 465A.

Lewes, DeVrice Palisade, Pilottown Road at

DeVries Monument.

Lewes, Fisher's Paradise, 624 Pilottown Road. Lewes, Mauli House, 542 Pilottown Road, Milford vicinity, Abbott's Mill, southwest of Milford on Delaware 442.

### DISTRICT OF COLUMBIA

### Washington

Adams Memorial, Webster Street and Rock Creek Church Road NW.

Adas Israel Synagogue, Third and G Streets

NW \*Administration Building, Carnegie Institution of Washington, 1530 P Street NW. \*American National Red Cross, 17th and D

Streets NW.

Anderson, Larz, House, 2118 Massachusetts Avenue NW. \*Army Medical Museum (Medical Museum), Armed Forces Institute of Pathology Building, Walter Reed Army Medical Center,

13th Street and Fern Place NW. Arts Club of Washington, 2017 I Street NW. \*Arts and Industries Building, Smithsonian Institution, 900 Jefferson Drive SW.

Bank of Columbia, 3210 M Street NW Battleground National Cemetery, 6625 Georgia Avenue NW.

Central Public Library, Mou Square, 8th and K Streets NW. Mount Vernon

\*Chapel Hall, Gallaudet College, Florida Avenue and Seventh Street NE.

Chesapeake and Ohio Canal National Historical Park (see Allegany County, Md.), Christ Church, 620 G Street SE.

Christ Church, 3116 O Street NW. Church of the Epiphany, 1317 G Street NW. \*City Hall (District Courthouse), Fourth and E Streets NW.

Congressional Cametery, 1801 E Street SE. Corcoran Gallery of Art, 17th Street at New York Avenue NW.

Customhouse and Post Office, 1221 31st Street

Decatur House, 748 Jackson Place NW.
District Building, southeast corner of 14th
and E Streets NW.

Eastern Market, Seventh and C Streets SE. \*Executive Office Building, southeast corner, Pennsylvania Avenue and 17th Street NW. Folger Shakespeare Library, 201 East Capitol

Street SE. Ford's Theatre National Historic Site, 10th Street NW. between E and F Streets.

Frederick Douglass Home National Memorial, 1411 W Street SE.

Freer Gallery of Art, 12th Street and Jefferson Drive SW

\*Georgetown Historic District. Georgetown Market, 3276 M Street NW. Grace Protestant Episcopal Church, 1041 Wisconsin Avenue NW.

Haleyon House, 3400 Prospect Street NW. Healy Building, Georgetown University, Georgetown University campus. Heurich (Christian) Mansion, 1307 New Hampshire Avenue NW. The Highlands (Sidwell Friends School),

3825 Wisconsin Avenue NW.

Jefferson Memorial, south bank of the Tidal Basin.

\*Lafayette Square Historic District, includes those buildings fronting on H Street, Jackson Place, Madison Place, and Pennsylvania Avenue.

Lenthall Houses, 612-614 19th Street NW. Lincoln Memorial, West Potomac Park. The Lindens, 2401 Kalorama Road NW. Logan Circle Historic District.

Marine Corps Commandant's House, 801 G

Street SE. The National Archives, Constitution Avenue between Seventh and Ninth Streets NW. National Savings and Trust Company, New

York Avenue and 15th Street NW. Oak Hill Cemetery Chapel, R Street at 29th

Street NW. \*Octagon House, 1799 New York Avenue NW. \*Old Naval Observatory, 23d and E Streets NW.

\*Old Patent Office, P Street between Seventh and Ninth Streets NW.

Pan American Union, 17th Street between C Street and Constitution Avenue NW.

Pennsylvania Avenue National Historic Site.
Pension Building, P and G Streets between
Fourth and Fifth Streets NW.

\*Philadelphia (gundelo), Smithsonian Institution, Museum of History and Technology, 14th Street and Constitution Avenue NW. Pierce Mill, Rock Creek Park, northwest corner of Tilden Street and Beach Drive

Prospect House, 3508 Prospect Street NW. Quality Hill (Mason, John Thomas, House),

3425 Prospect Street NW. \*Renwick Museum, northeast corner of Pennsylvania Avenue and 17th Street NW.

Rhodes Tavern (Hotel), 601-3 15th Street and 1431 F Street NW.

Zalmon, House, 1301 Corcoran \*Richards, Street NW.

Riggs National Bank (Washington Loan and Trust Co. Branch), southwest corner of Ninth and F Streets NW.

St. John's Church, 16th and H Streets NW. Paul's Episcopal Church, Rock Creek Church Road and Webster Street NW.

Sewall-Belmont House, 144 Constitution Avenue NE.

\*Smithsonian Building, Jefferson Drive at 10th Street SW.

Sulgrave Club, 1801 Massachusetts Avenue

\*Tariff Commission Building, E and P Streets between Seventh and Eighth Streets NW. \*Tudor Place, 1644 31st Street NW.

Union Station, Massachusetts and Delaware Avenues NW.

\*U.S. Department of the Treasury, 1500 Pennsylvania Avenue NW.

U.S. Marine Barracks Buildings, Eighth and I Streets SE.

U.S. Marine Barracks, Eighth and I Streets SE.

Vigilant Firehouse, 1066 Wisconsin Avenue NW.

Warder-Totten House, 2633 16th Street NW. Washington Club, 15 Dupont Circle NW. Washington Monument, The Mall between

14th and 17th Streets.

\*Wilson, Woodrow, House, 2340 S Street NW. Winder Building, 804 17th Street NW (northwest corner 17th and F Streets).

#### FLORIDA

#### Alachua County

Cross Creek, Rawlings, Marjorie Kinnan, House, Florida 325, 0.25 mile south of the Creek.

Gainesville, Bailey, Major James B., House, 1121 Northwest Sixth Street.

#### Broward County

Olustee vicinity, Olustee Battlefield, 2 miles east of Olustee on U.S. 90.

#### Brevard County

Titusville, St. Gabriel's Episcopal Church, 414 Palm Avenue.

#### Broward County

Fort Lauderdale, New River Inn (City Hall Annex), 229 Southwest Second Avenue.

### Citrus County

Crystal River vicinity, Crystal River Indian Mounds, 2 miles northwest of Crystal River on U.S. 19-98.

Homosassa, Yulee Sugar Mill Ruins, Florida 490 off U.S. 119,

Inverness vicinity, Fort Cooper, 3 miles northeast of Inverness on U.S. 41 on the west bank of Fort Cooper Lake.

### Dade County

Cape Florida, Cape Florida Lighthouse, Southeastern tip of Key Biscayne off U.S. 1. Coral Gables, Douglas Entrance (La Puerta del Sol), intersection of Douglas Road and Eighth Street SW.

Coral Gables, Miami-Biltmore Hotel (VA Hospital), 1210 Anastasia Avenue. Miami, Vizcaya (James Deering Estate). 3251 South Miami Avenue.

North Miami Beach, Old Spanish Monastery, 16711 West Dixie Highway.

### Duval County

Jacksonville, Broward, Napoleon Bonaparie, House, 9953 Heckshire Drive.

Jacksonville, Catherine Street Fire Station, 14 Catherine Street.

Jacksonville, Kingsley Plantation, Florida AIA.

Jacksonville, Old St. Luke's Hospital, 314 Palmetto. Red Banks Plantation, 1239

Jacksonville, Greenridge Road, Jacksonville, Riverside Baptist Church, 2650

Park Street.

Jacksonville vicinity, Fort Caroline National Memorial, 10 miles east of Jacksonville. Jacksonville vicinity, Yellow Blug Fort, south of Florida 105 on New Berlin Road.

### Escambia County

Pensacola, Buccaneer (schooner), Municipal Wharf.

Pensacola, \*Fort San Carlos de Barrancas, U.S. Naval Air Station.

Pensacola, L. & N. Marine Terminal Building, Commendencia Street Wharf.

Pensacola, Lavalle House, 203 East Church

Street.

Pensacola, Pensacola Historic District, the historic district is within the area bounded by the following streets: beginning at the intersection of Gimble Street and Pensacola Bay, west on Gimble to Barracks; north on Barracks to Main; west on Main to a point 82.5 feet west of Palafox, then north to Zarragossa; east on Zarragossa to

Palafox; north on Palafox to Government; east on Government to Jefferson; north on Jefferson to a point 172 feet north of Government; east on this line to Tarragona; north on Tarragona to Romana; east on Romana to a point 224 feet west of Alcaniz; north on this line to Garden; east on Garden to Alcaniz; north on Alcaniz to Chase; east on Chase to Florida Blanca; south on Fiorida Blanca to Romana; east on Romana to Ninth Avenue; south on Ninth to Pensacola Bay and along the shoreline to the starting point.

Pensacola, \*Plaza Ferdinand VII, Palafox Street between Government and Zarragossa Streets.

Pensacola Beach vicinity, Fort Pickens, U.S. 98 west of Pensacola Beach.

### Flagler County

Bunnell vicinity, Bulow Plantation Ruins, southeast of Bunnell off Florida S-5A.

Apalachicola, Raney, David G., House, south-west corner of Market Street and Avenue

Apalachicola, Trinity Episcopal Church, Ave-

nue D and Sixth Street.
Sumatra vicinity, Fort Gadsden Historic
Memorial, 6 miles southwest of Sumatra.

### Gadsden County

Quincy, Methodist Parsonage, 212 North Madison Street.

# Hillsborough County

Tampa, Circulo Cubano de Tampa (Cuban Club), 10th Avenue and 14th Street. Tampa, El Pasoje, 14th Street.

Tampa, Tampa Bay Hotel, 401 West Kennedy Boulevard.

Tampa, Ybor Factory Building, Seventh Avenue between 12th and 13th Streets.
Zephyrhilis vicinity, Fort Foster, c. 9 miles

south of Zephyrhills.

## Indian River County

Sebastian vicinity, \*Pelican Island National Wildlife Refuge, east of Sebastian in the Indian River.

Sebastian vicinity, Site of Salvors Camp for Spanish Wrecks (1715), between the town of Sebastian and Sebastian Inlet on the Atlantic Ocean.

### Jackson County

Greenwood, Great Oaks, Greenwood High-

Marianna, Ely-Crigiar House, 242 West Lafayette Street.

Marianna, West, Theophilus, House, 403 Putnam Street.

Marianna vicinity, Waddells Mill Pond, about 7 miles northwest of Marianna.

### Jefferson County

Capps vicinity, May, Asa, House, On U.S. 19, about 0.5 mile north of its intersection with U.S. 27.

Monticello. Perkins Opera House, Washington Street and Courthouse Square.
Monticello, Wirick-Simmons House, Southeast corner of Jefferson and Pearl Streets.

### Lee County

Fort Myers Beach vicinity, Mound Key, south of Fort Myers Beach in Koreshan State Park, on Estero Bay.

Pine Island vicinity, Demere Key (8L131), off western shore of Pine Island, in Pine Island Sound.

# - Leon County

Tallahassee, Bellevue, southwest of Tallahassee, on Big Bend Pioneer Farm.

Tallahassee, Call, Governor Richard Keith, House (The Grove), Adams and First Avenue.

Tallahassee, Cascades Park, bounded roughly by Apalachee Parkway and East Bloxham Street on the north, Suwanee Street on the east, the State property line on the south and South Monroe and Meridian Streets on the west.

Columns (Benjamin Tallahassee, Chaires House), corner of Adams Street and Park Avenue.

Tallahassee, Goodwood (Old Croom Man-sion), 1500 Miccosukee Road.

Tallahassee, McDougall, Peres, House, 329 North Meridian.

Tallahassee Historic District, Tallahassee, Zones I and II.

Tallahassee, Union Bank, 106 South Adams Street.

Tallahassee vicinity, Escampbe (San Cosmo y San Damias de Escambé), 3 miles northwest of Tallahassee, adjacent to and north of Interstate 10, 0.5 mile west of Old Bainbridge Road.

Taliahassee vicinity, Lake Jackson Mounds, 4.5 miles north of Taliahassee via U.S. 27, on the south shore of Lake Jackson.

Taliahassee vicinity, \*San Luis de Apalache, 2 miles west of Tallahassee on U.S. 90. Tallahassee vicinity, San Pedro y San Pablo de Patole, about 6 miles east of Talla-hassee on Buck Lake Road.

Woodville vicinity, Natural Bridge Battlefield, 6 miles east of Woodville on U.S. 319.

### Liberty County

Bristol vicinity, Torreya State Park, 13 miles northeast of Bristol on Florida 12.

#### Madison County

Madison, Wardlaw-Smith House, 103 North Washington Street.

### Manatee County

Bradenton vicinity, De Soto National Memorial, 5 miles west of Bradenton.

Ellenton, Gamble, Robert, House (Judah P. Benjamin Memorial), on U.S. 301. Terra Ceia Island, Madira Bickel Mound, U.S.

### Monroe County

Dry Tortugas Islands, Fort Jefferson National Monument, 68 miles west of Key West in the Gulf of Mexico.

Key Largo vicinity, John Pennekamp Coral Reef State Park and Reserve, U.S. 1. Key West, The Armory, 600 White Street. Key West, East Martello Tower, South Roose-

velt Boulevard.

Key West, Fort Zachary Taylor, U.S. Naval Station.

West, \*Hemingway, Ernest, House, 907 Key Whitehead Street,

ey West, Key West Historic District, bounded roughly by the center line of Front Street projected to the harbor and running west to Simonton Street; along Simonton to Greene Street; along Greene Elizabeth Street; along Elizabeth to Caroline Street; along Caroline to Grinnell; along Grinnell to James; along James to Frances; along Frances to Eaton; along Eaton to White; along White to Angela; along Angela to Margaret Street and Passover Lane; along Passover Lane to Windsor Lane; along Windsor to Elizabeth and Angeia Streets; along Angela to Whitehead; along Whitehead to Southard; along Southard to Thomas; along Thomas to Fleming; along Fleming to Whitehead; along Whitehead to Greene; along Greene to Front; and along Front to the northern boundary of the U.S. Coast Guard property.

Miami vicinity, Indian Key, 75 miles south of Miami between upper and lower Matecumbe Key.

### Nassau County

Fernandina Beach vicinity, Fort Clinch, 3 miles north of Fernandina Beach on Florida A1A.

### Okaloosa County

Fort Walton Beach, Fort Walton Mound, U.S. 98.

### Okeechobee County

Okeechobee vicinity, \*Okeechobee Battlefield, 4 miles southeast of Okeechobee on U.S.

### Palm Reach County

Palm Beach, Bingham-Blossom House, 1250 South Ocean Boulevard.
Palm Beach, Whitehall (Henry Morrison

Flagler House), Whitehall Way.

#### Pinellas County

Dunedin, Andrews Memorial Chapel, corner of Buena Vista and San Mateo. Safety Harbor vicinity, \*Safety Harbor Site, Philippe Park, I mile northeast of Safety

St. Petersburg, Weeden (Weedon) Island Site, Weeden Island Road, 1 mile south of Gandy Boulevard at Tampa Bay.

Tarpon Springs, Tarpon Springs Sponge Ex-change, Dodecanese Street.

#### Polk County

Bartow, South Florida Military College, 1100 South Broadway.

Lake Wales vicinity, Bok Mountain Lake Sanctuary and Singing Tower, 2 miles north of Lake Wales.

### Putnam County

Palatka, Bronson-Mulholland House, Madison Street between First and Second Streets.

### St. Johns County

St. Augustine, Alcasar Hotel, 79 King Street. Augustine, Avero House, 39 St. George Street

St. Augustine, Castillo de San Marcos Na-tional Monument, 1 Castillo Drive.

. Augustine, \*Cathedral of St. Augustine, Cathedral Street between Charlotte and St. Georges Streets.

St. Augustine, Lindsley House, 241 St. George Street.

St. Augustine, \*Llambias House, 31 St. Francis Street.

St. Augustine, \*Oldest House, 14 St. Francis Street.

House, 52 St. George Street. St. Rodriguez-Avero-Sanchez

St. Augustine, St. Augustine Historic District, bounded on the north by Orange Street east to San Marcos Avenue; thence northwest along San Marcos to the northern boundary of Castillo de San Marcos, which is the northern district boundary; bounded on the east by the Matanzas River; the southern boundary is a line parallel to and 225 feet south of St. Francis Street extending west to the intersection with Cordova Street; thence north on Cordova Street to Bridge Street; west on Bridge to Grenada Street; north on Grenda to King Street; west on King to Saville Street; north on Saville to Valencia Street; east on Valencia to Cordova, and north on Cordova to Orange.

St. Augustine, Sanchez Powder House Site, on Marine Street, 300 feet south of the intersection of Marine and Hedrick Streets.

St. Augustine vicinity, Fish Island Site, south of the city boundary near the Matanzas River.

St. Augustine vicinity, Fort Matanzas National Monument, 15 miles south of St. Augustine.

St. Augustine Beach, Spanish Coquina Quarries, Florida A1A, Anastasia State Park.

### Seminole County

Altamonte Springs, Bradlee-McIntyre House, Massachusetts Park Place and Florida 436, 1 mile east of Interstate 4.

#### Sumter County

Bushnell vicinity, Dade Battlefield Historic Memorial, about 1 mile west of Bushnell and 0.6 mile west of U.S. 301.

#### Volusia County

DeBary, DeBary Hall, DeBary Mansion State

New Smyrna Beach vicinity, New Smyrna Sugar Mill Ruins, 1 mile west off Florida 44. New Smyrna Beach vicinity, Turtle Mound, Florida AIA, 9 miles south of New Smyrna Beach.

Ormond Beach, The Casements, 15 East Granada Avenue.

Ormond Beach, Ormond Garage, 79 East Granada Avenue.

Ponce de Leon Inlet vicinity, Ponce de Leon Inlet Lighthouse, U.S. Coast Guard Reservation.

#### Wakulla County

Hyde Park vicinity, Bird Hammock, about 2

miles south of Hyde Park.
St. Marks, \*Fort San Marcos de Apalache, 18 miles south of Tallahassee on U.S. 319 and

Marks National Wildlife Refuge, St. Marks Lighthouse, north side of Apalachee Bay at Route 59 terminating point.

#### Walton County

DeFuniak Springs, Chautauqua Auditorium, Circle Drive.

#### GEORGIA

### Baldwin County

Milledgeville, Atkinson Hall, Georgia College, Georgia College campus.

Milledgeville, Milledgeville Historic District, bounded by Irwin, Thomas, and Warren Streets, and Fishing Creek.

Milledgeville, Old Governor's Mansion, 120 South Clark Street.

Milledgeville, Old State Capitol, Greene

### Barrow County

Winder vicinity, Fort Yargo, Fort Yargo State Park, Georgia 81.

### Bartow County

Cartersville vicinity, \*Etowah Mounds, 3 miles south of Cartersville on Georgia 61.

# Bibb County

Macon, Anderson, Captain R. J., House, 1730 West End Avenue.

Macon, Anderson, Judge Clifford, House, 642 Orange Street.

Macon, Burke, Thomas C., House, 1085 Georgia Avenue.

Macon, Cannonball House (Judge Asa Holt House), 856 Mulberry Street Macon, Central City Park Bandstand, Cen-

trai City Park. Macon, Christ Episcopal Church, 538-566

Walnut Street. Macon, Cowles, Jerry, Cottage, 4569 Rivoli

Drive. Macon, Cowles House (Stratford Academy),

988 Bond Street Macon, Dasher-Stevens House, 904 Orange

Terrace Macon, Domingos House, 1261 Jefferson

Terrace. Macon, Emerson-Holmes Building, 566 Mulberry Street.

Macon, Findlay House, 785 Second Street, Macon, First Presbyterian Church, 690 Mul-

berry Street Macon, Goodall House, 618 Orange Street.

Macon, Grand Opera House Academy of Music), 651 Mulberry Street. Macon, Green-Poe House, 841-845 Poplar

Street. Hatcher-Groover-Schwartz House, Macon. 1144-1146 Georgia Avenue.

Macon, Holt House, 1129 Georgia Avenue. Macon, Johnston-Hay House, 934 Georgia Avenue

Macon, Lanier Sidney, Cottage, 935 High Street,

Macon, Lassiter House, 315 College Street. Macon, Militia Headquarters Building, 552-564 Mulberry Street.

Macon, Lee, W. G., Alumni House (Bartlett House), 1270 Ash (Coleman) Street. Macon, Mercer University Administration

Building, Coleman Avenue

Macon, Monroe Street Apartments, 641-661 Monroe Street.

Macon, Monroe-Dunlap-Snow House, 920 High Street

Macon, Municipal Auditorium, 415-435 First Street. Macon, Munroe-Goolsby House, 159 Rogers

Avenue. Macon, Napier, Leroy, Home, 2215 Napier

Macon, Ocmulgee National Monument.

Macon, Old U.S. Post Office and Federal
Building, 475 Mulberry Street. Raines-Carmichael House, 1183

Macon. Georgia Avenue.

Macon, Randolph-Whittle House, 1231 Jefferson Terrace.

Macon. Rogers, Rock, Home, 337 College Street.

Macon, St. Joseph's Catholic Church, 812 Poplar Street (533 New Street)

Macon, Small House (Napier-Small House), 156 Rogers Avenue.

Macon, Solomon-Curd House, 770 Mulberry Street. Macon, Solomon-Smith-Martin House, 2619

Vineville Avenue. Macon, Willingham-Hill-O'Neal Cottage, 535 College Street.

#### Bryan County

Richmond Hill vicinity, Fort McAllister, 10 miles east of U.S. 17 on Georgia 67. Richmond Hill vicinity, Seven Mile Bend (Bryan's Neck), 5 miles southeast of U.S.

17 on the Ogeeche River.

#### Carroll County

Carrollton, Bonner-Sharp-Gunn House, West Georgia College campus.

#### Catoosa County

Chattanooga, Tenn., vicinity, Chickamauga and Chattanooga National Military Park, 9 miles south of Chattanooga on U.S. 27 (also in Hamilton County, Tenn.).

### Chatham County

Savannah, Central of Georgia Railway Company Shop Property, between West Jones Street and Louisville Road.

Savannah, Davenport, Isaiah, House, 324 East State Street.

\*Low, Juliette Gordon, Birth-Savannah. place, 10 Oglethorpe Avenue East.

District. \*Savannah Historic bounded by East Broad, Gwinnett, West Broad Streets, and the Savannah River. Savannah, Scarbrough, William House, 41

West Broad Street.

Savannah, Sturges, Oliver, House, 27 Abercorn Street.

Savannah vicinity, Fort Jackson, Islands Expressway, 3 miles east of Savannah on the Savannah River.

Savannah vicinity, Fort Pulaski National Monument, 17 miles east of Savannah, Cockspur Island.

### Chattahoochee County

Fort Benning, Riverside (Quarters No. 1), 100 Vibbert Avenue.

#### Clarke County

Athens, Old North Campus, University of Georgia, University of Georgia campus.

Athens, Bishop House, Jackson Street, Uni-

versity of Georgia campus, Athens, Garden Club of Georgia Museum. Headquarters House, Lumpkin Street, University of Georgia campus.

Athens, Lucy Cobb Institute Campus, Uni-

versity of Georgia.

Athens, President's House, 570 Prince Street.

Athens, Wilkins House, 387 South Milledge Avenue.

Athens, Lumpkin House, University of Georgia campus,

#### Clayton County

Jonesboro, Jonesboro Historic District. Jonesboro, Stately Oaks, Tara Boulevard,

Marietta vicinity, Kennesaw Mountain Na-tional Battlefield Park, 2 miles west of Marietta.

#### Columbia County

Augusta vicinity, \*Stallings Island, 8 miles northwest of Augusta in the Savannah River.

#### Cometa County

Newnan vicinity, Gordon-Banks House, U.S. 29 south of Newnan.

### De Kalb County

Decatur, Old De Kalb County Courthouse (Civic Center), Court Square.

#### Early County

Blakely vicinity, \*Kolomoki Mounds, 8 miles north of Blakely on U.S. 27, Kolomoki Mounds State Park.

### Floyd County

Rome, Chieftains, 80 Chatillon Road.

#### Fulton County

Atlanta, Cyclorama of the Battle of Atlanta, Cherokee Avenue, Grant Park.

Atlanta, \*Harris, Joel Chandler, House, 1050 Gordon Street SW.

Atlanta, Peters, Edward C., House, 179 Ponce de Leon Avenue.

Atlanta, Smith, Tullie, House, 3099 Andrews Drive NW.

Atlanta, State Capitol, Capitol Square Roswell, Barrington Hall, 60 Marietta Street. Roswell, Bulloch Hall, Mimosa Boulevard.

### Glynn County

Brunswick vicinity, Fort Frederica National Monument, 12 miles north of Brunswick. Jekyll Island, Faith Chapel, Old Piantation Road.

Jekyll Island, Horton-duBignon Brewery Ruins, duBignon Cemetery, River-

view Drive. Jekyll Island, Jekyll Island Club, between Riverview and Old Village Boulevard. Jekyll Island, Rockefeller Cottage, 331 River-

view Drive. Saint Simons Island, Saint Simons Light-house Keeper's Building, 600 Beachview

Gordon County

Calhoun vicinity, New Echota, north of Calhoun on Georgia 225.

#### Grady County

Beachton vicinity, Susina Plantation (Cedat Grove), 1.5 miles west of Beachton on Meridian Road.

# Giotanett County

Lawrenceville, Old Seminary Building (Law-rence Female Seminary Building), Perry Street.

# Hancock County .

Jewell vicinity, Shivers-Simpson House (Rock Mill), Mayfield Road, on the Ogeechee

#### Jenkins County

Millen on Route 2.

### Liberty County

Midway vicinity, Fort Morris, about 10 miles east of Midway off Georiga 38 near the old town of Sunbury.

South Newport vicinity, \*St. Catherine's Island, 10 miles off the Georgia coast between St. Catherines' Sound and Sapelo Sound.

### Lumpkin County

Dahlonega Courthouse Gold Dahlonega, Dahlo Museum, U.S. 19.

Dahlonega, Price Memorial Hall, College Avenue.

#### McDuffle County

Thomson vicinity, The Old Rock House, about 3 miles northwest of Thomson on Old Rock House Road.

### McIntosh County

Cox vicinity, Fort Barrington, 5 miles north-west of Cox on Old Barrington Road. Darien vicinity, Fort King George, east of U.S. 17.

#### Macon County

Andersonville vicinity, \*Andersonville Na-tional Historic Site, 1 mile east of Ander-sonville on Georgia 49 (also in Sumter County).

#### Morgan County

Madison, Bonar Hall, Dixie Avenue.

Madison vicinity, Cedar Lane Farm, off
Georgia 83 north of Madison.

# Murray County

Chatsworth vicinity, Fort Mountain, Fort Mountain State Park, U.S. 76. Spring Place, Vann House, intersection of

U.S. 76 and Georgia 225.

# Muscogee County

Columbus, The Cedars, 2039 13th Street. Columbus, clumbus, Columbus Historic District, roughly bounded by Ninth Street on the north, Fourth Street on the south, Second on the east, and Broadway on the west. Columbus, Columbus Iron Works, 901 Front

Columbus, Dinglewood, 1429 Dinglewood. Columbus, Goetchius-Wellborn House, 405

Broadway.

Columbus, Gunboats Muscogee and Chattahoochee, Fourth Street, west of U.S. 27.

Columbus, Hilton, 2505 Macon Road. Columbus, Joseph House, 828 Broadway. Columbus, The Lion House, 1316 Third Ave-

Columbus, McGehee-Woodall House, 1534

Second Avenue.

Columbus, Octagon House, 527 Pirst Avenue. Columbus, Peabody-Warner House, 1445 Second Street.

Columbus, The Pemberton House, 11 Seventh Street.

Columbus, Rankin House, 1440 Second Avenue.

Columbus, St. Elmo, 2810 St. Elmo Drive. Columbus, Springer Opera House, 105 10th Street.

Columbus, Walker-Peters-Langdon House, 716 Broadway

Columbus, Wells-Bagley House, 22 Sixth

Columbus, The Wynn House, 1230 Wynnton

Columbus, Wynnton Academy, 2303 Wynnton

Columbus, Wynnwood, 1846 Buena Vista Road.

## Oconce County

Watkinsville, Eagle Tavern, intersection of U.S. 129 and 441.

### Richmond County

Milen vicinity, Birdsville Plantation, west of Augusta, The Augusta Canal, beginning at the Augusta City Lock and Dam and flowing southeasterly parallel to the Savannah River; continuing through downtown Augusta to a point just east of the intersection of Walton Way and 13th Street; thence flowing north to a point south of Telfair and 12th Streets; then turning northwest to the point where the canal rejoins the

Savannah River at Hawk's Gully.

Augusta, First Baptist Church of Augusta, southwest corner of Greene and Eighth

Streets.

Augusta, Mackay House, 1822 Broad Street. Augusta, Old Medical College Building, corner of Telfair and Sixth Streets.

Augusta, \*President's Home, Augusta College (Old Commandant's House, Augusta Ar-

senal), 2500 Walton Way.

Augusta, Sacred Heart Catholic Church,
northwest corner of Greene and 13th Streets.

Augusta vicinity, \*College Hill (Waiton-Harper House), 2216 Wrightsboro Road,

#### Spalding County

Griffin, Mill House, 406 North Hill Street. Griffin, Old Medical College Historical Area, 223-233 East Broadway Street.

#### Stephenz County

Toccoa vicinity, \*Traveler's Rest, 6 miles east of Toccoa on U.S. 123.

#### Sumter County

\*Andersonville National Historic Site (see Macon County).

### Taliaferro County

Crawfordville, Liberty Hall, Alexander Ste-phens Memorial Park, U.S. 278.

Thomasville, Brand, Dr. David, House (Hayes House), 329 North Broad Street.

Thomasville, Bryan, Hardy, House (Cater House), 312 North Broad Street.

Thomasville, Jefferies House (Augustine Hansell House), 429 South Hansell Street.

Thomasville, Mitchell House (Munro House), 737 Remington Avenue.

Thomasville, Park Front (Frances Stone House), 711 South Hansell Street.

Thomasville, Ponder, Epraim, House, 324 North Dawson Street.

Thomasville, Scarborough House (C. W. Lapham House), 626 North Dawson Street, Thomasville, Thomas County Courthouse, North Broad Street.

Thomasville, Wright House, 415 Fletcher Street.

#### Troup County

La Grange, Bellevue, 204 Ben Hill Street. Grange vicinity, Reid-Glanton House (Hutchinson House), intersection of Georgia 109 and Pattillo Road, east of La Grange.

White County

Cleveland, Old White County Courthouse.

#### Wilkes County

Washington, Campbell-Jordan House, 208 Liberty Street

Washington, The Cedars, 210 Sims Street. Washington, East Robert Toombs District. Washington, Gilbert-Alexander House (Fair-

field Plantation), 116 Alexander Drive.
Washington, Holly Court (Fickien-Lyndon-Johnson House), 301 South Alexander Street.

Washington, Mary Willis Library, corner of East Liberty and South Jefferson Streets, Washington, Peacewood, 120 Tignall Road. Washington, Poplar Corner, 210 West Liberty Street.

Washington, Toombs, Robert, House, East Robert Toombs Avenue.

Washington, Tupper-Barnett House, 101 West Robert Toombs Avenue.

Washington Washington, Presbyterian Church, 206 East Robert Toombs Avenue.

Washington, Washington-Wilkes Historical Museum, intersection of U.S. 78 and 378. Washington vicinity, Arnold-Callaway Plan-tation, 4 miles northwest of Washington on U.S. 78.

#### HAWAII

#### Hawaii County

Hawi vicinity, \*Mookini Heiau, northern tip of Hawaii, 1 mile west of Upolu Point Airport.

Hilo vicinity, \*Mauna Kea Adz Quarry, 25 miles northwest of Hilo via mountain trail.

Kailua-Kona, \*Kamakahonu, Residence of King Kamehameha I, on the northwest edge of Kailus Bay, north and west of Kailua Wharf.

Kallua-Kona vicinity, City of Refuge Na-tional Historical Park, 20 miles south of Kallua-Kona.

Kailua-Kona vicinity, \*Honokohau Settle-ment, Honokohau Bay, just north of Kallua-Kona.

Kawaihae vicinity, \*Puukohola Heiau Na-tional Historic Site, north end of Hawaii off Hawaii 26, about 1 mile southeast of Kawaihae.

Keauhou, \*Keauhou Holua Slide, east of Hawaii 18.

Naalehu vicinity, \*South Point Complex, South Cape, southern tip of Hawaii, Ka'u District.

### Honolulu County

Alea, Keaiwa Heiau, Alea Heights Drive Haleiwa vicinity, \*Puu o Mahuka Heiau, 4 miles northeast of Haleiwa on Hawaii 83. overlooking Walmea Bay.

Honolulu, Alfiolani Hale, King Street, Honolulu, Honolulu Academy of Arts, 900

South Beretania Street. Honolulu, \*Iolani Palace, 364 South King Street.

Honolulu, Kamehameha V Post Office, corner of Merchant and Bethel Streets.

Honolulu, \*Kawaiahao Church and Mission Houses, 957 Punchbowl Street and 553 South King Street.

Honolulu, Moana Hotel, 2365 Kalahaua Avenue.

Honolulu, Our Lady of Peace Cathedral, 1183 Fort Street. Honolulu, Punahou School Campus, 1601

Punahou Street. Honoiulu, Queen Emma's Summer Home, 2913 Pali Highway.

Honolulu, Royal Brewery, The, 553 South

Queen Street. Honolulu, The Royal Mausoleum, 2261

Nuuanu Avenue. Honolulu, *Thomas Square*, bounded by King Street, Ward Avenue, South Beretania, and Victoria Streets.

Kahuku vicinity, Kahuku Habitation Area, north of Kahuku and 0.3 mile northeast of Kahuku Airport Road.

Kailua, Ula Po Heiau, off Kailua Road. Kallua vicinity, Pahukini Helau, southeast of Kallua near Kapaa Quarry.

Kaneohe, Kawaewae Heiau, at rear of 45-162 Namoku Street.

Kaneohe, Mokapu Burlal Area, off Moffet Road in the northeast section of Kaneohe Marine Corps Air Station.

Kaneohe vicinity, \*Huilua Fishpond, on Kahana Bay, 13 miles north of Kaneohe on Hawaii 83, adjacent to Kahana Bay State Park.

Kaneohe vicinity, Molii Fish Pond, Southeast of Kamchameha Highway between Kualoa and Johnson Road.

Kapapa Island, Kapapa Island Complex, in Kaneohe Bay.

Pearl City vicinity, \*U.S. Naval Buse, Pearl Harbor, 3 miles south of Pearl City on Hawaii 73.

#### Kauai County

Koloa, \*Old Sugar Mill of Koloa.

Wallua vicinity, \*Wallua Complex of Heinus, east coast of Kauai at the mouth of the Wailua River, Lihue District.

Waimea, \*Cook Landing Site, 2 miles southwest of Hawali 50.

Walmea vicinity, Russian Fort, on Hawaii 50, 200 yards southwest of the bridge over the Waimea River.

#### Maui County

Hana vicinity, \*Pitlaniliale Heiau, 4 miles north of Hana, at the mouth of Honomaele Gulch near Kalahu Point.

Kaupo vicinity, \*Loglog Heigu, southeast coast of Maul on Hawaii 31, about 0.25 mile north of Kaupo. Lahaina, \*Lahaina Historic District, west

side of Maul on Hawaii 30.

Lanai City vicinity, \*Kaunolu Village Site, on Kaunolu Bay, on the southwest cape

of the Island of Lanal. Ualapue vicinity, \*Hokukano-Ualapue Complez, along Hawaii 45.

#### IDAHO

#### Ada County

Bolse, Alexander House, 304 State Street. Bolse, \*Assay Office, 210 Main Street.

Bolse, Congregation Beth Israel Synagogue, 1102 State Street.

Bolse, Fort Boise, Sec. 2, T. 3 N., R. 2 E. Bolse, Jacobs, Cyrus, House, 607 Grove Street. Boise, Logan, Thomas E., House, 602 North Julia Davis Drive.

Boise vicinity, Oregon Trail, about 8 miles southeast of Boise.

#### Bannock County

Fort Hall vicinity, \*Fort Hall, 11 miles west of Fort Hall, Fort Hall Indian Reservation.

### Rear Lake County

Paris, Bear Lake Stake Tabernacle, Main Street.

# Boise County

Blose vicinity, Arrowrock Dam, West of Boise, Sec. 13, T. 3 N., R. 4 E.

### Butte County

Arco vicinity, \*Experimental Breeder Reactor No. 1, National Reactor Testing Station.

### Canyon County

Nampa, Nampa Depot, 12th Avenue and Front Street.

# Cassia County

Almo vicinity, \*City of Rocks, City of Rocks State Park

Burley vicinity, Granite Pass, southwest of Burley.

# Clearwater County

Lolo Hot Springs vicinity, \*Lolo Trail, parallel to U.S. 12 on ridges of Bitterroot Mountains, from Lolo Pass to Weippe (also in Idaho County and in Missoula County, Mont.)

Pierce, Pierce Courthouse, Sec. 2, T. 36 N., R. 5 E.

Spalding (park headquarters), Nez Perce National Historical Park, within an area 90 miles south and 150 miles east of Spalding (also in Idaho, Lewis, and Nez Perce counties).

Weippe vicinity, \*Weippe Prairie, south of Weippe and Idaho 11.

### Idaho County

\*Lolo Trail (see Clearwater County).

Nez Perce National Historical Park (see Clearwater County).

Warrens vicinity, Burgdorf, about 15 miles west of Warrens.

#### Jerome County

Murtaugh vicinity, Caldron Linn, 2 miles east of Murtaugh.

#### Rootenai County

Cataldo, \*Cataldo Mission, off U.S. 10.

### Lemhi County

Charcoal Kilns, 6 miles west of Idaho 28, about midway between Salmon and Idaho Falls.

Salmon vicinity, Fort Lemhi (Salmon River Mission), about 18 miles southeast of

Tendoy vicinity, \*Lemhi Pass, 12 miles east of Tendoy off Idaho 28 (also in Beaverhead County, Mont.).

#### Lewis County

Nez Perce National Historical Park (see Clearwater County).

#### Nez Perce County

Nez Perce National Historical Park (see Clearwater County).

#### Owyhee County

Reynolds vicinity, Camp Lyon Site, west of Reynolds, off U.S. 95.

Silver City vicinity, Camp Three Forks, South of Silver City.

Silver City vicinity, Silver City Historic District, on Jordan Creek.

#### ILLINOIS

#### Adams County

Quincy, Wood, John, Mansion, 425 South 12th Street.

#### Alexander County

Cairo, Magnolia Manor, 2700 Washington Avenue.

Thebes, Thebes Courthouse.

### Champaign County

Urbana, Altgeld Hall, University of Illinois, University of Illinois campus, Wright and John Streets.

Urbana, \*Morrow Plots, University of Illinois, Gregory Drive at Matthew Avenue.

### Cook County

Chicago, Alta Vista Terrace Historic District, block bounded by West Byron, West Grace, North Kenmore, and North Seminary Streets.

nicago, Auditorium Building, Roosevelt University, Michigan Avenue at Congress Chicago, Street.

Chicago, Carson, Pirie, Scott & Co., 1 South State Street.

Chicago, Charnley, James, House, 1365 North Astor Street.

Chicago, Chicago Public Library, Central Building, 78 East Washington Street. Chicago, Clarke, Henry B., House, 4526 South

Wabash Avenue.

Chicago, Glessner, John J., House, 1800 South Prairie Avenue.

Chicago, Heller, Isadore H., House, 5132 South Woodlawn Avenue.

Chicago, \*Hull House, the University of Illi-nois, Chicago Circle, 800 South Halstead Street.

Chicago, Jackson Park Historic Landscape District and Midway Plaisance.

Chicago, Kimball, William W., House, 1801 South Prairie Avenue. Chicago, McClurg Building, 218 South

Wabash Avenue. Chicago, Madlener, Albert F., House, 4 West

Burton. Chicago, Monadnock Building, 53 West Jack-

son Boulevard. Chicago, Old Stonegate of Chicago Union Stockyards, Exchange Avenue.

Chicago, Prairie Avenue District, bounded roughly by 18th Street on the north, Calumet and Prairie on the east, midway between 18th and Cullerton on the south.

and Indiana on the west.

Chicago, \*Pullman Historic District, bounded on the north by 103d Street, on the east by C.S.S. and S.B. Railroad spur tracks, on the south by 115th Street, and on the west by Cottage Grove Avenue.

Chicago, Reliance Building, 32 North State Street.

Chicago, \*Robie, Frederick C., House, The University of Chicago, 5757 South Woodlawn Avenue.

Chicago, Rookery Building, 209 South La Salle Street.

Chicago, \*Room 405 George Herbert Jones Laboratory, The University of Chicago, S. Ellis Avenue between East 57th and 59th Streets.

Chicago, \*Site of First Self-sustaining Nuclear Reaction, The University of Chicago, South Ellis Avenue between East 56th and 57th Streets.

Chicago, \*Taft, Lorado, Midway Studios, The University of Chicago, 6016 South Ingleside

Chicago, U.S.S. Silversides (S.S. 236), Naval

Armory at the foot of Lake Street. Evanston, \*Willard, Frances, House, 1730 Chicago Avenue.

Forest View, Chicago Portage National Historic Site, Forest Preserve District, northwest corner of South Harlem Avenue at the Chicago Sanitary and Ship Canal.

Oak Park, Gale, Mrs. Thomas H., House, 6 Elizabeth Court.

Oak Park, Pleasant Home (Mills House), 217 Home Avenue.

Oak Park, Thomas, Frank, House, 210 Forest Avenue.

Oak Park, \*Unity Temple, 875 Lake Street. Oak Park, Wright, Frank Lloyd, Home and Studio, 428 Forest Avenue (home), 851

Chicago Avenue (studio).
River Forest, Drummond, William E., House,

559 Edgewood Place.
River Forest, Winslow, William H., House and Stable, 515 Auvergne Place.

Riverside, \*Coonley, Avery, House, 300 Scottswood Road.

Riverside, \*Riverside Landscape Architecture District, bounded on the north by 26th Street, on the east by Harlem Avenue, on the south by Ogden Avenue and the south bank of the Des Plaines River, and

on the west by Porbes Road. Winnetka, \*Lloyd, Henry Demarest, Home (The Wayside), 830 Sheridan Road.

### Fulton County

Canton, Orendorff, Ulysses G., House, 345 West Elm Street.

Lewistown vicinity, Dickson Mounds, southeast of Lewistown.

Lewistown vicinity, Ogden-Fettie Site, south-east of Lewistown, off Route 78.

### Gallatin County

Old Shawneetown, Marshall, John, House. Old Shawneetown, State Bank (Bank of Il-linois), corner of Main Street and Illinois

# Greene County

Eldred vicinity, The Koster Site, c. 3 miles south of Eldred.

# Hancock County

Nauvoo, \*Nauvoo Historic District.

# Hardin County

Elizabethtown, Rose Hotel, South Main Street.

### Henry County

Bishop Hill, Bishop Hill Historic District, bounded on the north by the South Branch of the Edwards River, then south in a straight line along Jacobson Street to Berlang Street; west on Berlang to Erickson Street; south on Erickson to the south edge of the corporate line; westward along the corporate line to Johnson Street; north on Johnson to Knox Street; west on Knox to Kronberg Street; north on Kronberg to Hedeen Street; east on Hedeen to Olson Street; north on Olson to Front Street; east on Front Street to Park Street; north on Park to River Street; east on River to an extension of Johnson Street, then north to the river.

#### Jo Daviess County

Galena, Galena Historic District, that part of the city of Galena recorded as the city limits on March 28, 1838, and all subdivisions added to the city prior to December 31, 1859.

\*Grant (Ulysses S.) Home, 511 Bouthiller Street.

#### Knox County

Galesburg, \*Old Main, Knox College, Knox College campus.

#### La Salle County

Ottawa, Hossack, John, House, 210 West Prospect Street.

Ottawa vicinity, \*Old Kaskaskia Village, 4 miles west of Ottawa on U.S. 8.

Ottawa vicinity, \*Starved Rock, 6 miles from Ottawa on Illinois 71, Starved Rock State Park.

#### McDonough County

Macomb, McDonough County Courthouse, Public Square.

#### McLean County

Bloomington, Clover Lawn (David Davis Manson), 1000 East Monroe.

### Macoupin County

Mount Olive, Union Miners Cemetery, 0.5 mile north of city park.

# Madison County

Collinsville vicinity, \*Cahokia Mounds, 7850 Collinsville Road, Cahokia Mounds State

### Massac County

Brookport vicinity, \*Kincaid Site, east of Brookport on the Ohio River (also in Pope

Metropolis vicinity, Fort Massac, southeast of Metropolis on the Ohio River.

### Menard County

Petersburg vicinity, Lincoln's New Salem Village, south of Petersburg, New Salem State Park.

### Morgan County

Jacksonville, Duncan Mansion (Elm Grove), 4 Duncan Place.

### Ogle County

Grand Detour, \*Deere, John, Home and Shop,

### Peoria County

Kickapoo vicinity, Jubilee College, on U.S. 150 and Interstate 74, northwest of Kickapoo.

### Pike County

Pittsfield, Pittsfield East School, 400 East Jefferson.

### Pope County

\*Kincaid Site (see Massac County).

# Randolph County

Elis Grove vicinity, \*Menard, Pierre, House, Port Kaskaskia State Park.

Modoc vicinity, \*Modoc Rockshelter, 2 miles north of Modoc.

Prairie du Rocher vicinity, \*Fort du Chartres, terminus of Illinois 155, west of Prairie du Rocher, Fort Chartres State Park.

#### Rock Island County

Rock Island, Denkmann-Hauberg House, 1300 24th Street

Rock Island, Rock Island Arsenal, Island of Rock Island.

#### St. Clair County

Cahokia, \*Church of the Holy Family, East First Street

Cahokia, Old Cahokia Courthouse, corner of West First and Elm Streets.

East St. Louis, \*Eads Bridge, spanning the

Mississippi River (see St. Louis, Mo.). Lebanon vicinity, Emerald Mound and Vil-lage Site, 3.5 miles northeast of Lebanon.

#### Sangamon County

Springfield, Edwards Place, 700 North Fourth Street

Springfield, Lincoln Home National Historic Site, Eighth and Jackson Streets. Springfield, \*Lincoln Tomb, Oak Ridge

Cemetery.

Springfield, \*Lindsay, Vachel, House, 603

South Fifth Street. Springfield, \*Old State Capitol, bounded by Fifth, Sixth, Adams, and Washington Streets.

#### Will County

Joliet vicinity, \*Illinois and Michigan Canal. 7 miles southwest of Jollet on U.S. 6, Channahon State Park,

Lockport, Will County Historical Society Headquarters (Illinois and Michigan Canal Office Building), 803 South State Street.

### Winnebago County

Rockford, Tinker Swiss Cottage, 411 Kent Street.

#### INDIANA

Dearborn County

Aurora, Hillforest (Forest Hill), 213 Fifth Street.

### Howard County

Kokomo, Seiberling Mansion, 1200 West Sycamore Street.

#### Knox County

Vincennes, George Rogers Clark National Historical Park.

Vincennes, "Harrison, William Henry, Home, (Grouseland), 3 West Scott Street.

### Marion County

Indianapolis, Allison Mansion, 3200 Cold Spring Road.

Indianapolis, \*Harrison, Benjamin, Home, 1204 North Delaware Street.

Indianapolis, Military Park, bounded on the west by Blackford Street, on the north by New York Street, on the north by New York Street, on the east by West Street, and on the south by the canal. Indianapolis, Old Pathology Building, 2000 West Washington Street, Central State

Hospital.

dianapolis, \*Riley, Jame. House, 528 Lockerbie Street. Indianapolis, James Whitcomb,

Indianapolis, Woodruff Place, 1700-2000 East Michigan and East 10th Streets (500-1000 North).

#### Porter County

Porter vicinity, \*Bailly, Joseph, Homestead, 0.5 mile west of Porter on U.S. 20.

### Posey County

New Harmony, \*New Harmony Historic Dis-trict, Main Street between Granary and Church Streets.

# St. Joseph County

South Bend, Old Courthouse (Second St. Joseph County Courthouse), 112 South Lafayette Road.

#### Spencer County

Lincoln City, Lincoln Boyhood National Memorial.

#### Tippecanoe County

Lafayette, Fowler, Moses, House, corner of 10th and South Streets.

Lafayette, Tippecanoe County Courthouse, Public Square.

Lafayette vicinity, Fort Ouistenon, SE¼ SE¼ sec. 28, T. 23 N., R. 5 W. Lafayette vicinity, \*Tippecanoe Battlefield, 7 miles northeast of Lafayette on Indiana

### Vanderburgh County

Evansville, Evansville Post Office, 100 block northwest Second Street.

Evansville, Former Vanderburgh County Sheriff's Residence, Fourth Street between Vine and Court Streets.

Evansville, Old Vanderburgh County Courthouse, entire block bounded by Vine, Fourth, Court and Fifth Streets.

Evansville, Willard Library, 21 First Avenue. Evansville vicinity, \*Angel Mounds, east of Evansville, Angel Mounds State Memorial.

#### Vigo County

Terre Haute, \*Debs, Eugene V., Home, 451 North Eighth Street.

### Washington County

Salem, Hay-Morrison House, 106 South College Avenue.

# Wayne County

Centerville, Centerville Historic District, bounded on the north by the corporation line, on the east by Third Street, on the south by South Street, and on the west

by Willow Grove Road.
Fountain City, \*Coffin, Levi, House, 115
North Main Street.

### Allamakee County

Marquette vicinity, Effigy Mounds National Monument, 3 miles north of Marquette on Iowa 13 (also in Clayton County).

#### Cedar County

West Branch, Herbert Hoover National Historic Site.

### Cerro Gordo County

Mason City, Adams Building (Mason City National Bank), 4 South Federal Avenue. Mason City, Park Inn Hotel, 15 West State Street.

#### Cherokee County

Cherokee vicinity, \*Phipps Site, 3 miles north of Cherokee.

### Clayton County

Effigy Mounds National Monument (see Allamakee County).

# Crawford County

Dow City vicinity, The Dow House, just out-side edge of town on the south end of Prince Street.

# Dubuque County

Dubuque, Dubuque City Hall, 50 West 13th Street.

Dubuque, Dubuque County Courthouse, 720 Central Avenue.

Dubuque, Dubuque County Jail, 36 East Eighth Street.

Dubuque, Orpheum Theatre and Site, 405 Main Street.

# Iowa County

Middle Amana, \*Amana Villages, northeastern Iowa County.

#### Johnson County

Iowa City, Old Capitol, University of Iowa-campus, bounded by Washington, Madi-son, Jefferson, and Clinton Streets.

#### Lee County

Kokuk, Brown, Dr. Frank, House, 318 North Fifth Street.

#### Louisa County

Toolesboro vicinity. \*Toolesboro Mound Group, north of Toolesboro.

#### Lyon County

Sloux Falls vicinity, \*Blood Run Site, south of Sloux Falls at the junction of Blood Run Creek and the Big Sioux River (also in Lincoln County, S. Dak.).

#### Marshall County

Marshalltown, Marshall County Courthouse, bordered by Center, Main, and Church Streets, and First Avenue.

#### Mills County

Glenwood vicinity, Pony Creek Park, north-east of Glenwood on Pony Creek.

### Montgomery County

Red Oak, Chautaugua Park, Oak Street.

#### O'Brien County

Sutherland vicinity, "Indian Villiage Site (Wittrock Area), 3 miles east of Suther-

#### Polk County

Des Moines, Terrace Hill (Hubbell Mansion), 2300 Grand Avenue.

#### Pottawattamie County

Council Bluffs, \*Dodge, Grenville M., House, 605 South Third Street.

Council Bluffs, Pottawattamie County Jail, 226 Pearl Street.

### Story County

Ames, \*Knapp-Wilson House, The Farm House, Iowa State University campus.

# Van Buren County

Keosauqua vicinity, Bentonsport, east of Keosauqua on the Des Moines River.

### Woodbury County

Sioux City. \*Sergeant Floyd Monument, Glenn Avenue and Lewis Road.

### MANSAS

# Allen County

Iola, Allen County Jail, 204 North Jefferson Street

Iola vicinity, Funston Home, 4 miles north of Iola on U.S. 69.

### Anderson County

Garnett, Anderson County Courthouse, Fourth and Oak Streets.

### Atchison County

Atchison, Atchison Post Office, 621 Kansas

Earhart, Amelia, Birthplace, 223 Atchison, Earlie North Terrace.

Atchison, Howe, Edgar W., House, 1117 North Third Street.

Atchison, Mount Saint Scholastica Convent, 801 South Eighth Street.

Atchison, Price Villa, 801 South Eighth Street.

# Barber County

Medicine Lodge, Nation, Carry, Home, 211 West Fowler Avenue.

Medicine Lodge vicinity, \*Medicine Lodge Peace Treaty Site, just south and east of Medicine Lodge.

### Barton County

Great Bend vicinity, Walnut Oreck Crossing, east of Great Bend, off U.S. 56.

Pawnee Rock vicinity, Pawnee Rock, 0.2 mile north of Pawnee Rock of U.S. 56.

Fort Scott, Fort Scott, Historic Area and other Kansas Historic Areas.

Fort Scott, Union Block, 24 South Main Street.

#### Chase County

Cottonwood Falls, Chase County Courthouse, on the square at the south end of Broadway.

Cottonwood Palls vicinity, Wood, House, 0.5 miles east of Cottonwood Falls Strong City vicinity, Springhill Farm and Stock Ranch House, 3 miles north of Strong City on Kansas 177.

#### Clark County

Ashland, First National Bank, northwest corner of Eighth and Main Streets.

#### Dickinson County

Abilene, Eisenhower Home, 201 Southeast Fourth Street.

Solomon, Union Pacific Railroad Depot, Third Street between Walnut and Pine Streets.

#### Doniphan County

Fanning vicinity, Fanning Archeological Site, c. 1 mile north of Fanning. Highland, Irvin Hall, Highland Community

Junior College, Highland Community Junfor College campus.

Highland vicinity, Iowa, Sac, and Fox Pres-byterian Mission (Highland Presbyterian Mission), 1.5 miles east of Highland on U.S. 36 and 0.2 mile north of K-136. White Cloud, Poulet House, Poplar Street

between First and Second Streets.

#### Douglas County

Baldwin, Old Castle Hall, 513 Fifth Street, Lawrence, Blood, Colonel James, House, 1015 Tennessee

Lawrence, \*Haskell Institute.

Lawrence, Ludington House, 1613 Tennessee Street.

Lawrence, Old Lawrence City Hall (Watkins National Bank), 1047 Massachusetts Street. Lawrence, Old West Lawrence Historic District, bounded approximately by Tennessee, Eighth, Indiana, and Sixth.

Lecompton, Constitution Hall, Elmore Street between Woodson and Third Streets. Lecompton, Lane University.

# Ellis County

Ellis, Chrysler, Walter P., House, 104 West 10th Street.

Hays, Fort Hays, Frontier Historical Park. Victoria, St. Fidelis Catholic Church, southeast corner of St. Anthony and Delaware Streets.

Victoria vicinity, Grant, George, Villa, 7 miles southeast of Victoria.

### Ellsworth County

Kanopolis, Fort Harker Guardhouse, corner of Wyoming and Ohio Streets.

### Finney County

Gorden City, Windsor Hotel, 421 North Main Street.

#### Ford County

Dodge City, Mueller-Schmidt House, 112 East

Dodge City vicinity, \*Santa Fe Trail Remains, 9 miles west of Dodge City on U.S.

### Franklin County

Ottawa, Dietrich Cabin, Main and Fifth Streets.

Ottawa, Downtown Ottawa Historic District, east side of the 200 block of South Main Street, plus 135 South Main Street. Ottawa, Franklin County Courthouse, Court-

house Square on Main Street, between Third and Fourth Streets.

Ottawa vicinity, Jones Tauy, House, c. 3 miles northeast of Ottawa.

Williamsburg vicinity, Silkville, 2.5 miles southwest of Williamsburg on U.S. 50.

### Geary County

Junction City vicinity, First Territorial Capitol, on K-18 in Fort Riley Military Reservation.

#### Grant County

Ulysses vicinity, \*Wagon Bed Sprin miles south of Ulysses on U.S. 270. \*Wagon Bed Springs, 12

#### Harvey County

Newton, Warkentin House, 211 East Pirst Street.

Newton, Warkeniin Mill, Third and Main Streets.

North Newton, Bethel College Administration Building, Bethel College Campus.

### Johnson County

Fairway, \*Shawnee Mission, 53d Street at Mission Road.

Leawood, Majors, Alexander, House, 8145 State Line Road. (Also in Jackson County. Mo.)

### Kingman County

Kingman, Kingman City Building, northeast corner of Main Street and Avenue C.

### Kiowa County

Greensburg, Greensburg Well, Sycamore Street.

### Leavenworth County

Lansing vicinity, Lansing Man Archeological Site, 1 mile east of Lansing to Kansas 5, 0.66 mile south, and 0.25 mile east.

Leavenworth, Brewer, David J., House, 403 Fifth Avenue.

Espenscheid Building, 205 Leavenworth,

South Fifth Street.
Leavenworth, Fort Leavenworth.
Leavenworth, Harvey, Fred, House, 624 Olive.

### Linn County

Trading Post vicinity, Marais des Cygnes Massacre Site, 5 miles northeast of Trading

# Logan County

Russell Springs, Old Logan County Court-house, Main Street.

### Lyon County

Emporia, White, William Allen, House, 927 Exchange Street.

Hartford Collegiate Institute, Hartford, southwest corner of Plumb and College Avenues.

# McPherson County

Lindsborg, Smoky Valley Roller Mill, Mill Street

Lindsborg vicinity, Point Creek Archeological Site, c. 5 miles southwest of Lindsborg Lindsborg vicinity, Sharps Creek (Swenson) Archeological Site.

McPherson, McPherson Opera House, 221 South Main Street.

# Marshall County

Blue Rapids, Blue Rapids Library, east side of the public square.

Blue Rapids vicinity, Alcove Springs, 4 miles north of Blue Rapids on secondary roads Frankfort, Frankfort School, 400 Locust

Marysville vicinity, Hutchinson, Perry, House, Street. 0.5 mile northwest of Marysville on U.S. 71. Waterville, Powell, Samuel, House, 108 West Commercial.

#### Miami County

Osawatomie, Brown, John, Cabin (Samuel Adair Cabin), John Brown Memorial Park.

#### Montgomery County

Independence vicinity, Infinity Archeological Site, 8 miles west of Independence on U.S. 160, 1.5 miles north and 1.5 miles east on a secondary road.

### Morris County

Council Grove, \*Counsel Grove Historic Dis-

Council Grove, Farmers and Drovers Bank, 201 West Main Street.

Council Grove, Last Chance Store, 500 West Main Street.

Council Grove, Old Kaw Mission, 500 North Mission Street.

Council Grove vicinity, William Young Ar-cheological Site, 4.5 miles north of Council Grove.

### Nemaha County

Sebetha vicinity, Old Albany Schoolhouse, 2.7 miles north of Sebetha on Sixth Street.

Ness City, Ness County Bank, Main Street and Pennsylvania Avenue.

Minneapolis vicinity, Minneapolis Archeological Site (140T5), c. 2 miles south of Minnespolis.

### Pawnee County

larned vicinity, Fort Larned National Historic Site, 5 miles west of Larned.

### Pottawatomie County

St. Marys, Pottawatomie Indian Pay Station, off of U.S. 24-40 on Mission Street.

#### Pratt County

Pratt vicinity, Pratt Archeological Site, west of Pratt.

## Republic County

Republic vicinity, Pawnee Indian Village Site, on Kansas 266, 8 miles north of U.S. 38, on the Republican River.

## Rice County

Geneseo vicinity, \*Tobias-Thompson Com-plex, 4 miles southeast of Geneseo. Lyons vicinity, Malone Archeological Site.

# Riley County

Manhattan, Goodnow House, 2301 Classin Road.

### Rush County

La Croose, Rush County Courthouse, 715 Elm Street.

### Saline County

Brookville Hotel, Perry Street. Salina vicinity, \*Whiteford, Price, Site 3 miles east of Salina.

#### Scott County

Scott City vicinity, \*El Cuartelejo, 12 miles north of Scott City, Scott County State

### Sedgwick County

Wichita, The Carey House (Eaton Hotel), 525 East Douglas Avenue. Wichita, Old Sedgwick County Courthouse,

504 North Main Street.

wichita, Scottish Rite Temple, northwest corner of First Street and Topeka. Wichita, University Hall, Friends University, 2000 Parts of First Street, Street,

2000 University Avenue. Wichita, Wichita City Hall, 204 South Main

#### Shawnee County

Topeka, Kansas State Capitol, bounded by Eighth and 10th Avenues and Jackson and Harrison Streets.

Topeka, Pottawatomie Baptist Mission Building, off West Sixth Street, 0.5 mile west of Wanamaker Road.

Topeka, St. Joseph's Catholic Church, 235 Van Buren Street,

### Sumner County

Argonia, Salter Home, 220 West Garfield Street.

Caldwell vicinity, Buresh Archeological Site, northwest of Caldwell on F.A.S. 299.

### Wabaunsee County

Wabaunsee, Beecher Bible and Rifle Church, southeast corner of Chapel and Elm Streets.

#### Wallace County

Wallace vicinity, Pond Creek Station, just east of Wallace on the north side of U.S. 46.

### Washington County

Hanover vicinity, \*Hollenberg (Cottonwood) Pony Express Station, 1.5 miles east of Hanover on a secondary road.

#### Wyandotte County

Kansas City, Huron Cemetery, Minnesota Avenue between Sixth and Seventh Streets

Kansas City, St. Augustine Hall (Mather Hall), 3301 Parellel Avenue,

Kansas City, Trowbridge Archeological Site, between 61st and 63d Streets north of May Lane and Leavenworth Street.

Muncie, Grinter Place, 1420 South 78th Street.

#### KENTUCKY

Bell County Middlesboro vicinity, Cumberland Gap Na-tional Historical Park (also in Claiborne County, Tenn., and Lee County, Va.)

#### Boone County

Union vicinity, Big Bone Lick, 8 miles west of Union on Kentucky 338.

#### Boyle County

Danville. \*Jacobs Hall, Kentucky School for the Deaf, South Third Street. Danville, \*McDowell (Dr. Ephraim) House, 125-27 South Second Street.

Danville, Old Centre, Centre College, West Walnut Street.

Perryville vicinity, \*Perryville Battlefield, west of Perryville on U.S. 150.

# Daviess County

Ownesboro, Old Trinity Episcopal Church, 403 West Fifth Street.

## Fayette County

Lexington, \*Ashland (Henry Clay Home), 2 miles southeast of Lexington on Richmond Road.

Lexington, Clay, Henry, Law Office, 176 North Mill Street.

Lexington, Lincoln, Mary Todd, House, 574 West Main Street.

Lexington, \*Old Morrison, Transylvania Col-

lege, West Third Street between Upper Street and Broadway.

Lexington, West High Street Historic Dis-frict, now consists only of the Rev. Adam Rankin House (215 West High Street), Wil-liam Bowman House (125 West High Street), Dr. John C. and Samuel B. Richardson House (129 West High Street), and the John Leiby House (133 West High Street).

Lexington vicinity, Waveland, 5 miles south of Lexington off U.S. 27.

#### Franklin County

Frankfort, Corner in Celebrities Historic District, bounded roughly by the Kentucky River on the west; by Main Street on the north with extensions northward along morth with extensions northward along Wilkinson and Washington Streets; by Madison and St. Clair Streets on the east; and by Wapping Street on the south with extensions southward to the river.

Frankfort, Glen Willis, Leestown Pike.

Frankfort, Kentucky Governor's Mansion, Control Appendix.

Frankfort, Kentu Capital Avenue.

Frankfort, \*Liberty Hall, 218 Wilkinson Street.

Frankfort, Old Governor's Mansion, 420 High

Frankfort, \*Old Statehouse, Broadway be-tween Lewis and Madison Streets.

#### Green County

Greensburg, The Old Courthouse, Public Square.

#### Hopkins County

Dawson Springs, Hamby Well Building, 120 South Main Street,

### Jefferson County

Louisville, Steamer Belle of Louisville, Carrie Gaulbert Cox Park, 3700 Upper River Road. Louisville, Farmington, 3033 Bardstown Road. Louisville, Jefferson County Courthouse, 527 West Jefferson Street.

Louisville, Kentucky Air National Guard Archeological Site, Standiford Field, at the north end of Grade Lane.

Louisville, \*Louisville Water Company Pumping Station, Zorn Avenue.

Louisville, St. James-Belgravia Historic District, bounded by Wilson Avenue on the north, South Fourth Street on the east Hill Street on the south, and South Sixth Street on the west,

\*Southern National Bank (Old Bank of Louisville), 320 West Main Street. Louisville, \*Taylor, Zachary, House, Spring-field, 5608 Apache Road.

Louisville vicinity, Locust Grove, northeast of Louisville, 561 Blankenbaker Lane.

#### Kenton County

Covington, \*Beard, Daniel Carter, Boyhood Home, 322 East Third Street.

Covington, Kenton County Library, Carnegie Library and Auditorium Building), 1028 Scott Street.

Covington, Riverside Drive Historic District, bounded on the north by Riverside Drive, on the south by Fourth Street, on the east by the Licking River, and on the west by the alley between Greenup and Garrard Streets

Ludlow, Carneal, Thomas, House (Elmwood Hall), 244-246 Forrest Avenue.

#### Larue County

Hodgenville vicinity, Abraham Lincoln Birthplace Natonal Historic Site, 3 miles south of Hodgenville.

### Logan County

Adairville vicinity, Savage Cave Archeological Site, about 1 mile east of Adairville on Kentucky 591.

#### Lyon County

Kuttawa vicinity, Kelly's Suwance Furnace Office, 1.4 miles west of Kuttawa.

#### Madison County

Richmond vicinity, White Hall, Clay Lane, off U.S. 25, 7 miles north of Richmond.

### Mason County

Washington, Washington Historic District, corporate limits of the city of Washington in 1969.

#### Mercer County

Shakertown, \*Shakertown at Pleasant Hill, U.S. 68,

Nelson County

Bardstown vicinity, Federal Hill (My Old

Kentucky Home), 1 mile east of Bardstown on U.S. 150.

#### Ohio County

Paradise vicinity, \*Indian Knoll, 0.5 mile upstream from Paradise ferry landing on the Green River.

#### Scott County

Georgetown, Scott County Courthouse, East Main and Broadway.

#### Shelby County

Simpsonville, Young, Whitney M. Jr., Birth-place, southwest of Simpsonville, off U.S. 60.

#### Warren County

Bowling Green, Moore, Maria, House, 801 State Street.

Bowling Green, Riverview (Hobson House), Hobson Grove Park, Main Street.

### Washington County

Springfield vicinity, Lincoln, Mordecai, House, 5.9 miles north of Springfield on Kentucky 528.

### Woodford County

Versailles vicinity, Crittenden, John Jordan, Birthplace Cabin, 2 miles east of Versailles off U.S. 60.

Versallies vicinity, Jouett, Captain Jack, House, 5 miles southwest of Versailles on Craig's Mill Pike.

#### LOUISIANA

### Avoyelles Parish

Marksville vicinity, \*Marksville Prehistoric Indian Site, Marksville Prehistoric Indian Park State Monument.

### De Soto Parish

Stonewall vicinity, Land's End Plantation, 7 miles southeast of Stonewall on Red Bluff

### East Baton Rouge Parish

Baton Rouge, Magnolia Mound Plantation House, 2161 Nicholson Drive. Baton Rouge, Potts House, 831 North Street.

# East Feliciana Parish

Clinton, The Marston House, Bank Street. Jackson vicinity, Asphodel Plantation and Cemetery, south of Jackson on Louisiana 74.

#### Iberia Parish

New Iberia, The Shadows-on-the-Teche, East Main Street.

#### Iberville Parish

Plaquemine Lock, confluence of Bayou Plaquemine with the Mississippi River.

Iberville Parish, St. Gabriel, St. Gabriel Roman Catholic Church, 0.25 mile south of Louisiana 74 between the Illinois Central Railroad tracks and Louisiana 75.

#### Natchitoches Parish

Melrose, Melrose Plantation, Louisiana 119,

#### Orleans Parish

New Orleans, Big Oak-Little Oak Islands, northeast part of New Orleans; Big Oak is on the east side of Roger's Lagoon, 1.7 miles east of Little Woods; Little Oak is 2.6 miles east of Little Woods.

New Orleans, \*The Cabildo, Jackson Square, Chartres Street, and St. Peter Street.

New Orleans, \*Cable, George Washington House, 1313 Eighth Street.

New Orleans, French Market-Old Meat Market, 800 Decatur Street. New Orleans, French Market-Old Vegetable

Market, 1000 Decatur Street

New Orleans, The Garden District, bounded by properties fronting on Carondelet Street on the north, Josephine Street on the east, Magazine Street on the south, and Louisiana Avenue on the west

New Orleans, \*Girod Nicholas House, 500 Chartres Street.

New Orleans, Hermann-Grima House, 818-

820 St. Louis Street, ew Orleans, "Jackson Square (Place d'Armes), bounded by Decatur, St. Peter, (Place

St. Ann, and Chartres Streets, New Orleans, Lafayette Cemetery No. 1, 1400

Washington Avenue.

New Orleans, \*Lafitte's Blacksmith Shop, 941 Bourbon Street.

New Orleans, Lower Garden District.

New Orleans, \*Madame John's Legacy, 632 Dumaine Street

New Orleans, Mericult House, 533 Royal Street

New Orleans, \*Old Ursuline Convent, 1114 Chartres Street

New Orleans, Pilot House (Ducayet House), 1440 Moss Street New Orleans, \*The Presbytére, 713 Chartres

Street.

New Orleans, St. Mary's Assumption Church, 2030 Constance Street. New Orleans, \*Vieux Carré Historic District.

bounded by the Mississippi River, Rampart Street, Canal Street, and Esplanade Avenue New Orleans vicinity, Fort Pike, north of New Orleans off U.S. 90.

### Plaquemines Parish

Phoenix vicinity, \*Fort de la Boulaye Site, near Phoenix on the Mississippi River, near Louisians. 50.

Triumph vicinity, \*Fort Jackson, 2.5 miles southeast of Triumph on Louisiana 23, on the west bank of the Mississippi River.

Triumph vicinity, \*Fort St. Philip, 2.5 miles southeast of Triumph on Louisiana 23, on the east bank of the Mississippi River.

### Pointe Coupee Parish

Mix vicinity, \*Parlange Plantation House, at junction of Louisiana 1 and 78.

#### Rapides Parish

Alexandria vicinity, Kent Plantation House, west of Alexandria on Bayou Rapides.

# Sabine Parish

Many vicinity, \*Fort Jesup, 7 miles northeast of Many on Louisiana 6, Fort Jesup State Monument.

#### St. Bernard Parish

New Orleans vicinity, Chalmette National Historical Park, 6 miles south of New Orleans.

### St. Charles Parish

Hahnville vicinity, \*Homeplace Plantation House, 0.5 mile south of Hahnville Post Office on Louisiana 18.

#### St. Martins Parish

St. Martinville, St. Martin of Tours Catholio Church, 133 South Main Street.

St. Martinville, U.S. Post Office, corner of Main and Port Streets.

#### West Carroll Parish

Delhi vicinity, \*Poverty Point, 12 miles north of Delhi on Bayou Macon.

### Androscoggin County

Lewiston, Hathorn Hall, Bates College, Bates College campus,

Livermore, The Norlands, The Norlands Road

New Gloucester, Shaker Village, on Route 28.

### Aroostook County

Fort Kent vicinity, Fort Kent Memorial, c. 0.75 mile southwest of Fort Kent off Mains

Littleton vicinity, Watson Settlement Bridge, across the Meduxnekeag Stream, 1 mile west of United States-Canadian border.

#### Cumberland County

Brunswick, First Parish Church, 207 Maine Street

Brunswick, Massachusetts Hall, Bowdoin College, Bowdoin College campus.

Brunswick, \*Stowe, Harriet Beecher, House, 63 Federal Street.

Cape Elizabeth, Spurwink Congregational Church (South Meetinghouse), Spurwink Avenue.

Preeport, Pettengill House (Captain Green-field Pote House), Wolf Neck Road. Gorham, Art Gallery, College Avenue, Uni-versity of Maine campus.

Gorham, McLellan House, Gorham School

Harpswell Center, \*Harpswell Meetinghouse. Harpswell vicinity, Peary, Robert E., Home, Eagle Island.

Naples vicinity, Songo Lock (Cumberland-Oxford Canal), 1 mile off Maine 114 south of Naples

Portland, Clapp, Charles Q., House, 97 Spring Street.

Portland, The Gothic House (John J. Brown House), 86 Spring Street.

\*McClellan-Sweat Mansion, 111 Portland. High Street

Portland, \*Morse-Libby Mansion, 109 Danforth Street

Portland, Park Street Row, 88-114 Park Street.

Spring Street Historic District, Portland. bounded on the northeast by a straight line along Forest Avenue (midway between Cumberland Avenue and Congress Street) across a flatiron block to Free Street, across Free Street and another block to Spring Street, then along Oak Street to High Street, across High Street and another block to Danforth Street; by Danforth Street on the southeast; by Brackett Street on the southwest; by a straight line along Pine Street to Longfellow Square, across the square to Vernon, Avon, and Henry Streets to Deering Place, and from Deering Place to Forest Avenue on the northwest-ortland, \*Tate House, 1270 Westbrook Portland.

Street. Portland, \*Wadsworth-Longfellow House, 487

Congress Street. Portland, Woodman Building, 133-141 Middle

Street. arborough, \*Homer, Winslow, S Winslow Homer Road, Prout's Neck. Scarborough,

Shaker Village (see Androscoggin County). South Casco, Hawthorne, Nathaniel, Boyhood Home, Hawthorne and Raymond Capt Roads

South Windham vicinity, Babb's Bridge, across the Presumpacot River, 2 miles north of South Windham.

#### Franklin County

Farmington vicinity, Nordica Homeslead, Holly Road, 0.5 miles from Route 27.

Popham Beach vicinity to Coburn Gore, Arnold Trail to Quebec, along Kennebec River, through Wyman Lake and Flagstaff Lake, along Deal River and Chain of Ponds to Quebec, Canada (also in Kennebec, Sagadahoc, and Somerset counties).

West Farmington vicinity, Little Red Schoolhouse, south of West Farmington on Wilton Road.

### Hancock County

Blue Hill, Jonathan Fisher Memorial, outer Main Street (Route 15).

Castine, Cate House, corner of Court and Pleasant Streets.

Castine, Fort George Memorial,

Castine, Perkins, John, House, Perkins

East Sullivan vicinity, \*Wickyup (Admiral Eichard E. Byrd Estate), 8 miles northeast of East Sullivan.

Elsworth, Black Mansion, West Maine Street on Route 172.

Northeast Harbor, \*Gilman, Daniel Cott, Summer Home (Over Edge).

### Kennebec County

Arnold Trail to Quebec (see Franklin

County).
Angusta, \*Blaine, James G., House, Capitol and State Streets.

Augusta, Fort Western, Bowman Street.

Augusta, Kennebec Arsenal, Arsenal Street, \*Robinson, Edwin Arlington, House, 67 Lincoln Avenue.

Hallowell, Elm Hill Farm (Merrick Cottage). Litchfield Road.

allowell, Hallowell Historic District, bounded on the west by a line running north 3,465 feet from the intersection of Litchfield Road and Middle Street to a point 93 feet north of Winthrop Street; then by a line running directly east for 1,563 feet; thence southwest from a point 120 feet west of U.S. 201 for a distance of 750 feet to a point on Water Street; thence south along Water Street to a point 62 feet north of the intersection with Winthrop Street; thence southeast toward the Kennebec River for 186 feet; thence southwest 580 feet; thence northwest along an extension of Union Street to Water Street; thence southwest on Water to Temple Street; northwest on Temple to a point 165 feet east of Second Street; then parallel to Second in a southwesterly direction for 1,600 feet to a point 90 feet east of the corner of Second and Litchfield Road; thence west 562 feet to the starting point.

Row House (The Gage Block), 106-114 Second Street.

Hallowell, Vaughn Homestead, Middle Street, off Litchfield Road.

Winslow, \*Fort Halifax.

### Knox County

Camden, The Conway House, Conway Road. Rockport, Rockport Historic Kiln Area, on Rockport harbor at the mouth of the Goose River.

Thomaston vicinity, Knox, Henry, Home, Montpeller, northeast of Thomaston on

Maine 131.

Vicinity of Warren, Union, Appleton, and Searamont, Georges River Canal, Upper Falls, Georges River in Warren to Union town line, extending to Quantabaccok Pond in Searsmont (also in Waldo County).

Vinalhaven, The Vinalhaven Galamander, Bandstand Park.

# Lincoln County

Alna Center, Alna Meetinghouse, Maine 218. Damariacotta, Chapman-Hall House, Main and Vine Streets.

Damariscotta vicinity, Damariscotta Oyster Shell Heaps, Damariscotta River north of

Damariscotta,

Dresden, Bowman-Carney House, 0.5 mile borth of Maine 197 and west of Maine 128. Dresten, Pownalborough Courthouse, Cedar Grove Road.

Edgecomb, Fort Edgecomb Memorial, on Davis Island in the Sheepscot River.

Pemaquid vicinity, Harrington Meetinghouse, northwest of Pemaquid on Old Harrington Road.

Pemaquid Beach vicinity, Fort William Henry, northwest of Pemaquid Beach.

Pemaquid Beach vicinity, Pemaquid Restoration and Museum, Pemaquid Point.

Waldoboro vicinity, German Church and Cemetery, Maine 32, 1 mile south of Waldoboro.

Wiscasset, \*Nickels-Sortwell House, north-east corner of Main and Federal Streets. Wiscasset, Scott, George, House (Octagon House), Federal Street.

Wiscasset, U.S. Customhouse (Old Customhouse) and Post Office, Water Street. Wiscasset, Wiscasset Jall and Museum, Maine

Oxford County

218.

Bethel, Mason, Dr. Moses, House (Ada Durrell House), Broad Street.

Fryeburg Center vicinity, Hemlock Bridge, across the Old Course Saco River, northeast of Fryeburg Center.

Newry vicinity, Sunday River Bridge, across the Sunday River west of Newry.

Porter vicinity, Porter-Parsonfield Bridge, 0.5 mile south of Porter (also in York County). South Andover, Lovejoy Bridge, across the Ellis River.

Wilsons Mills vicinity, Bennett Bridge, across the Magalloway River 1.5 miles south of Wilsons Mills.

#### Penobscot County

Bangor, Bangor House, 174 Main Street. Bangor, Blake House, 107 Court Street.

Bangor, Grand Army Memorial Home, 159 Union Street.

Bangor, Morse Bridge, Valley Avenue, across Kenduskeag Stream.

Bangor, Symphony House, 166 Union Street. Robyville, Robyville Bridge, across the Kenduskeag Stream.

#### Piscataquis County

Brownville Junction vicinity Katahdin Iron Works, 5 miles north of Brownville Junction on Route 11, follow gravel road for 6

Guilford vicinity, Low's Bridge, across the Piscataquis River between Guilford and Sangerville.

# Sagadahoc County

Arnold Trail to Quebec (see Franklin County).

Bath, Percy and Small Shippard, 451 Washington Street.

Bath, Seguin (tugboat), Bath Marine Museum. Bath, U.S. Customhouse and Post Office, 25

Front Street. Bath, Winter Street Church, corner of Wash-

ington and Winter Streets.

Popham Beach vicinity, Fort Popham Memorial, north of Popham Beach on Hunnewell Point.

Popham Beach vicinity, Popham Colony Site, northeast of Sabino Head at the end of

Richmond, Southard Block, 25 Front Street.

# Somerset County

Arnold Trail to Quebec (see Franklin County)

New Portland, vicinity, New Portland Wire Bridge, Wire Bridge Road, over the Carrabassett River.

### Waldo County

Georges River Canal (see Knox County) Prospect vicinity, \*Fort Knox State Park, Searsport, Penobscot Marine Muser Museum, Church Street.

Stockton Springs vicinity, Fort Pownatt Memorial, southeast of Stockton Springs on Fort Point.

#### Washington County

Columbia Falls, Ruggles House, Main Street,

Eastport, Fort Sullivan, Moose Island; Bar-racks, 74 Washington Street. Machiasport vicinity, Fort O'Brien (Fort Machias), south of Machiasport on secondary road

St. Croix Junction vicinity, St. Croix Island National Monument, on the international boundary, in the St. Croix River.

#### York County

Biddeford, First Parish Meetinghouse, Old Pool Road.

Eliot vicinity, Frost Garrison and House, Frost's Hill.

Kittery Point, \*Lady Pepperrell House, Maine 103.

Kittery Point vicinity, Fort McClary, off Maine 103 near Fort McClary State Park, Porter vicinity, Porter-Parsonfield Bridge (see Oxford County).

South Berwick, \*Hamilton, Jonathan, House, Vaughan's Lane and Old South Road.

York, Hancock, John, Warehouse, Lindsay Road.

York, \*Old York Gaol, 4 Lindsay Road. York vicinity, \*McIntire Garrison House, 5 miles west of York on Maine 91.

#### MARYLAND

### Allegany County

Chesapeake and Ohio Canal National Historical Park (also in Frederick, Montgomery, and Washington Counties, Md.; in D.C.; and Morgan County, W. Va.). La Vale, La Vale Tollgate House, U.S. 40.

Oldtown, Cresap, Michael, House, north side of Main Street at Green Spring Road.

### Anne Arundel County

Annapolis, Artisan's House, 43 Pinkney Street.

Annapolis, \*Brice House, 42 East Street. Annapolis, \*Chase-Lloyd House, 22 Maryland Avenue.

Annapolis, \*Colonial Annapolis Historic District, district boundaries approximate those of the city plan of 1695.

\*Hammond-Harwood Annapolis, Maryland Avenue and King George Street. Annapolis, \*Maryland Statehouse, State Circle.

Annapolis, \*Paca House and Garden, 186 Prince George Street.

Annapolis, Pinkney-Callahan House, 5 St. John's Street. Annapolis, \*U.S. Naval Academy, Maryland

Avenue and Hanover Street. Annapolis, \*Whitehall, off St. Margaret's

Road. Crownsville vicinity, Belsoir, approximately 0.5 mile east of Crownsville on Maryland

178 Davidsonville vinicity, All Hallows' Church, intersection of Maryland 2. All Hallows' Church Road, and South River Club Road. Friendship vicinity, Holly Hill, Maryland 261,

1.5 miles east of Solomon's Island Road. Galesville vicinity, Cedar Park, 4.4 miles south of intersection of Maryland 214 and 468 and 1.5 miles north of intersection of Maryland 255 and 468.

Galesville vicinity, \*Tulip Hill, c. 2.5 miles west of Galesville on Owensville Road. Harwood vicinity, Larkin's Hill Farm, off Maryland 2 on Mill Swamp Road.

Harwood vicinity, Larkin's Hundred, on Mill Swamp Road, 1 mile east of Maryland 2 and 0.9 mile west of Maryland 468.

Harwood vicinity, Mary's Mount, 0.5 mile east of Maryland 2 and south of Mill Swamp Road.

Harwood vicinity, Obligation, west side of Maryland 2, 0.2 mile south of intersection of Maryland 2 and Mill Swamp Road.

Owensville vicinity, Evergreen, Sudley Road, 2 miles southeast of Maryland 255. Sandy Point, Sandy Point Farm House, Sandy Point State Park.

South River vicinity, The South River Club, South River Club Road, 1 mile east of Maryland 2 and 0.4 mile west of Maryland

Woodland Beach vicinity, \*London Town Publik House, south bank of the South River, c. 0.5 mile northeast of Woodland Beach.

#### Baltimore (independent city)

\*Baltimore and Ohio Transportation Museum and Mount Clare Station, Pratt and Pop-

pleton Streets.

Bolton Hill Historic District, bounded on the north by North Avenue, on the northeast by Mount Royal Avenue, on the east by Cathedral Street, on the south by Dolphin Street, and on the southwest by Madison Avenue.

\*Carrollton Viaduct, Gwynn's Falls near Carroll Park.

Clifton Park Valve House, 2801 Hartford Road.

\*U.S. Frigate Constellation, Pier 1, Pratt Street.

Cylburn House and Park Historic District, 4915 Green Spring Avenue.

Dickeyville Historic District, within the Balti-more city line, north and south of Gwynn's Falls, east and west sides of Forest Park Avenue.

Eastern Female High School, 249 Aisquith Street

Federal Hill Historic District, bounded on the east by Covington Street, on the north by Hughes Street, on the west by Charles Street, and on the south by Hamburg

Fells Point Historic District, bounded on the north by Aliceanna Street, on the east by Wolfe Street, on the south by the harbor, and on the west by Dallas Street

\*First Unitarian Church, 2-12 West Franklin Street

\*The Flag House, 844 East Pratt Street

Fort McHenry National Monument and Historic Shrine, Locust Point, at the eastern end of Fort Avenue.

Franklin Street Presbyterian Church and Parsonage, 100 West Franklin Street and 504 Cathedral Street (parsonage). \*Homewood, North Charles and 34th Streets.

Lombard Street Bridge, Lombard Street over Jones Falls Stream.

Mother Seton House, 600 North Paca Street. \*Mount Clare, Carroll Park.

\*Mount

Vernon Place Historic District, Mount Vernon Place and Washington Place. Vernon Place United Methodist Church and Asbury House, 2-10 East Mount Vernon Place.

\*Old Roman Catholic Cathedral (Minor Ba-

silica), 401 Cathedral Street.

Otterbein Church, 112 West Conway Street. \*Peale's Baltimore Museum (Municipal Museum of the City of Baltimore), 225 North Holliday Street.

\*Phoenix Shot Tower, southeast corner of

Payette and Front Streets.
\*Poe, Edgar Allan, House, 203 Amity Street.
\*St. Mary's Seminary Chapel, 600 North Paca Street.

# Baltimore County

Brooklandville, Brooklandwood, Falis Road. Lutherville, Lutherville Historic District, North of I-695, west of York Road, south of Ridgely Road, and east of Lutherville-

Riderwood Drive.

Relay, "Thomas Viaduct, Baltimore & Ohio Railroad, across the Patapsco River between Relay and Elkridge (also in Howard

Stevenson vicinity, Fort Garrison, Garrison Farms Court, south of Stevenson.

Towson, Baltimore County Courthouse, Washington Avenue between Pennsylvania and Chesapeake Avenues.

Towson, Hampton National Historic Site, Hampton Lane, I mile north of Interstate

Towson, \*Sheppard and Enoch Pratt Hospifal, Charles Street Avenue.

#### Calvert County

Adelina vicinity, Tancy Place, south of Adelina on Maryland 508.

Lower Marlboro, Grahame House, 0.2 mile northeast of Maryland 262 and 523. Owings vicinity, Maidstone, northwest of Owings on Chesapeake Road. Parran, Cornehill, Parran Road.

#### Caroline County

Greensboro vicinity, Willow Grove, Maryland 457, 2.5 miles southeast of Maryland 213.

#### Carroll County

Union Mills, Union Mills Homestead Historic District, intersection of U.S. 140 and Deep Run Road.

#### Cecil County

Cecilton, Greenfields on U.S. 213.

Perryville, Principio Furnace, on Post Road,

1.5 miles east of Perryville, Chesapeake City, \*Old Lock Pump House, Chesapeake and Delaware Canal, U.S. 213. Perryville, Rogers Tavern, West Main Street.

#### Charles County

Port Tobacco, \*Habre-de-Venture (Thomas Stone House), Rose Hill Road.

#### Dorchester County

El Dorado, Rehoboth, Punkum Road.

#### Frederick County

Catoctin Furnace, Catoctin Furnace Historic District, on U.S. 15, 12 miles northwest

Chesapeake and Ohio Canal National Historical Park (see Allegany County)

Frederick, Hanson-Thomas Houses, 108 and 110 West Patrick Street.

Frederick, Hessian Barracks, 242 South Market Street.

Frederick, The Historical Society of Frederick County Building, 24 East Church Street. Frederick, Rose Hill Manor, 1611 North Market Street.

#### Garrett County

Grantsville vicinity, \*Casselman's Bridge, National Road, east of Grantsville on U.S. 40. Grantsville vicinity, Fuller-Baker Log House, 0.5 mile west of Grantsville on U.S. 40.

## Harford County

Bel Air, Hays-Heighe House, 401 Thomas Run Road

# Howard County

Elkridge vicinity, \*Thomas Viaduct, Balti-more & Ohio Railroad (see Baltimore County),

Ellicott City, \*Ellicott City Station.

Ellicott City vicinity, \*Doughoregan Manor, 8 miles west of Ellicott City on Manor Lane. Savage, Bollman Railroad Truss, Gorman and Savage Roads.

### Kent County

Chestertown, \*Chestertown Historic District, bounded roughly by the Chester River on the southeast, Cannon Street on the southwest, Cross Street on the northwest, and Maple Avenue on the northeast. Chestertown, Denton House, 107 Water

Street.

Chestertown, Godlington Manor, Wilkins

Chestertown, Widehall, 101 Water Street. Sassafras, Rich Hill, The Griffith House, on Maryland 299 south of Sassafras.

### Montgomery County

Chesapeake and Ohio Canal National Historical Park (see Allegany County),
Forest Glen, National Park Seminary His-toric District, Linden Lane.

Glen Echo, \*Barton (Clara) House, 5801 Orford Road.

Sandy Spring, Sandy Spring Friends Meet-inghouse, Meeting House Lane.

### Prince Georges County

Accokeek vicinity, \*Accokeek Creek Site, op-posite Mount Vernon on the Potomic River, west of Piscataway Park.

Accokeek vicinity, Piscataway Park, across the Potomac River from Mount Vernon. Croom vicinity, Bellefields, north side of

Dudley Station Road, 0.3 mile south of Croom.

Laurel vicinity, \*Montpelier, Maryland 197. Rosaryville vicinity, "His Lordship's Kind-ness, 3.5 miles west of Rosaryville. Seat Pleasant, St. Matthew's Church, Addi-

son Road and 62d Place.

Upper Marlboro, Mount Pleasant, Mount Pleasant Road.

Washington, D.C., vicinity, Fort Washington, 5.5 miles south of District of Columbia line on Maryland 210, west on Old Fort Road.

### Queen Annes County

Queenstown, Bloom Road and U.S. 50. Bloomingdale, Bloomingdale Queenstown, Bowlingly, off Route 18.

### St. Marys County

Chaptico, Bachelor's Hope, off Maryland 238. Compton vicinity, St. Francis Xavier Church and Newtown Manor House, 1.5 miles south of Compton on Maryland 243.

Drayden vicinity, Porto Bello, east of Drayden

on Maryland 244.

Drayden vicinity, \*West St. Mary's Memor, c. 1 mile east of Drayden on the St. Mary's

Hollywood vicinity, \*Resurrection Manor. C.

4 miles east of Hollywood. Hollywood vicinity, Sotterley, east of junc-tion of Maryland 245 and Vista Road. St. Clement's Island Historic District, south of Colton Point in the Potomac River.

St. Mary's City, \*St. Mary's City Historic District, bounded on the west by the St. Mary's River, on the south by St. Inigoes Creek and a branch of Broome (Hill) Creek, and on the north by Chancellor's (Fisherman or St. John's) Creek; the eastern boundary extends south and east about 2 miles across the peninsula from Chancellor's Creek to Broome Creek

### Somerset County

Princess Anne, Teackle Mansion (Beckjord Mansion), Mansion Street.

Easton vicinity, \*Wye House, 6.9 miles north-west of Easton on Miles Neck River.

# Washington County

Boonsboro vicinity, Washington Monument, east of Boonsboro in Washington Monament State Park. Chesapeake and Ohio Canal National Hu-

torical Park (see Allegany County). Harpers Ferry National Historical Park (see Jefferson County, W. Va.). Sharpsburg, Antietam National Battlefield

# Wicomico County

Salisbury, Grillis-Grier House, 401 North Di-

Salisbury, Pemberton Hall, Pemberton Road. Salisbury, Poplar Hill Mansion, 117 Elizabeth Street.

#### Worcester County

Berlin vicinity, Genesar, southeast of Berlin on Maryland 611, 9 miles south of U.S. 50.

#### MASSACHUSETTS

### Barnstable County

Barnstable, Old Jail, Main Street and Old Jail Lane.

Orleans, French Cable Station, southeast corner of Cove Road and Route 28.

Provincetown, First Universalist Church, 236 Commercial Street.

#### Berkshire County

Lanesborough, St. Luke's Episcopal Church,

Lenox vicinity, \*The Mount (Edith Wharton Estate), south of Lenox on U.S. 7.

North Adams, Freight Yard Historic District, Boston and Maine Freighthouse Area, Troy and Greenfield Railroad Depot and Freight

North Adams, Monument Square-Eagle Street Historic District,

Pittsfield, \*Melville, Herman, House (Arrowhead), Holmes Road.

Pittsfield, \*Hancock Shaker Village, west of

Pittsfield on U.S. 20.
Pittsfield on U.S. 20.
Pittsfield Old Town Hall, 45 East Street.
South Lee, Merrell Tavern, Massachusetts

Stockbridge, Citizens Hall, Stockbrige (In-

terlaken).
Stockbridge, \*Mission House, Main Street.
Stockbridge vicinity, \*Chesterwood (Daniel Chester French Home and Studio), 2 miles west of Stockbridge.

#### Bristol County

Dighton vicinity, Dighton Rock, across the Taunton River from Dighton in Dighton Rock State Park.

Bay Road, 416-535 Bay Road (Foundry Street to the Norton town line) . Easton, North Easton Historic District, bounded roughly by both sides of Lincoln, Main, and Elm streets; south side of Can-

ton; and west side of Route 138. Pairhaven, Fort Phoenix, south of U.S. 6 in Fort Phoenix Park.

Easton, North Easton Railroad Station, off Oliver Street on railroad right-of-way.

New Bedford, \*New Bedford Historic District, bounded by Front Street on the east, Elm Street on the north, Acushnet Avenue on the west, and Commercial Street on the

New Bedford, Old Third District Couthouse, Second and William Streets.

New Bedford, \*U.S. Customhouse, southwest corner, Second and Williams Streets. Essex County

Amesbury, Rocky Hill Meetinghouse and Parsonage, Portsmouth Road and Elm Street, mesbury, \*Whittier, John Greenleaf,

Home, 86 Friend Street. Beverly, Fish Flake Hill (Front Street) Historic District, north and south sides of Front Street from Cabot to Bartlett Streets (excluding the lot on the northwest corner of Front and Cabot Streets).

Boxford, Holyoke-French House, Elm Street and Topsfield Road.

Danvers, \*Derby Summer House, Glen Magna Estate, Ingersoll Street

Gloucester, Lane, Fitz Hugh, House, harbor side of Rogers Street,

lpswich, Choate Bridge, over the Ipswich River, South Main Street. Ipswich, \*Whiple, John, House, 53 South

Main Street.

Lawrence, Essex Company Machine Shop, Union Street, Marblehead, \*Lee, Jeremiah, House, Wash-

ington Street. Newbury, "Spencer-Pierce-Little House, end of Little's Lane, east of U.S. 1A. Newburyport, Market Square Historic District, Market Square and properties fronting on State, Merrimac, Liberty, and Water Streets.

Newburyport, U.S. Customhouse, 25 Water Street

Peabody, Peabody City Hall, 24 Lowell Street, Salem, \*Bowditch, Nathaniel, Home, 9 North Street.

Salem, Essex Institute Historic District, 132-134, 128, 126 Essex Street and 13 Washington Square West, dem, \*Gardner-Pingree House, 128 Essex

Salem, \*Hamilton Hall, 9 Cambridge Street. Salem, Old Town Hall Historic District, 215-231 Essex Street, 121-145 Washington Street, 6-34 Front Street, and Derby

Salem, \*Peabody Museum of Salem, 161 Essex

Street.
alem. \*Petrce-Nichols House, 80 Federal Salem. Street.

Salem, Salem Maritime National Historic Site, Derby Street. Salem, \*Ward, John, House, Essex Institute,

132 Essey Street Saugus, Saugus Ironwork National Historic

Site, off U.S. 1.

Saugus, \*Boardman House, Howard Street. Thacher's Island, Twin Lights, 1 mile off the coast, east of Rockport. Topsfield, \*Parson Capen House, Howlett

Street.

### Franklin County

Buckland, Griswold, Major Joseph, House, Upper Street.

Deerfield, \*Old Deerfield Village Historic District.

#### Hampden County

Chicopee Falls, \*Bellamy, Edward, House, 91-93 Church Street.

Holyoke, Hadley Falls Company Housing Dis-trict, The, center, North Canal, Grover, and Lyman Streets.

Springfield, First Church of Christ, Congregational, 50 Elm Street.

Springfield, Hampden County Courthouse, Elm Street.

Springfield, 1767 Milestones, between Boston and Springfield along the Old Post Road (also in Suffolk, Norfolk, Middlesex, and Worcester Counties)

Springfield, \*Springfield Armory, Armory Square.

### Hampshire County

Amherst, \*Dickinson, Emily, Home, 280 Main Street.

Cummington vicinity, \*Bryant, William Cul-len, Homestead, 2 miles from Cummington on side road.

Pelham, Pelham Town Hall Historic District, Amherst Road at the corner of Daniel Shays Highway.

### Middlesex County

Action, Fraulkner Homestead, High Street. Action, Isaac Davis Trail (Action Trail), from Action, running along Hayward Street, Musket Drive, Minuteman Road, Woodbury Lane, Main Street, Strawberry Hill Road, Barrett's Mill Road, and Barnes Hill Road to Concord.

Arlington, Old Schwamb Mill, 17 Mill Lane and 29 Lowell Street.

Cambridge, Austin Hall, Harvard University campus.

Cambridge, \*Christ Church, Garden Street. Cambridge, Cooper-Frost-Austin House, 21 Linnaean Street.

Cambridge, \*Elmwood (James Russell Lowell Home), Elmwood Avenue,

Cambridge, Fuller, Margaret, House, 71 Cherry Street.

Cambridge, \*Gray, Asa, House, 88 Garden Street.

Cambridge, \*Hastings, Oliver, House, 101 Brattle Street.

Cambridge, Mason, Josiah, House, 79 Moore Street

Cambridge, \*Massachusetts Hall, Harvard University, Harvard University Yard. Cambridge, \*Memorial Hall, Harvard Univer-

sity, Harvard University campus.

Cambridge, \*Sever Hall, Harvard University, Harvard University campus. Cambridge, "University Hall, Harvard University, Harvard University campus.

Cambridge, \*Vassall, John, House (Craigie-Longfellow House), 105 Brattle Street. Concord, \*Emerson, Ralph Waldo, Home,

Lexington Road and Cambridge Turnpike. Concord, Minute Man National Historical Park (also in the towns of Lincoln and Lexington)

Concord, \*Old Manse, Monument Street. Concord, \*Orchard House, Lexington Road, Concord, \*Wright's Tavern, Lexington Road,

opposite the Burying Ground. Concord vicinity, \*Walden Pond, 1.5 miles south of Concord.

Lexington, \*Buckman Tavern, Hancock Street, on the east side of Lexington Green, Lexington, \*Hancock-Clarke House, 35 Hancock Street.

Lexington, \*Lexington Green, Massachusetts and Hancock Streets.

Lowell, Middlesex Canal, runs southeasterly from Lowell to Boston.

Medford, Grace Episcopal Church, 160 High Street.

Medford, \*Royall, Isaac, House, 15 George

Medford, \*Tufts, Peter, House, 350 Riverside

Avenue.
Natick, \*The Parsonage (Horatio Alger House), 16 Pleasant Street,
1767 Milestones (see Hampden County).

Waltham, \*Gore Place, 52 Gore Street.
Waltham, \*The Vale (Theodore Lyman Estate), Lyman and Beaver Streets.

Weston, Golden Ball Tavern, 662 Boston Post Road.

Woburn, Baldwin, Loammi, Mansion, 12 Elm Street.

## Nantucket County

Nantucket, \*Coffin, Jethro, House, Sunset FF131.

Nantucket, \*Nantucket Historic District.

# Norfolk County

John Fitsgerald Kennedy Na-Brookline, tional Historic Site, 83 Beals Street. Brookline, \*Olmsted, Frederick Law, House,

99 Warren Street. Brookline (also in Suffolk County), Olmsted

Park System, encompassing the Back Bay Fens, Muddy River, Olmsted (Leverett) Park, Jamaica Park, Arborway, and Franklin Park

Dedham, \*Fairbanks House, Eastern Avenue and East Street. Milton, \*Forbes, Captain Robert B., House,

215 Adams Street. 1767 Milestones (see Hampden County).

Quincy, \*Adams, John, Birthplace, Franklin Street. Quincy, \*Adams, John Quincy, Birthplace, 141 Franklin Street.

Quincy, Adams National Historic Site, 135 Adams Street.

Quincy, Moswetuset Hummock, on Squantum Street, about 1,000 feet northeast of the intersection with Morrissey Boulevard. Quincy, Quincy Homestead, 34 Butler Road. Quincy, Thomas Crane Public Library, 40

Washington Street.

Quincy, \*United First Parish Church (Unitarian) of Quincy, 1266 Hancock Street.

## Plymouth County

Hingham, \*Old Ship Meetinghouse, Main

Plymouth, \*Cole's Hill, Carver Street.

Plymouth, Old County Courthouse, corner of Leyden and Market Streets.

Plymouth, Pilgrim Hall, 75 Court Street. Plymouth, Plymouth Rock, Water Street.

#### Suffolk County

Belmont, \*Red Top (William Dean Howells House), 90 Somerset Street.

Boston, African Meetinghouse, 8 Smith

Street.
oston. \*Arnold Arboretum, 22 Divinity Boston.

\*Beacon Hill Historic District, Boston. bounded roughly by Beacon Street on the south, the Charles River Embankment on the west, Pinckney and Revere Streets on the north, and Hancock Street on the east.

Boston, \*Boston Athenaeum, 101/2 Beacon Street

Boston, Boston Common and Public Garden, Beacon, Park, Tremont, Boylston, and Arlington Streets

Boston, \*Boston Light, Little Brewster Island, Boston harbor.

Boston, \*Boston Naval Shippard, east of Chelsea Street, Charlestown,

Boston, \*Bunker Hill Monument, Breed's Hill.

Boston, \*U.S.S. Constitution, Boston Naval

Shipyard. Boston, Crowninshield House, 164 Marlborough Street.

Boston, Dorchester Heights National Historic Site, South Boston.

Boston, \*Ether Dome, Massachusetts General Hospital, Fruit Street.

Boston, \*Faneuil Hall, Dock Square.

Boston, First Baptist Church (Brattle Square Church). Commonwealth Avenue Clarendon Street.

Boston, \*First Harrison Gray Otis House, 141 Cambridge Street.

Boston, \*Harding, Chester, House, 16 Beacon Street.

Boston, \*Headquarters House, 55 Beacon

Street.
Boston, \*King's Chapel, Tremont and School Street. Boston.

oston, \*Long Wharf and Customhouse Block, foot of State Street.

Boston, Loring-Greenough House, 12 South Street. Boston.

\*Massachusetts General Hospital, Fruit Street. Boston, \*Massachusetts Historical Society,

1154 Boylston Street. Boston, \*Massachusetts Statchouse, Beacon

Boston, \*Old South Church in Boston, 645

Boylston Street. \*Old City Hall, School and Provi-Boston,

dence Streets Boston, \*Old North Church, Christ Church,

193 Salem Street. Boston, \*Old South Meetinghouse, Milk and

Washington Streets.
Boston, \*Old Statehouse, Washington and

State Streets Boston, \*Old West Church, 131 Cambridge

Street. Boston, Olmsted Park System (see Norfolk

County).
Boston, \*Parkman, Francis, House, 50 Chest-

nut Street Boston, \*Pierce-Hichborn House, 29 North

Square. oston. \*Quincy Market, South Market Boston.

\*Revere, Paul, House, 19 North Boston. Square.

Boston, \*St. Paul's Church, 136 Tremont

Street.
oston. \*Sears, David, House (Somerset Boston, Club), 42 Beacon Street.

Milestones (see Hampden Boston, 1767

County).
Boston, \*Tremont Street Subway, beneath Tremont, Boylston, and Washington Streets.

Boston, \*Trinity Church, Copley Square. Boston, Trinity Rectory, northeast corner of

Clarendon and Newbury Streets. Boston harbor, \*Fort Warren, Georges Island.

Boston-Milton, Paul's Bridge, Neponset Val-ley Parkway, across the Neponset River. Revere, Slade Spice Mill, 770 Revere Beach

Parkway. oxbury. "Garrison, William Lloyd, House, Roxbury. 125 Highland Street.

Roxbury, \*Shirley-Eustis House, 31-37 Shirlev Street

South Boston, Fort Independence, Castle Island.

West Roxbury, \*Brook Farm, 670 Baker Street.

#### Worcester County

Auburn vicinity, \*Goddard Rocket Launching Site, ninth fairway, Pakachoag Golf Course, Pakachoag Road.

Lancaster, \*First Church of Christ, facing the Common

North Uxbridge, Crown and Eagle Mills, 123 Hartford Avenue East,

North Uxbridge, Rogerson's Village Historic District, north and south sides of Hartford Avenue.

Northborough, Northborough Town Hall, northeast corner of West Main and Blake Streets.

1767 Milestones (see Hampden County).

Worcester, \*American Antiquarian Society, 185 Salisbury Street,

Worcester, Elm Park, bounded by Elm, Russell, Highland, and Pleasant Streets, and by private properties on the west and north of Federal and Marmon Places (excludes the property of Worcester High School on Highland Street).

Worcester, Massachusetts Avenue Historic District, between Salisbury Street and Drury Lane

Worcester, Mechanics Hall, 321 Main Street.

#### MICHIGAN

### Alger County

AuTrain vicinity, Paulson House, south of AuTrain.

Christmas vicinity, Bay Furnace, northwest of Christmas off Michigan 28.

Grand Marais, Hill's Store, Grand Marais Avenue.

### Baraga County

Assining, Assining, U.S. 41.

### Barry County

Hastings, Striker, Daniel, House, 321 South Jefferson Street.

### Bay County

Bay City, Fletcher Site, SW4SW4 sec. 16 and NW4NW4 sec. 21, T. 14 N., R. 5 E.

#### Benzie County

Mills Community House, 891 Benzonia, Michigan Avenue.

### Berrien County

Benton Harbor, Shiloh House, Britain Road, Berrien Springs, Berrien Springs Courthouse, north side, corner of Union and Cass Streets.

Harbert, Sandburg House, Birchwood Court. Niles, Lardner, Ring, House, 519 Bond Street. Three Oaks, Union Meat Market, 14 South Elm.

### Calhoun County

Albion, Gardner House, 509 South Superior Street.

Battle Creek, Battle Creek Post Office, 67 East Michigan.

Battle Creek, Penn Central Railway Station (New York Central and Michigan Central Railway Station), West Van Buren.

Marshall, Brooks, Harold C., House (Jabes S. Fitch House), 310 North Kalamazoo Avenue.

Marshall, Capitol Hill School, 603 Washington

Marshall, Honolulu House (Abner Pratt House), 107 North Kalamazoo Street, Marshall, Joy House, 224 North Kalamazoo

Avenue.

arshall, Pratt, Daniel, House (Wright-Brooks House), 122 North High Street. Marshall, Stonehall (Andrew L. Hayer House), 303 North Kalamazoo Street, Marshall, Wagner's Block, 143 West Michigan.

#### Charlevoir County

Beaver Island, Protar, Feodar, Cabin, in Peaine Township on Slop Town Road, Charlevoix, Charlevoix City Park Site, north-

west Charlevolx County.

Charlevoix, Pine River Site, off Michigan Ave-

Charlevoix vicinity, Greensky Hill Mission, east of Charlevoix at intersection of U.S. 31 and County Road 630.

Charlevolx vicinity, O'Neill Site, south of Charlevolx off U.S. 31.

Norwood Township, Pewangoing Quarry, T. 33 N., R. 9 W.

St. James, Mormon Print Shop, Main and Forest Streets.

### Cheboygan County

Mackinaw City, \*Fort Michilimackingo, near Mackinac Bridge, at the terminus of U.S. 21.

Mackinaw City vicinity, Mackinac Point Lighthouse, Michilimackinac State Park.

### Chippewa County

Drummond Township, Fort Drummond, western end of Drummond Island.

Sault Ste, Marie, Johnston, John, House, 415 Park Place.

Sault Ste. Marie, New Fort Brady, Lake Superior State College,

Sault Ste. Maria, Old Fort Brady, bounded by the C.O.E. Service Plaza on the north, by Portage Street on the south, Brady Street on the east, and Bingham Street on the west

Sault Ste. Marie, \*St. Mary's Falls Canal, St. Mary's River.

Sault Ste. Marie, SS Valley Camp, Old Union Cabide dock.

Naomikong Point Site, Strongs vicinity, NE 1/4 sec. 8, T. 47 N., R. 5 W.

#### Clinton County

Ovid, Main Street Building United Church of Ovid, 222 Main Street.

# Delta County

Payette, Fayette State Park, on a peninsula

In Big Bay de Noc, on Michigan 149.

Fayette vicinity, Spider Cave, on Big Bay
de Noc between Fayette and Fairport.

Summer Island, Summer Island Site, Summer Harbor, SE% NW% sec. 27, T. 37 N. B.

19 W.

# Dickinson County

Iron Mountain, Ardis Furnace, Aragon and Antoine Streets.

### Eaton County

Charlotte, Eaton County Courthouse, West Lawrence Avenue at Cochran and Bostwick Streets.

Olivet, Hance House, 217 Yale Street Vermontville, First Congregational Church, 341 South Main Street.

Vermontville, Vermontville Chapel and Academy, North Main Street.

# Emmet County

Cross Village vicinity, Wycamp Creck Site, northeast of Cross Village on the north bank of Wycamp Creek.

Harbor Springs, Blackbird, Chief Andrew J. House (Chief Blackbird Offacea Indian Museum), 368 East Main Street.

Harbor Springs, Shay Complex, Main and Judd Street.

Petoskey, Chesapeake and Ohio Railway Sta-tion (Chicago and West Michigan Rail-way Station, Pere Marquette Railway Sta-tion), Pioneer Park, West Lake Street.

Petoskey, St. Francis Solanus Mission, West Lake Street

Petoskey vicinity, Bay View, northeast of Petoskey on U.S. 131. Ponshewaing, Ponshewaing Point Site, on

Ponshewaing Point.
Walloon Lake, \*Hemingway, Ernest, Cottage

(Windemere), Lake Grove Road.

#### Genesee County

Linden, Linden Mill, Tickner Street.

### Gogebic County

Ironwood, Copper Peak, North Black River Valley Parkway.

#### Grand Traverse County

Traverse City, City Opera House, 106-112 Front Street.

Traverse City, Hannah, Perry, House, 305 Sixth Street

Whitewater Township, Skegemog Point Site.

#### Hillsdale County

Jonesville, Grace Episcopal Church, 360 East Chicago Street.

#### Houghton County

Calumet, Calumet Theatre, 340 Sixth Street. Hancock, Old Main, Quincy Street. Hancock vicinity, Quincy Mine No. 2 Shaft Hoist House, off U.S. 41.

#### Huron County

Bad Axe, Sleeper, Albert E., House, 302 West

Grindstone City, Grindstone City Historic District, on U.S. 25.

Harbor Beach, Murphy, Frank, Birthplace, 142 South Huron Street.

Sebswaing, The Indian Mission, 590 East Bay

#### Ingham County

East Lansing, Eustace Hall (Horticultural Laboratory Building), Michigan State University campus.

East Lansing vicinity, St. Katherine's Chapel, 4050 Meridian Road, east of East Lansing. Lansing, Dodge Mansion, 106 East North Street.

Lansing, Michigan State Capitol, Capitol Avenue at Michigan Avenue.

Mason, Ingham County Courthouse, Jefferson and Ash Streets.

### Ionia County.

Ionia, Hall-Fowler Memorial Library (Frederick Hall House), 126 East Main Street.

### Jackson County

Concord. Mann House, 205 Hanover Street. Grass Lake. Smith, Sidney T., House, Michigan Avenue.

Jackson, Sharp, Ella, House, 3225 Fourth

# Kalamazoo County

Kalamazoo, Kalamazoo State Hospital Water

Tower, Oakland Drive.
alamazoo, Ladies Library A
Building, 333 South Park Street. Kalamazoo, Association

Kalamazoo, Stuart, Charles E., House, 427 Stuart Avenue.

#### Kent County

Ada vicinity, Ada Covered Bridge, across the Thornapple River.

Grand Rapids, Grand Rapids Art Museum (Abrum W. Pike House), 230 Fulton Street East.

Grand Rapids, Heritage Hill Historic District, bounded by Michigan Avenue on the north, Pleasant Street on the south, Union Avenue on the east and by Clarendon Place, Jefferson, and Lafayette Avenues on the

Grand Rapids, Ladies' Literary Club, 61 Sheldon SE.

Grand Rapids, St. Cecilia Society Building, 24-30 Ransom Avenue NE.

Grand Rapids, Turner House (R. C. Allen, Inc., Employees' Clubhouse), 731 Front Street NW.

Grand Rapids vicinity, Group, 2 miles south of Grand Rapids on Indian Mound Drive.

Lowell, Lowell Library, 323-325 Main Street. Lowell vicinity, Fallasburg Covered Bridge, north of Lowell across the Flat River.

#### Keweenaw County

Central, Central Mine Methodist Church, approximately 1 mile north of U.S. 41. Copper Harbor, Fort Wilkins, Fort Wilkins

State Park. Eagle Harbor, Eagle Harbor Schoolhouse. Eagle Harbor, Holy Redeemer Church.

#### Lake County

Marlborough and vicinity, Marlborough Historic District, James Road, W½SW¼, sec. 14, T. 17 N., R. 13 W.

#### Lapeer County

Lapeer, Lapeer County Courthouse, Courthouse Square, Nepessing Street.

#### Leelanau County

Omena, New Mission Church (Omena Presbyterian Church).

#### Lenawee County

Adrian, Civil War Memorial, Monument Park. Adrian, Croswell, Governor Charles, House, 228 North Broad Street.

Blissfield, First Presbyterian Church of Blissfield, 306 Franklin Street.

Cambridge Junction, Walker Tavern (Cambridge State Historical Park), on U.S. 12. Tecumseh, Evans, Musgrove, House, 409-411 East Logan Street.

#### Livingston County

Brighton, Bingham House, 10950 McCabe Road.

Howell, Ann Arbor Railway Station, 126 Wetmore Street.

Rushton vicinity, Olds, Alonzo W., House, 10084 Rushton Road.

### Mackinac County

Gros Cap vicinity, Gros Cap Cemetery, southeast of Gros Cap on U.S. 2. Mackinac Island, Geary, Mathew, House,

Market Street. Mackinac Island, Grand Hotel, Grand Hotel

Avenue. Mackinac Island, Indian Dormitory, Huron

Street. Mackinac Island, \*Mackinac Island, north-

east across the Straits of Mackinac from Mackinaw City.

Mackinac Island, Mission Church, Huron Street.

Mackinac Island, Mission House, Huron Street.

Mackinac Island, Stuart, Robert, (Agency House of the American Fur Co.). Market Street.

St. Ignace, Lasenen Site, 690 South State

Ignace, \*St. Ignace Mission, State and Marquette Streets, Marquette Park.

### Macomb County

Romeo, Romeo Historic District, bounded on the north by Gates Street, running east

and west 2,700 feet north of St. Clair Street; bounded on the south by Durham Drive and a line running east and west 3,180 feet south of St. Clair Street; the western boundary runs north and south 2,940 feet from Main Street; the eastern boundary is 2,400 feet from Main Street.

Sterling Township, Holcombe Site, SW¼
Sterling Township, Holcombe Site, SW¼
Sw¼ sec. 23, T. 2 N., R. 12 E.
Utica vicinity, Clinton-Kalamazoo Canal
(also in Oakland County).

Washington, Washington Octagon House,

5763 Van Dyke.

#### Manistee County

Manistee, Our Saviour's Evangelical Lutheran Church, 300 Walnut Street.

Manistee, Ramsdell Theatre, 101 Maple Street.

#### Marquette County

Marquette, Call House, 450 East Ridge Street. Negaunee vicinity, Jackson Mine, west of Negaunee, sec. 1, T. 47 N., R. 27 W.

### Midland County

Midland, Bradley House, corner of Cook Road and Main Street.

### Monroe County

Monroe, Fix House, Sterling State Park, Monroe, McClelland, Governor Robert, House, 47 East Elm.

Monroe, Nims, Rudolph, House, 206 West Noble Avenue.

Monroe vicinity, Havarre-Anderson Trading Post, North Custer Road at Raisinville

### Muskegon County

Egleston Township, Spring Creek Site, T. 10 N., R. 15 W.

Jackson, Stone Post Office, at the rear of 125

North Jackson Street. Muskegon, Hackley, Charles H., House, 484 West Webster Avenue.

Muskegon, Hume Home, 472 West Webster Avenue.

Muskegon, Muskegon Historic District.

### Newaygo County

Everett Township, Toft Lake Village Site, T. 13 N., R. 12 W.

# Oakland County

Birmingham, Hunter, John W., House, 558 West Maple.

Clinton-Kalamazoo Canal (see Macomb County).

Franklin, Village of Franklin Historic Dis-trict, bounded approximately by the Franklin River and properties fronting on Bowden Street, by Romany Way and Scenic Highway, properties fronting on Franklin Road, and a line extending about 300 feet north of and parallel to Fourteen Mile Road.

Ortonville, Ortonville Mill, 336 Mill Street, Pontiac, Myrick-Palmer House, 223 West Huron Street.

Pontiac, Wisner House (Pine Grove), 405 Oakland Avenue.

Rochester vicinity, Stony Creek Village Historic District, northeast of Rochester on Washington Road.

Troy, Brooks Farm, 3521 Big Beaver Road, Troy, Caswell House, 60 West Wattles Road.

### Oceana County.

Pentwater vicinity, Dumaw Creek Site, The, northeast of Pentwater.

Pentwater vicinity, Green Quarry Site, The, southwest of Pentwater near Silver Lake.

### Oscoda County

Mio, Oscoda County Courthouse, Morence Street.

#### Ottawa County

Holland, Third Reformed Church, 110 West 12th Street.

### Saginaw County

Saginaw, Castle Station Federal Building, South Jefferson at Federal.

Saginaw, Passolt House, 1105 South Jefferson Avenue.

#### St. Clair County

Marine City, Ward-Holland House, 433 North Main Street.

Port Huron, Davidson, W. F., House, 1707 Military Street.

Port Huron, St. Clair River Tunnel, St. Clair River between Port Huron, Mich., and Sarnia, Ontario.

### St. Joseph County

Colon, Farrand Hall, 451 Farrand Road.

Constantine, Barry, Governor John S., House, 380 North Washington Street. Nottawa vicinity, Notiawa Stone School, east of Nottawa, Sturgis Road at Filmore Road.

#### Sanilac County

Minden City vicinity, Sanilac Petroglyphs, off Germania Road, 11 miles west of Minden City.

Port Sanllac, Loop, Joseph M., House, 228 South Ridge Street.

### Shiawassee County

Durand, Grand Trunk Railway Station, 200 Railroad Street

Owosso, Curwood Castle, 224 John Street.

#### Tuscola County

Vassar, McKinley School, 510 Butler Street. Vassar, Smith House, 113-115 Prospect Street.

#### Van Buren County

Paw Paw, Paw Paw City Hall, East Michigan

#### Washtenaw County

Ann Arbor, Ann Arbor Central Fire Station, corner of Fifth Avenue and Huron Street Ann Arbor, Frieze, Henry S., House, 1547 Washtenaw Lane.

Ann Arbor, Judge Wilson House, 126 North Division Street

Ann Arbor, Newberry Hall (Francis W. Kelsey Museum of Archeology), 434 South State Street, University of Michigan campus.

Ann Arbor, Old West Side Historic District, bounded on the north by West Huron Street, on the east by the Ann Arbor Railroad tracks and South Main Street, on the south by Pauline Boulevard and Madison Street, and on the west by South Seventh Street and Crest Avenue.

Ann Arbor, President's House, University of Michigan, 815 South University, University

of Michigan campus. Ann Arbor, Ticknor, Benejah, House, 2781 Packard Road

Ann Arbor, White, Orrin, House (Robert

Hodges Residence), 2940 Fuller Road. Dexter, Gordon Hall (Judge Samuel W. Dex-ter House), 8347 Island Lake Road. Dixboro, Dixboro United Methodist Church,

5221 Church Street.

Ypsianti, Davis, William M., House, 218 North Washington Street.

### Wayne County

Dearborn, Commandant's Quarters, 21950

Michigan Avenue.

Dearborn, \*Fair Lane (Henry Ford Estate), 4901 Evergreen Road.

Dearborn, Greenfield Village, Oakwood Boule-

Detroit, Bagley Memorial Fountain, Woodward and Monroe Avenues.

Detroit, Christ Church, Detroit, 960 East Jefferson Avenue.

Detroit, Fort Street Presbyterian Church, 631 West Fort Street.

Detroit, Fort Wayne, 6053 West Jefferson Avenue.

Detroit, Freer, Charles Lang, House (Merrill-Palmer Institute of Human Development and Family Life), 71 East Ferry Street.

Detroit, Hecker, Colonel Frank J., House, 5510 Woodward Avenue.

Detroit, Indian Village Historic District, bounded by Mack, Burns, Jefferson, and Seminole Avenues.

Detroit, Kahn, Albert, House, 208 Mack Avenue

Detroit, Mariners' Church, 170 East Jefferson

Detroit, Moross House, 1460 East Jefferson. Detroit, Orchestra Hall, 3711 Woodward Avenue.

Detroit, Pewabic Pottery, 10125 East Jefferson Avenue

Detroit, St. Joseph's Roman Catholic Church, 1828 Jay Street. Detroit, SS. Peter and Paul Church (Roman

Catholic), 629 East Jefferson Avenue

Detroit, Sibley House, 976 East Jefferson

Detroit, West Canfield Historic District, Can-field Avenue between Second and Third Streets

Detroit, Whitney, David, House, 4421 Woodward Avenue.

Grosse Re, St. James Episcopal Chapel, 25150 East River Road. Grosse Pointe Farms, Dodge Mansion (Rose

Terrace), 12 Lakeshore Drive.

(Simmons Greenmead Farma Livonia. 38125 Base Line Road.

# Northville, Northville Historic District. MINNESOTA

### Blue Earth County

Mankato vicinity, Seppman Mill, west of Mankato off Minnesota 68.

#### Brown County

New Ulm, Federal Post Office Building, Center Street and Broadway.

New Ulm, Kiesling House, 220 North Minnesota Street.

### Casa County

Barrows vicinity, Crow Wing State Park, miles southwest of Barrows on U.S. 371 (also in Crow Wing and Morrison counties).

### Chisago County

Taylors Falls, Angel's Hill Historic District, Taylors Falls, Munch-Roos House, 360 Bench Street.

Taylors Falls, Taylors Falls Public Library, 417 Bench Street,

### Clearwater County

Lake Itasca vicinity, Itasca Bison Site, NW% NW% sec. 22, T. 143 N., R. 36 W.

# Cook County

Grand Marais vicinity, Grand Portage Na-tional Monument, 38 miles north of Grand Marais.

## Cottonwood County

effers vicinity, Jeffers Petroglyph Site, N½NW¼ sec. 9, T. 107 N., R. 35 W.

#### Crow Wing County

Crow Wing State Park (see Cass County).

### Dakota County

Hastings, Le Duc House, 1629 Vermillion Street

Mendota, Mendota Historic District, bounded on the west by Government Lot 2, sec. 28, 28 N., R. 23 W.; on the southwest by Interstate 55 to Sibley Highway; northeast along Sibley Highway to the intersection of D Street; northwest on D Street to the Chicago & Northwestern Railroad; then directly north to the Dakota-Ramsey County line and thence southwest along the line to the boundary of Government Lot 2 extended north.

Mendota, Sibley House

Mendota, Stoley House.

St. Paul vicinity, "Fort Snelling, bounded irregularly by Minnehaha Park and the Mississippi River (north); Government Lot 2 (east); the east-west quarterline of sec. 28, T. 28 N., R. 23 W., and the municipal airport (south); and a line parallel to and 600 feet northeast of Bloomington Road (west) (also in Hennepin County).

### Goodhue County

Red Wing vicinity, Bartron Site, NW1/4NW1/4 sec. 9, T. 113 N., R. 15 W. Welch vicinity, Fort Sweney Site, SE1/4 sec. 28, T. 113 N., R. 16 W., across the Cannon River from Welch.

### Hennepin County

Bloomington, Pond, Gideon H., House, 401 East 104th Street.

Edina, Cahill School, corner of Eden Avenue and Minnesota 100.

Edina, Grange Hall, corner of Eden Avenue and Minnesota 100.

\*Fort Snelling (see Dakota County)

Minneapolis, American Swedish Institute (Swan J. Turnblad Residence), 2600 Park Avenue.

Attenter, Isaac, House, 1607 Minneapolis, South Fifth Street.

Minneapolis, Butler Brothers Building, First Avenue North at Sixth Street.

Minneapolis, Minnehaha State Park, south of Minnehaha Parkway between Hlawatha Avenue and the Mississippi River.

Minneapolis, \*Pillsbury A Mill, Main Street and Third Avenue SE.

Minneapolis, St. Anthony Falls Historic Disfrict, the district lies on both sides of the Mississippi River from the Plymouth Avenue Bridge on the northwest to 10th Avenue South (west bank) and Sixth Avenue Southeast (east bank) on the southeast; it extends onto the east river shore as far as University Avenue and onto the west river shore to Second Street South. St. Louis Park, St. Louis Park Station, West 36th Street and Alabama Avenue.

### Houston County

Brownsville, Emmanuel Evangelical Lutheran Church (Methodist Episcopal Church), Main Street.

# Itasca County

Grand Rapids vicinity, White Oak Point Site, west of Grand Rapids on the Mississippi River.

# Koochiching County

Little Fork vicinity, Laurel Mounds, W1/2, NE1/4, sec. 32, T. 70 N., R. 26 W.

### Lake County

Two Harbors vicinity, Split Rock Lighthouse, about 20 miles northeast of Two Harbors on U.S. 61.

### Le Sueur County

Le Sueur, Mayo, Dr. William W., House, 118 North Main Street.

### Mille Lacs County

Vineland vicinity, Cooper Site, on the south bank of Ogechie Lake within Mille Lacs-Kathio State Park.

Vineland vicinity, \*Kathio Site, U.S. 169.
Mille Lacs-Kathio State Park.
Vineland vicinity, Petaga Point, on the southeast shore of Ogechie Lake in Mille Lacs-Kathio State Park.

Vineland vicinity, Saw Mill Site, on the northwest side of Lake Ogechie in Mille Lacs-Kathio State Park.

Vineland vicinity, Vineland Bay Site (Kathio School Sife), southwest shore of Mille Lacs Lake above the Rum River outlet and within Mille Lacs-Kathio State Park.

#### Morrison County

Camp Ripley, Old Fort Ripley, sec. 7, T. 131 N. R. 29 W.

Crow Wing State Park (see Cass County). Little Falls vicinity, Charles A. Lindbergh State Park and Lindbergh House, southwest of Little Falls on the Mississippi

#### Nicollet County

Fairfax, Fort Ridgely, sec. 6, T. 113 N., R.

St. Peter, Cox, E. St. Julien, House, 500 North Washington Avenue,

#### Olmsted County

Rochester, 1914 and 1928 Mayo Clinic Buildings, 110-115 Second Avenue.

Stewartville vicinity, Mayowood, northwest of Stewartville on County Road D.

#### Pine County

Pine City vicinity, Connor's Fur Post, at Snake River.

Pine City vicinity, Stumme Mounds, about 4 miles west of Pine City on the Snake

#### Pipestone County

Pipestone vicinity, Pipestone National Mon-ument, I mile north of Pipestone.

#### Ramsey County

Bt. Paul. Burbank-Livingston-Griggs House, 432 Summit Avenue.

St. Paul, \*Fitzgerald, F. Scott, House (Sum-mit Terrace), 599 Summit Avenue.

St. Paul, \*Hill, James J., House, 240 Summit Avenue.

St. Paul, Minnesota State Capitol, Aurora between Cedar and Park.

St. Paul, Old Federal Courts Building, 109 West Fifth Street.

St. Paul, Ramsey, Alexa. South Exchange Street. Alexander, House, 265

#### Redwood County

Redwood Falls vicinity, Lower Sioux Agency, 9 miles east of Redwood Falls off County Route N 2.

#### Rice County

Paribault, Faribault, Alexander, House, 12 Northeast First Avenue.

Northfield, Nutting House, 217 Union Street, Northfield, Rolvang, O. E., House, 311 Manitou Street.

#### St. Louis County

Duluth, Duluth Central High School, Lake Avenue and Second Street.

Duluth, Duluth Union Depot, Fifth Avenue West and Michigan Street.

Hibbing vicinity, "Hull-Rusi-Mahoning Open Pit Iron Mine, Third Avenue East.

Mountain Iron vicinity, \*Mountain Iron Mine, north of Mountain Iron.

Tower vicinity, \*Soudan Iron Mine, Tower-Soudan State Park.

### Scott County

Shakopee, Minnesota Valley Restoration Project/Memorial Park (Shakopee Historic District), Memorial Park.

# Sherburne County

Elk River vicinity, \*Kelley, Oliver H., Homestead, 2 miles southeast of Rik River on U.S. 10.

### Stearns County

Sank Centre, \*Lewis, Sinclair, Boyhood Home, 812 Sinclair Lewis Avenue.

### Steele County

Owatonna, Security Bank and Trust Co. (National Farmers Bank of Owatonna), North Cedar Street and East Broadway.

#### Washington County

Lakeland, Grout House, Minnesota Street between Green and Prairie Streets Marine on St. Crolx, Marine Mill Site, Mill

Reservation, block 47.

Scandia, Hay Lake School, sec. 27, T. 31 N., R. 19 W. Stillwater, Washington County Courthouse,

West Pine Street at South Third Street.
Stillwater vicinity, \*St. Croix Boom Site, 3
miles north of Stillwater on St. Croix River.

#### Winona County

Winons, Winong County Courthouse, Wash-ington Street between Third and Fourth Streets.

Winona vicinity, Pickwick Mill, Hamlet of Pickwick.

#### Yellow Medicine County

Granite Falls vicinity, Upper Sloux Agency, secs. 29, 30, 32, T. 115 N., R. 38 W.

#### Adams County

Natchez, D'Evereux, D'Evereux Drive. Natchez, Dunleith, 84 Homochitto Street. Natchez, King's Tavern, 611 Jefferson Street. Natchez, Natchez Bluffs and Under-the-Hill Historic District.

Natchez vicinity, \*Fatherland Plantation Site, 3 miles southeast of Natchez.

Natchez vicinity, \*Longwood, 1.5 miles southeast of Natchez.

Washington, Jefferson College, North Street.

#### Alcorn County

Corinth, Fort Robinette, Robinette Street. Rienzi, Jacinto Courthouse, Route 1.

### Carroll County

Avalon vicinity, Teoc Creck Sile, SW14SE14 sec. 9, T. 20 N., R. 2 E. Carrollton, George, James Z., Law Office, Washington Street between Lexington and Green Streets.

Carrollton, Merrill's Store, corner of Jackson and Lexington Streets.

Carrollton vicinity, Malmaison Site, 6 miles northeast of Carrollton in N\2SW\4SW\4 NE 1/4 sec. 7, T. 19 N., R. 3 E.

### Claiborne County

Port Gibson, Van Dorn House, Van Dorn Drive

Port Gibson vicinity, Grand Gulf Military State Park, approximately 6 miles west of Port Gibson.

Port Gibson vicinity, Port Gibson Battlefield, 4 miles west of Port Gibson.

Port Gibson vicinity, Windsor Ruins, 12 miles southwest of Port Gibson on Missisalppi 552.

### Copiah County

Wesson, Wesson Hotel, Railroad Avenue and Spring Street.

### Harrison County

Biloxi, Beauvoir, 200 West Beach Boulevard. Gulfport, Milner House (Grass Laurn), 720 East Beach Boulevard.

Gulfport vicinity, Fort Massachusetts, south of Gulfport on Ship Island.

# Hinds County

Bolton vicinity, Champion Hill Battlefield, approximately 4 miles southwest of Bolton. Bovina vicinity, Floyd Mound, NEWSEW sec. 34, T. 16 N., R. 5 E.

Edwards vicinity, Dupree Mound and Village Archeological Site, SE\4NW\4 sec. 21, T. 5 N., R. 3 W.

Jackson, Capitol Green, 100 North State Street

Jackson, City Hall, 203 South President Street.

Jackson, Governor's Mansion, 316 East Capitol Street.

Jackson, Manship House, 412 East Fortification Street.

Jackson, New Capitol, Mississippi Street between North President and North West Streets.

Jackson, Old Capitol, 100 North State Street. Pocahontas, Pocahontas Mound A., SE14 NW1/4 sec. 10, T. 7 N., R. 1 W.

Pocahontas, Pocahontas Mound B., SW 1/4 SE 1/4 sec. 3, T. 7 N., R. 1 W.

Raymond vicinity, Raymond Battlefield, 25 miles southwest of Raymond on Mississippi 18.

Smith's Station vicinity (also in Warren County), Big Black River Battlefield, on both banks of the Big Black River between Smith's Station and Bovina.

Terry vicinity, Berry Mound and Village Archeological Site, center NE34 sec. 12, T. 3 N., R. 1 W.

#### Holmes County

Richland, Eureka Masonic College, on Mississippi 17.

#### Jackson County

Pascagoula, U.S.S. Cairo, Ingalls Shipyard. Jefferson County

Fayette vicinity, Springfield Plantation, 8 miles west of Fayette via Mississippi 553.

Lafayette County

Oxford, \*Faulkner, William, House (Rowan Oak), Old Taylor Road.

### Lauderdale County

Meridian, Grand Opera House, 2208 5th

Meridian, Merrehope, 905 31st Avenue.

#### Lawrence County

Monticello, Longino House, Caswell Street. Lee County

Baldwyn vicinity, Brices Cross Roads Na-tional Battlefield Site, 6 miles west of Baldwyn on Mississippi 370.

upelo, Tupelo National Battlefield, on Mississippi 6 about a mile west of its intersection with U.S. 45.

## Loundes County

Columbus, Lee House (Blewett-Harrison-Lee House), 314 North Seventh Street.

#### Madison County

Mannsdale, Chapel of the Cross, on Mississippi 463, 6 miles northwest of its juncture with Interstate 55.

### Marion County

Sandy Hook vicinity, Ford House, south of Sandy Hook on Old Columbia-Covington Road.

### Marshall County

Holly Springs, Confederate Armory Site.

#### Monroe County

Amory vicinity, Cotton Gin Port Site, 3 miles west of Amory.

# Tunica County

Tunica vicinity, Hollywood Site, SE¼, SW¼, sec. 33, T. 3 S.,R. 11 W.

### Warren County

Bovina vicinity (also in Hinds County), Big Black River Battlefield.

Vicksburg, Baljour House, 1002 Crawford Street

Vicksburg, "Old Courthouse, Warren County, Court Square.

Vicksburg, Pemberton House (Willis-Cowan Home), 1020 Crawford Street.

Vicksburg, Planters Hall, 822 Main Street. Vicksburg and vicinity, Vicksburg National Military Park

### Washington County

Wayside, Belmont, intersection of Routes 1 and 438.

#### Yanoo County

Holly Bluff, \*Holly Bluff Site.

#### MISSOURI

### Adair County

Kirksville vicinity, Thousand Hills State Park Petroglyphs Archeological Site, 2.5 miles west of Kirksville.

#### Atchison County

Tarkto, Mule Barn Theatre (David Rankin Mule Barn), 10th and Park Streets. Watson vicinity, The Gibbs Site, 4 miles northeast of Watson.

### Barry County

Cassville vicinity, Natural Bridge Archeologi-

cal Site, 3 miles north of Cassville. Monett vicinity, Courdin, David W., House, 2.4 miles southeast of Monett on Blacktop

### Barton County

Lamar, Truman, Harry S., Birthplace Me-morial, north corner, 11th Street and Truman Avenue.

### Benton County

Pristoe vicinity, Rodgers Shelter Archeo-logical Site, 5 miles west of Fristoe.

### Boone County

Columbia, Gordon Tract Archeological Site (Hinkson Creek Site)

Columbia, \*Sanborn Field and Soil Erosion Plots, University of Missouri campus.

### Buchanan County

Joseph, Buchanan County Courthouse and Jail, Courthouse Square

Joseph, King's Hill Archeological Site, 5600 South First Street.

St. Joseph, Market Square Historic District. St. Joseph, \*Patee, John, House, 12th and Penn Streets.

St. Joseph, Pony Express Stables, 914 Penn Street.

### Butler County

Naylor vicinity, Koehler Fortified Archeological Site, 1 mile northeast of Naylor, Neelyville vicinity, Wilborn-Steinberg Site, 2 miles west of Neelyville.

#### Caldwell County

Kingston, Caldwell County Courthouse, Main Street.

Kingston vicinity, Far West, 5.5 miles west of Kingston via County Routes D and H.

### Callaway County

Fulton, \*Westminster College Gymnasium, Westminster College campus.
Pulton, Winston Churchill Memorial, Sev-

enth Street and Westminster Avenue. Mokane vicinity, Mealy Mounds Archeological

Site, 2 miles northeast of Mokane.
Portland vicinity, \*Research Cave.
Tebbetts vicinity, Cote Sans Dessein Archeological Site, 3 miles southwest of Teb-

### Cape Girardenu County

Burfordville, Burfordville Mill, Missouri 34. Burfordville vicinity, Burfordville Covered Bridge, eastern edge of Burfordville on County Route HH.

Oriole vicinity, Trail of Tears State Park Archeological Site, north of Oriole on the Mississippi River,

#### Carroll County

Miami Station vicinity, Wright II Arche-ological Site, 1 mile south of Miami Station,

#### Cass County

Harrisonville vicinity, Brown, Robert A., House, 0.7 mile north of Harrisonville on U.S. 71 Bypass, 0.5 mile west and northwest on gravel road.

#### Chariton County

Keytesville, Chariton County Courthouse, State Street

Keytesville, Hill Homestead, 100 West North Street.

#### Clark County

Canton vicinity, Boulware Mound Group Archeological Site, 10 miles north of Canton and adjacent to west side of U.S. 61,

#### Clay County

Excelsior vicinity, \*Watkins Mill, 6 miles northwest of Excelsior.

Kearney vicinity, James Brothers' House, 2.25 miles northeast of Kearney on S.R. 92. Liberty vicinity, Nebo Hill Archeological Site, 3 miles southeast of Liberty,

#### Cole County

Jefferson City, Cole County Historical Society Building, 109 Madison Street.

Jefferson City, Governor's Mansion, 100 Madison Street

Jefferson City, Lohman's Landing Building, west corner, intersection of Jefferson and Water Streets

Jefferson City, Missouri State Capitol Building and Grounds, High Street between Broadway and Jefferson Streets,

Osage City vicinity, Gay Archeological Site, 0.5 mile northeast of Osage City.

### Cooper County

Blackwater vicinity, The Imhoff Archeologi-cal Site, 4 miles southeast of Blackwater. Boonville, Harley Park Archeological Site, SE'4 NE'4 sec. 34, T. 49 N., R. 16 W. Boonville, Lyric Theater, northeast corner Main (Fifth) and Vine Streets.

Lamine vicinity, Mellor Village and Mounds Archeological Site, 2 miles north of Lamine. Wooldridge vicinity, Wooldridge Archeologi-cal Site, 0.5 miles northwest of Wooldridge.

#### Crawford County

Leasburg vicinity, Scotia Iron Furnace Stack, 6.3 miles southeast of Leasburg on County Route H.

# Dent County

Salem, Dent County Courthouse, Main and Fourth Streets.

### Franklin County

Moselle vicinity, Moselle Iron Furnace Stack, I mile southeast of Moselle.

St. Albans vicinity, Tavern Cave, 2 miles northeast of St. Albans off the Chicago Rock Island & Pacific Railroad.

### Gasconade County

Bem vicinity, Peenie Archeological Petro-glyph Site, 3 miles east of Bem.

Hermann, Hermann Historic District Hermann, Old Stone Hill Historic District, bounded by West 12th, Goethe, Jefferson Streets, and Iron Road.

### Green County

Ash Grove vicinity, Boone, Nathan, House, 1.75 miles north of Ash Grove on Missourl V

Springfield vicinity, Wilson's Creek National Battlefield, southwest of Springfield on Missouri 174.

### Howard County

Boonsboro vicinity, Boonslick State Purk, SW14NW14 sec. 6, T. 49 N., R. 17 W.

Fayette vicinity, Morrison, Alfred W., House, Lilac Hill, 1 mile southwest of Fayette on Missouri 5.

Glasgow, Glasgow Public Library, northwest corner, Market and Fourth Streets.

#### Iron County

Ironton, St. Paul's Episcopal Church, north-west corner, Knob and Reynolds Streets.

Pilot Knob vicinity, Fort Davidson, on County Route 21 south of intersection with County Route V.

#### Jackson County

Independence, Jackson County Courthouse, bounded by Lexington and Maple Avenues

and Liberty and Main Streets, Independence, Jackson County Jail and Marshal's House, 217 North Main Street. Independence, Temple Site, corner of Lexing-

ton Avenue and River Boulevard. Independence, \*Truman, Harry S., Historic District, North Delaware Street area.

Independence, Vaile, Harvey M., Mansion, 1500 North Liberty and 1518 North Osage

Kansas City, Coates House Hotel, 1005

Broadway. Kansas City, Curtiss, Louis, Studio Building. 1116-1118-1120 McGee Street.

Kansas City, Emery, Bird and Thayer Building, 1816-18 Grand Avenue.

Kansas City, Harris, Colonel John, House, 4000 Baltimore Avenue. Kansas City, Katz Building (Boley Building).

1130 Walnut Street

Kansas City, Kelly's Westport Inn, Westport Road and Pennsylvania Avenue

Kansas City, Majors, Alexander, House, 8145 State Line Road.

Kansas City, Scarritt Building and Arcade, corner of Ninth and Grand Streets, and 819 Walnut Street

Kansas City, 20 West Ninth Street Building (New York Life Building), 20 West Ninth Street

Kansas City, Union Station, Pershing Road and Main Street. Kansas City, Wornall House, 146 West 61st

Street. Sibley, \*Fort Osage, north edge of Sibley on the Missouri River.

Sibley, Fort Osage Archaeological District, Fort Osage Park.

# Jefferson County

Hillsboro vincinity, Sandy Creek Covered Bridge, 5 miles north of Hillsboro on U.S. 21, east on Goldman Road, and southwest on Lemay Ferry Road.

#### Johnson County

Warrensburg, Johnson County Courthouse (Old Johnson County Courthouse), Old Public Square.

# Lafayette County

Anderson House and Lexington Lexington. Battlefield, bounded on the west by 10th Street, on the northwest by the Missouri Pacific Railroad, on the south by Utah and Wood Streets, and on the east by the continuation of 15th Street.

Lexington, Lafayette County Courthouse, Public Square.

#### Lawrence County

Mount Vernon vicinity, Old Spanish Fort Archeological Site, 3 miles south of Mount Vernon.

### Lincoln County

Moscow Mills, Old Rock House, Second and Mill Streets.

### Linn County

Laclede, Pershing, General John J., Boyhood Home, State and Worlow Streets.

Laclede vicinity, Locust Creek Covered Bridge, 3 miles west of Laclede on U.S. 36, then north 1 mile and east 0.63 mile on a gravel road.

#### Marion County

Hannibal, \*Twain, Mark, Boyhood Home, 206-208 Hill Street.

Palmyra, Gardner House, 421 South Main Street.

#### Mississippi County

Charleston, Missouri Pacific Depot, East of the intersecting branches of the Missouri Pacific Railroad.

Crosno vicinity, Crosno Fortified Village Archeological Site, 1 mile south of Crosno. East Prairie vicinity, Hoecake Village Archeological Site, 7 miles southeast of East Prairie at the intersection of County Routes AA and FF.

Wolf Island vicinity, Beckwith's Fort Arche-ological Site, SE1/4 sec. 29, T. 24 N., R. 17 E. Wyatt vicinity, O'Bryan Ridge Archeological District, 2 miles south of Wyatt.

#### Moniteau County

Moniteau County Courthouse Square, Public Square.

Jamestown vicinity, Geiger Archeological Site, 3 miles east of Jamestown.

#### Monroe County

vicinity, Crigler Mound Group Archeological Site, 1 mile north of Florida. Florida vicinity, Twain, Mark, Birthplace Cobin, Mark Twain State Park, 0.25 mile south of Florida on Missouri 107. Paris vicinity, Union Covered Bridge, about

6 miles southwest of Paris on the Elk Fork of the Salt River.

#### Montgomery County

Big Spring vicinity, Pinnacle Lake Rockshelter, 3 miles northeast of Big Spring. Mineola vicinity, \*Graham Cave, 0.5 mile north of Mineola.

### New Madrid County

Catron vicinity, Hurricane Ridge Site, 3 miles. northeast of Catron.

Libourn, Lilbourn Fortified Village Archeological Site, within city limits of Lilbourn.
Skeston vicinity, Sikeston Fortified Village
Archeological Site, 2 miles southeast of Sikeston.

### Newton County

Diamond vicinity, George Washington Carver National Monument, 3 miles south of Diamond.

### Oregon County.

Riverton vicinity, Pigman Mound Archeological Site, 3 miles southeast of Riverton.

# Osage County

Wesiphalia, St. Joseph Church, 4 blocks east of U.S. 63 on Main Street.

# Pemiscot County

Caruthersville vicinity, Murphy Mound Archeological Site, both sides of County Route D, 1.5 miles south of intersection of County Routes D and U.

Denton vicinity, Denton Mound and Village Archeological Site, 1 mile northeast of

Wardell vicinity, Wallace, J. M., Archeological Site (Wardell Mounds), 1 mile southwest of

# Perry County

Wittenburg vicinity, Tower Rock, 1 mile south of Wittenburg, east 1 mile from County Route A.

# Phelps County

Newburg vicinity, Gourd Creek Cave Arche-ological Site, 8 miles southeast of New-

Newburg vicinity, Ozark Iron Furnace Stack, SW14NW14 sec. 21, T. 37 N., R. 9 W. and SE14NE14 sec. 20, T. 37 N., R. 9 W. St. James vicinity, Maramec Ironworks Dis-

trict, 7 miles south of St. James on Missouri 8.

### Pike County

Eolia vicinity, St. John's Episcopal Church, 0.25 mile north of Eolia on County Route D, 0.25 mile east on County Route H.

#### Platte County

Kansas City vicinity, Deister Archeological Site, within Kansas City limits, Line Creek Park

Riverside vicinity, Renner Village Archeo-logical Site, 0.25 mile southwest of Riverside.

Weston, Weston Historic District.

#### Pulaski County

Buckhorn vicinity, Decker Cave Archeological Site, 4 miles southwest of Buckhorn.

#### Ralls County

New London, Ralls County Courthouse and Jail/Sheriff's House, Courthouse Square.

### Randolph County

Cairo vicinity, Mitchell Petroglyph Archeo-logical Site, 6 miles east of Cairo.

### St. Charles County

Charles, First Missouri State Capitol Buildings, 208-16 South Main Street. St. Charles, Newbill-McElhiney House, 625 South Main Street.

St. Charles, St. Charles Historic District, bounded on the north by the south line of Madison Street; on the east by the Missouri River; on the south (east of Main Street) by the north line of Chauncey Street and (west of Main Street) by a line running along the west line of Main Street 100 feet south from the south line of the Boonslick Road and thence westward 50 feet to a point 50.5 feet south of the Boonslick Road; and on the west by an alley running north and south from Boonslick Road to Madison Street.

St. Charles, Stone Row, 314-330 South Main Street.

#### Ste. Genevieve County

Ste. Genevieve, \*Bolduc, Louis, House, 123 South Main Street.

Ste. Genevieve, Guibourd, Jacques Dubreuil. House, northwest corner, Fourth and Merchant Streets.

Ste. Genevieve, \*Ste. Genevieve Historic District.

e. Genevieve vicinity, Common Field Archeological Site, 3 miles south of St. Genevieve.

St. Mary vicinity, The Kreilich Archeological Site, 3 miles northwest of St. Mary.

### St. Louis (independent city)

\*Anheuser-Busch Brewery, 721 Pestalozzi Street.

Bissell Street Water Tower, intersection of Bissell Street and Blair Avenue.

Compton Hill Water Tower, in Reservoir Park, at Grand and Russell Boulevards and Lafayette Avenue.

\*Eads Bridge, spanning the Mississippi River at Washington Street (also in St. Clair County, Ill.).

\*Goldenrod Showboat, 400 North Wharf Street.

Grand Avenue Water Tower, intersection of East Grand Avenue and 20th Street.

Jefferson National Expansion Memorial Na-tional Historic Site, on the Mississippi River between Washington and Poplar

Lafayette Square Historic District.

\*Old Post Office (U.S. Custom House and Post Office), Eighth and Olive Streets.

St. John Nepomuk Parish Historic District. \*St. Louis Union Station, 18th and Market

Shaw's Garden (Missouri Botanical Garden). bounded by Tower Grove Avenue and Magnolia, Alfred, and Shaw Streets.
Soulard Neighborhood Historic District

Tower Grove Park, bounded by Magnolia and Arsenal Streets on the north and south and Grand and Kingshighway Boulevards on the east and west.

\*Wainwright Building, 709 Chestnut Street. Wainwright Tomb, Bellefontaine Cemetery, 4947 West Florissant Avenue.

### St. Louis County

Afton, Benoist, Louis Auguste, House, 7802 Genesta Street. Clayton, Hanley, Martin Franklin, House, 7600 Westmoreland Avenue.

Crescent vicinity, Crescent Quarry Archeo-

logical Site, 1 mile east of Crescent. Florissant, St. Stanislaus Seminary, 700 Howdershell Road.

St. Louis vicinity, Jefferson Barracks Historic District, 10 miles south of St. Louis on the Mississippi River.

Webster Groves, Hawken House, 9442 Big Bend Boulevard.

#### - Saline County

Arrow Rock, \*Arrow Rock, Arrow Rock State Park.

Arrow Rock, Arrow Rock Tavern, Main Street. Arrow Rock, \*Bingham, George Caleb, House, Arrow Rock State Park.

Arrow Rock vicinity, Sappington, William B., House, 3 miles southwest of Arrow Rock on County Route TT.

Malta Bend vicinity, Gumbo Point Archeological Site, 3 miles northwest of Malta Bend.

Marshall vicinity, \*Utz Site, 12 miles north of Marshall, adjoining Van Meter State Park.

Malta Bend vicinity, Platiner Archeological Site, 1 mile north of Malta Bend.

Miami vicinity, The Fisher-Gabert Archeo-logical Site, 2 miles east of Miami. Miami vicinity, Guthrey Archeological Site, 1.75 miles east-northeast of Miami.

Miami vicinity, The Old Fort, Van Meter State Park.

### Scott County

Diehlstadt vicinity, Brown, E. L., Village and Mound Archeological Site, 2 miles northeast of Diehlstadt.

Diehlstadt vicinity, Sandy Woods Settlement Archeological Site, 1.75 miles northwest of Diehlstadt.

# Shelby County

Bethel, Bethel Historic District, bounded on the north by a line parallel to and 322 feet north of Fourth Street; bounded on the east and west by lines parallel to and approximately equidistant (513 feet) from Main Street running south 1,930 feet to the southern boundary; bounded on the south by a line parallel to and 312 feet south of First Street.

Bethel vicinity, Elim (Dr. William Keil

House), 1.5 miles east of Bethel. Shelbina, Benjamin House, 322 South Shelby Street.

### Stoddard County

Bernie vicinity, Rich Woods Archeological Site, 2 miles north of Bernie.

Buckyrus vicinity, White Rock Bluffs Archeological Pictograph Site, 2 miles south of Buckyrus.

### Vernon County

Arthur vicinity, Coal Pit Archeological Site, 1 mile northwest of Arthur.

Fair Haven vicinity, Brown Archeological Site, 2 miles west of Pair Haven.

Nevada vicinity, \*Carrington Osage Village Site, north of Jevada, on west edge of Green Valley Prairie.

#### Warren County

Marthasville vicinity, Borgmann Mill, 5 miles east of Marthasville on County Route D. Marthasville vicinity, Callaway, Flanders, House, 1 mile south of Marthasville on Missouri 94.

Warrenton, Warren County Courthouse and Circuit Court Building, Main Street.

### Washington County

Caledonia vicinity, Land Archeological Site, 3 miles northeast of Caledonia. Caledonia vicinity, Lost Creek Pictograph

Archeological Site, 2 miles northeast of Caledonia.

Fertile vicinity, Cresswell Petroglyph Arche-ological Site, 2 miles east of Fertile.

Fertile vicinity, Washington State Park Petroglyph Archeological Site, 1 mile northeast of Fertile.

### Wright County

Mansfield vicinity, Wilder, Laura Ingalls, House, 1 mile east of Mansfield on U.S. Business 60.

#### MONTANA

#### Beaverhead County

Armstead vicinity, \*Lemhi Pass (see Lemhi

County, Idaho) .
Dillon vicinity, \*Bannack Historic District. 22 miles from Dillon on secondary road off Montana 278.

Wisdom vicinity, Big Hole National Battle-field, 12 miles west of Wisdom.

### Big Horn County

Hardin vicinity, Custer Battlefield National Monument, 15 miles south of Hardin. Kirby vicinity, Battle of the Rosebud Site, 6 miles south of Kirby.

Pryor vicinity, Chief Plenty Coups Memorial, 1 mile west of Pryor on Montana 416.

#### Blaine County

Chinook vicinity, Chief Joseph Battleground of the Bear's Paw (Bearpaw Mountain Fight), about 15 miles south of Chinook.

# Cascade County

Great Palls, \*Russell, Charles M., House and Studio, 1217-19 Fourth Avenue North.

Great Falls vicinity, \*Great Falls Portage, southeast of Great Falls at junction of Montana 87, 89, and 91.

### Chauteau County

Fort Benton, \*Fort Benton.

Fort Benton, Fort Benton Historic District.

### Dawson County

Giendive vicinity, \*Hagen Site, 5 miles southeast of Glendive on secondary road.

#### Gallatin County

Logan vicinity, Madison Buffalo Jump State

Monument, sec. 34, T. 1 N., R. 2 E.
Three Forks vicinity, \*Three Forks of the
Missouri, northeast of Three Forks on the Missouri River, Missouri Headwaters State Monument,

### Glacier County

Browning vicinity, \*Camp Disappointment, 12 miles northeast of Browning on the Blackfeet Reservation.

# Lewis and Clark County

Helena, Former Executive Mansion, Sixth Avenue and Ewing Street.

Helena, Helena Historic District.

Helena, Kluge House, 540 West Main Street.

#### Madison County

Dillon vicinity, Beaverhead Rock, NW1/4 and N1/2SW1/4 sec. 22, T. 5 S., R. 7 W.
Virginia City, \*Virginia City Historia District, Wallace Street.

White Sulphur Springs vicinity, Fort Logan, 17 miles northwest of White Sulphur Springs.

#### Missoula County

Lolo vicinity, \*Traveler's Rest, 1 mile south of Lolo near U.S. 93.

Lolo vicinity, \*Lolo Trail (see Clearwater County, Idaho).

#### Pondera County

Browning vicinity, Two Medicine Fight Site, about 25 miles southeast of Browning.

#### Powell County

Deer Lodge, \*Grant-Kohrs Ranch National Historic Site, edge of Deer Lodge.

#### Ravalli County

Hamilton vicinity, Canyon Creek Labora-tory of the U.S. Public Health Service, 0.75 mile west of the Hamilton city limits. Stevensville, St. Mary's Mission Church and

Pharmacy, North Avenue.
Stevensville vicinity, Fort Owen, about 0.5 mile northwest of Stevensville.

#### Roosevelt County

Fort Union Trading Post National Historic Site (see Williams County, N. Dak.). Poplar, Fort Peck Agency, parts of T. 27 N., R. 50 E. and T. 27 N., R. 51 E.

#### Silver Bow County

Butte, \*Butte Historic District. Butte, Clark, W. A., Mansion, 219 West Granite.

#### Wibaux County

Wibaux, Wibaux, Pierre, House, Orgain Ave-

### Yellowstone County

Billings Chamber of Commerce Building, 303 North 27th Street.

Billings, Parmly Billings Memorial Library, 2822 Montana Avenue.

Billings vicinity, \*Pictograph Cave, 7 miles southeast of Billings via U.S. 87 and secondary road, Indian Caves Park.

Pompey's Pillar vicinity, \*Pompey's Pillar, west of Pompey's Pillar on U.S. 10.

#### NEBRASKA

### Antelope County

Neligh, Neligh Mill, 111 West Second Street.

### Burt County

Oakland vicinity, Logan Creek Site, SE¼, sec. 11, SW¼, sec. 12, T. 12 N., R. 8 E.

### Butler County

Able vicinity, Barcal or Skull Creek Site, 3 miles north of Abie,

Linwood vicinity, Linwood Site, 1 mile southwest of Linwood on Nebraska 115.

#### Cass County

Murray vicinity, \*Gilmore, (Walker), Site (Stearns Creek Site), 5 miles southeast of Murray.

Nehawka vicinity, Nehawka Flint Quarries, 2 miles north of Nehawka. Weeping Water, Weeping Water Historic

Weeping Water vicinity, Theodore Davis Site

### (25CC17), 1.5 mlles east on Nebraska 250. Chase County

Wauneta vicinity, Lovett Site, 12 miles north of Wauneta on U.S. 6.

#### Cuming County

Bancroft, Neihardt, John G., Study, northwest corner, Washington and Grove Streets.

#### Dakota County

Dakota City, Emmanuel Lutheran Church, 1500 Hickory Street.

#### Dawes County

Chadron vicinity, Bordeaux, James, Trading Post, 3 miles east of Chadron on U.S. 20. Crawford vicinity, \*Fort Robinson and Red Cloud Agency, 2 miles west of Crawford (also in Sioux County).

#### Dawson County

Gothenburg vicinity, Midway Stage Station, 3 miles south of Gothenburg.

### Deuel County

Big Springs, Phelps Hotel, northeast corner Second and Pine Streets.

#### Douglas County

Omaha, Bank of Florence, 8502 North 30th Street

Omaha, Crook, General George, House, Quarters No. 1, Fort Omaha. Omaha, Joslyn, George A., Mansion, 3902 Dav-

enport Street.

Omaha, Omaha National Bank Building (New York Life Insurance Building), 17th and Farnam Streets.

Omaha, Union Passenger Terminal, 10th and Marcy Streets.

Omaha vicinity, Cabanne Archeological Site, approximately 2 miles north of Omaha.

### Gage County

Beatrice vicinity, Homestead National Mon-ument, 4 miles northwest of Beatrice on Nebraska 4.

#### Garden County

Lewellen vicinity, \*Ash Hollow Care, 2 miles southeast of Lewellen.

#### Hall County

Grand Island, Stolley State Park Historic District, Stolley State Park.

### Howard County

Cotesfield vicinity, \*Coujal Site, 6 miles northwest of Cotesfield on Davis Creek. Palmer vicinity, \*Palmer Site, 4 miles north and 1 mile west of Palmer on Loup River.

### Jefferson County

Fairbury, Jefferson County Courthouse, Block bounded by Fourth and Fifth Streets and D and E Streets. Steele City, Steele City Historic District.

### Kearney County

Newark vicinity, Fort Kearney, 2 miles west of Newark on Nebraska 10.

### Keith County

Brule vicinity, Diamond Spring Stage Station, I mile west of Brule exit on Interstate 80.

#### Knox County

Santee, Episcopal Church (Church of Our Most Merciful Savior), on the Missouri River in the Santee Indian Reservation. Santee vicinity, Congregational Church and Manse, on the Missouri River in the Santee Indian Reservation.

### Lancaster County

Lincoln, \*Bryan, William Jennings, House, Fairview, 4900 Sumner Street. Lincoln, City Hall, 920 O Street.

Lincoln, Ferguson, William H., House, 700 South 16th Street.

Lincoln, Kennard, Thomas P., House (Ne-braska Statehood Memorial), 1627 H Street.

Lincoln, Leseis-Syford House, 700 North 16th Street

Lincoln, Nebraska State Capitol, 1445 K Street

Lincoln, Rock Island Depot, 1944 O Street.

### Morrill County

Bayard vicinity, Chimney Rock National Historic Site, 3 miles southwest of Bayard off Nebraska 86.

#### Nance County

Genoa vicinity, Genoa Site, 1 mile south of Genoa on Nebraska 39.

#### Nemaha County

Brownville, Brownville Historic District, bounded on the south by Allen and Rich-ard Streets, on the north by Nemaha and Nebraska Streets, on the west by Seventh Street, on the east by the Missouri River, and on the northwest and southwest by Second Street.

### Otoe County

Nebraska City, U.S. Post Office, 202 South Eighth Street.

Nebraska City vicinity, Morton, J. Sterling, House (Arbor Lodge), Arbor Lodge State

#### Red Willow County

McCook, \*Norris, Senator George William, House, 706 Norris Avenue.

#### Richardson County

Humboldt, Holman, John, House, 947 Nemaha Street.

Rulo vicinity, \*Leary Site, 4 miles southeast of Rulo.

### Sarpy County

Burlington Depot (Omaha Southern Railroad Station), Haworth Park. Bellevue, Fontanelle Bank, 2212 Main Street, Hamilton, William, House, 2003 Bluff Street.

Bellevue, Old Log Cabin, 1805 Hancock Street. Bellevue, Presbyterian Church, 2002 Franklin

La Platte vicinity, Moses Merrill Mission and Oto Indian Village, 4 miles west of La Pintte.

#### Saunders County

Inglewood vicinity, McClean site (McClaine Site), 2 miles south of Inglewood on U.S. 77.

Leshara vicinity, Leshara Site, 0.5 mile northwest of Leshara

Yutan vicinity, Yutan Site, southeast of Yutan, off U.S. 92.

# Scotts Bluff County

Gering vicinity, \*Robidoux Pass, 9 miles west of Gering.

Gering vicinity, Scotts Bluff National Monu-ment, 3 miles west of Gering on Nebraska

Gering vicinity, \*Signal Butte, 13 miles west of Gering.

# Sioux County

\*Fort Robinson and Red Cloud Agency (see Dawes County).

# Valley County

# Washington County

Blair vicinity, Bertrand (steamboat), De Nashua, Hunt Memorial Library, 6 Main Soto National Wildlife Refuge.
Fort Calboun vicinity, \*Fort Atkinson, 1

mile east of Fort Calhoun.

# Webster County

Guide Rock vicinity, \*Pike Paumee Village Site (Hill Site), 4 miles southwest of Guide \*Red Cloud, Cather House, southwest corner,

Third and Cedar Streets.

Red Cloud vicinity, Starke Round Barn, 4.5
miles east of Red Cloud on U.S. 136.

#### NEVADA

#### Churchill County

Austin vicinity, Cold Springs Station, 51 miles west of Austin on U.S. 50.
Fallon vicinity, Grimes Point, 12 miles southeast of Fallon on U.S. 50.

#### Clark County

Las Vegas, Las Vegas Mormon Fort, 900 Las Vegas Boulevard North.

#### Lander County

Austin, Austin Historic District.

#### Lincoln County

Pioche vicinity, Bristol Wells, off U.S. 93, 23 miles north of Pioche.

Weeks vicinity, \*Fort Churchill, U.S. 95A, 8 miles south of U.S. 50.

### Nye County

Berlin, Berlin Historic District, sec. 29, T. 12 N., R. 30 E.

Tonopah vicinity, Belmont, 46 miles northeast of Tonopah via U.S. 6, Nevada 8-A and

#### Pershing County

Lovelock vicinity, \*Leonard Rocksheiter, 12 miles south of Lovelock off Nevada 159.

#### Storey County

Virginia City, \*Virginia City Historic District.

### Washoe County

Reno, The Lake Mansion, 46 South Virginia

Street. eno, \*Newlands, Senator Francis

#### White Pine County

Ely vicinity, Fort Schellbourne, 43 miles north of Ely via U.S. 93 and east 3 miles on Nevada 2.

Ely vicinity, Ward Charcoal Ovens, off U.S. 6-50-93, then 14 miles south via Cave Valley Road.

Hobson vicinity, \*Fort Ruby, near Hobson on a secondary road, west side of Ruby Lake.

#### NEW HAMPSHIRE

#### Belknap County

Leconia, Belknap-Sulloway Mill, Mill Street. Laconia, Busiel-Secburg Mill, Mill Street.

### Carroll County

Silver Lake vicinity, \*Joy Farm (E. E. Cummings House), north of Silver Lake.

### Cheshire County

Harrisville, Harrisville Historic District.

### Grafton County

Canaan, Canaan Town Hall, Canaan Street.

#### Hillsboro County

North Loup vicinity, \*Schultz Site, 3 miles Hillsboro vicinity, \*Pierce, Franklin, Homenorthwest of North Loup.

Hillsboro vicinity, \*Pierce, Franklin, Homenorthwest of North Loup. stead, 3 miles west of Hillsboro on New Hampshire 31.

Street.

Peterborough, \*MacDowell Colony, west of U.S. 202.

#### Merrimack County

Concord, Pierce, Franklin, House, 18 Montgomery Street.

#### Rockingham County

Derry Village, \*Thornton, Matthew, House, 2

Thornton Street.

Derry vicinity, \*Frost, Robert, Homestead,
2 miles southeast of Derry on New Hampshire 28.

Exeter, Dudley House (Perry-Dudley House), 14 Front Street,

Exeter, The First Church (Congregational Church), 21 Front Street. Kingston, \*Bartlett, Josiah, House, on New Hampshire Route 111.

Portsmouth, Hart, Jeremiah, House, 112 Deer

Street Portsmouth, Hart, John, House, 63 Deer

Street. Portsmouth, Hart-Rice House, 77 Deer Street. Portsmouth, \*Jack Northwest Street. \*Jackson, Richard, House,

Portsmouth. \*Macpheadris-Warner House,

Chapel and Daniel Streets.

Portsmouth, \*Mofatt-Ladd House, 154 Market Street

Portsmouth, Neal, James, House, 74 Deer Street

Portsmouth, Nutter-Rymes House, 48 School Street

Portsmouth, Pinkham, Daniel, House, Deer Street.

Portsmouth, Portsmouth Parade Historic District.

Portsmouth, Sherburne, Henry, House, 73 Deer Street.

Portsmouth, Smith, Simeon P., House, 94 Russell Street.

Portsmouth, \*Wentworth-Gardner House, 140 Mechanic Street.

Portsmouth, Wentworth, Joshua, House, 119 Hanover Street.

Portsmouth, Whidden-Ward House, 117 Deer Street.

Portsmouth vicinity, \*Wentworth-Coolidge Mansion, 2 miles south of Portsmouth, off U.S. 1A.

### Sullivan County

Cornish, St. Gaudens, Louis, House and Studio, Dingleton Hill and Whitten Roads, Plainfield vicinity, Saint-Gaudens National Historic Site, south of Plainfield off New Hampshire 12A.

### NEW JERSEY

### Atlantic County

Atlantic City, Absecon Lighthouse, Vermont

and Pacific Avenues.

Margate City, Lucy, the Margate Elephant,
Decatur and Atlantic Avenues.

Somers Point, Somers Mansion, Shore Road and Somers Point Circle.

# Bergen County

Hohokus, \*The Hermitage, 335 North Franklin Turnpike.

\*Palisades Interstate Park, west bank of Hudson River (also in Orange and Rockland counties, N.Y.).

Paramus, Terhune-Gard House, 218 Paramus Road. Terhune-Gardner-Lindenmeyer

River Edge, Steuben House (Ackerman-Zabriskie-Steuben House), New Bridge Road.

Washington Township (Westwood), Seven-Chimneys (Zabriskie-Vanemburgh House), 25 Chimney Ridge Court.

#### Burlington County

Batsto, Batsto Village, Route 542, 10 miles east of Hammonton.

Bordentown, \*Hopkinson, Francis, House, 101 Farnsworth Avenue.

Burlington, St. Mary's Episcopal Church north side Broad Street between Talbot and Wood Streets.

Medford vicinity, Kirby's Mill (Haines Mill), northeast of Medford at Church Road and Fostertown Road.

#### Camden County

Camden, Newton Friends' Meetinghouse, 722 Cooper Street.

Camden, Pomona Hall (Cooper House), Park Boulevard and Euclid Avenue.

Camden, Taylor, Dr. Henry Genet, House and

Office, 305 Cooper Street. amden, \*Whitman, Walt, House, 330 Camden. Mickle Street.

Haddon Fortnightly Club Haddonfield, House (Haddon Field Methodist Church),

301 East Kings Highway. Haddonfield, Indian King Tavern, 233 Kings Highway East.

### Cape May County

Cape May, Cape May Historic District, bounded on the south by the Atlantic Ocean from Second Avenue on the west to the Coast Guard base on the east; bounded on the north by Cape May harbor to Schellenger's Creek to Cape Island Creek and thus westerly to Sixth Avenue; thence south on Pacific Avenue to Sunset Boulevard, south to Cape Island Creek, east to Broadway, south to Mount Vernon Avenue and west to Second Avenue.

#### Cumberland County

Bridgeton, Potter's Tavern, 49-51 Broad

Greenwich, Greenwich Historic District, Main Street from the Cohansey River north to Othell.

#### Essex County

Montclair Railroad Station, Montclair. Lackawanna Plaza.

Newark, Catedral Evangelica Reformada, 27 Lincoln Park and Halsey Street.

Peddie Memorial Newark, First Baptist Church, Broad and Fulton Streets.

Newark, First United Methodist Church, 227 Market Street

Newark, Grace Church, Episcopal, Broad and Walnut Streets.

Newark, House of Prayer Episcopal Church and Rectory, Broad Street, north of State Street.

Newark, Krueger Mansion, 601 High Street. Newark, New Point Baptist Church, 17 East Kinney Street.

Newark, North Reformed Church, 510 Broad Street.

Newark, Old First Presbyterian Church, The, 820 Broad Street.

Newark, Pan American C.M.A. Church, 76 Prospect Street.

Newark, Queen of Angels Church, Belmont Avenue at Morton Street.

Newark, St. Barnabas' Episcopus West Market Street, Sussex Avenue, and St. Barnabas' Episcopal Church Roseville Avenue.

Newark, St. Columbia's Church, Pennsylvania Avenue and Brunswick Street

Newark, St. James' Church, Lafayette and Jefferson Streets.

Newark, St. James' A.M.E. Church, High and Court Streets.

Newark, St. John's Church, 22-26 Mulberry Street.

Newark, St. Mary's Abbey Church, High and William Streets.

Newark, St. Patrick's Pro Cathedral, Wash-ington Street and Central Avenue.

Newark, St. Stephan's Church, Ferry Street

and Wilson Avenue. Newark, South Park Calvary United Presbyterian Church, 1035 Broad Street

Sydenham House, Old Road to Bloomfield.

Newark, Trinity Cathedral, Episcopal, Broad and Rector Streets.

West Orange, Edison National Historic Site, Main Street between Alden and Lakeside

#### Gloucester County

Colonial Manor, Ladd's Castle, 1337 Lafayette

Whitney Avenue. National Park vicinity, Red Bank Battlefield Park, west end of Hessian Avenue at Delaware River.

Chew, Jesse, House, 611 Mantua Boulevard.

Woodbury, Hunter-Lawrence House, 58 North Broad Street.

#### Hudson County

Jersey City, Hudson County Courthouse, Newark Avenue.

Statue of Liberty National Monument (see New York County, N.Y.).

#### Hunterdon County

Lambertville, Marshall, James W., House, 60 Bridge Street.

#### Mercer County

Lawrenceville, Lawrence Township Historic District, Lawrenceville and vicinity north including both sides of U.S. 208.

Pennington, Hart, John D., House, Curlis Avenue.

Princeton, \*Cleveland, Grover, Home (Westland), 15 Hodge Road. Princeton, \*Henry, Joseph, House, Prince-

ton University campus

Princeton, \*Maybury Hill (Joseph Hewes Birthplace and Boyhood Home), Snowden Lane.

Princeton, \*Morven, Stockton Street,
Princeton, \*Nassau Hall, Princeton University, Princeton University campus. (Maclean

\*President's House Princeton, House), Nassau Street. Princeton, \*Princeton Battlefield, Princeton

Battlefield State Park. Princeton, Princeton Battlefield Addendum Trenton, Douglass House, corner of Front

and Montgomery streets. Street Friends Center Trenton, Mercer (Chesterfield Friends Meetinghouse), 151 Mercer Street.

Trenton, Old Barracks, South Willow Street, Trenton, Old Eagle Tovern, 431-433 South Broad Street

Trenton, The Old Ryan Farm, 2306 Pennington Road.

Trenton, \*Trent, William, House, 539 South Warren Street.

Washington Crossing vicinity, \*Washington Crossing State Park (see Bucks County,

### Middlesex County

Old Cranbury School, 23 North Cranbury, Main Street.

Perth Amboy, Proprietary House (The West-minster), 139-151 Kearny Avenue,

lvy Hall (Cornelius Piscataway, House), 1225 River Road.

#### Monmouth County

Colts Neck vicinity, North American Phalanz, northeast of Colts Neck on County Route 537.

Englishtown, Village Inn, Water and Main Streets.

Freehold vicinity, \*Monmouth Battlefield, northwest of Freehold on New Jersey 522. Highlands, Twin Lights (Navesink Light-

house), south of New Jersey 36 on a prom-ontory between the Navesink River and Sandy Hook Bay.

Manalapan vicinity, Anderson House, east of Manalapan on New Jersey 33.

Matawan, Burrowes, Major John, Mansion, 94 Main Street.

Middletown, Christ Church, Middletown, 92 King's Highway

Sandy Hook, Sandy Hook Light.

## Morris County

Boonton, Boonton Public Library, 619 Main

Chassboro, Whitney Mansion (Holly Bush), Morristown, \*Nast, Thomas, Home (Villa Whitney Avenue, and Miller Fontana), MacCulloch Avenue and Miller

Morristown, Speedwell Village, 333 Speedwell Avenue.

Towaco, Doremus House, 490 Main Road.

#### Ocean County

Barnegat Light, Barnegat Lighthouse, northern end of Long Beach Island.

Lakehurst vicinity, \*Hangar No. 1, Lakehurst Naval Air Station, north of Lakehurst on County Route 547.

#### Passaic County

Hewitt vicinity, \*Ringwood Manor, 3 miles east of Hewitt, Ringwood Manor State Park.

Mountain View, Van Duyne House, 636 Fairfield Road.

Paterson, Great Falls of Paterson and Society for Useful Manufactures Historic District, bounded on the north by West Broadway and Ryle Avenue; on the south by Grand Street; on the east by Morris, Barbour, Spruce, Market, Mill, Van Houten, Curis, and River Streets; and on the west by the West bank of the Passalc River, crossing Wayne and McBride Avenues, then at south to Grand Street.

Wayne, Dey Mansion, 199 Totowa Road. Wayne vicinity, Van Riper-Hopper House (Wayne Museum), 533 Berdan Avenue, north of Wayne.

### Salem County

Hancocks Bridge, Hancock House.

#### Somerset County

Kingston vicinity, Rockingham, north of Kingston on Old Rocky Hill Road.

Morristown National Historical Park (see Morris County)

Raritan, Frelinghuysen, General John, House, Somerset Street and Wyckoff Avenue. Somerville, Old Dutch Parsonage, 38 Washington Place

Somerville, Wallace House, 38 Washington Place.

### Sussex County

Newton, Merriam, Henry W., House, 131 Main Street.

# Union County

Elizabeth, Boxwood Hall (Boudinot Mansion), 1073 East Jersey Street.

Union, First Presbyterian Congregation of Connecticut Farms, Stuyvesant Avenue at Chestnut

Westfield, Miller-Cory House, 614 Mountain Avenue.

### NEW MEXICO

# Bernalillo County

Albuquerque, San Felipe de Neri Church, Old Town Plaza.

### Catron County

Silver City vicinity, Gila Cliff Dwellings National Monument, 47 miles north of Silver City of New Mexico 26 and 527.

### Colfax County

Abbott vicinity, Dorzey Mansion, c. 12 miles northeast of Abbott via U.S. 56 and an

unpaved country road.
Raton vicinity, \*Raton Pass, U.S. 85 and 87
(also in Las Animas County, Colo.).
Springer, Mills House, 509 First Street.

### Dona Ana County

Los Cruces vicinity, Fort Selden, 18 miles north of Las Cruces via Interstate 25 at Radium Springs Interchange.

Las Cruces vicinity, \*Mesilla Plaza, 2 miles south of Las Cruces on New Mexico 28.

# Eddy County

Morristown, Morristown National Historical Carlsbad vicinity, \*Carlsbad Reclamation Park,

#### Grant County

Cliff vicinity, Woodrow Ruin, c. 5 miles
northeast of Cliff off New Mexico 293.

Lincoln County

Chimayo vicinity, Plaza Del Cerro, southwest
of the intersection of Routes 76 and 4.

Santa Fe, \*Barrio de Analco Historic Dis-

#### Lincoln County

Lincoln, \*Lincoln Historic District, U.S. 380, White Oaks, White Oaks Historic District, bounded on the west by the line separating secs. 25 and 26 and 35 and 36 of T. 6 S., R. 11 E.; on the south by a line running 8,977,86 feet west which intersects the southernmost boundary of Cedarvale Cem-etery; thence north 8,844.28 feet; thence west 8,977.86 feet; thence south 8,844.28 feet to the beginning point.

#### Los Alamos County

Les Alamos, \*Los Alamos Scientific Laboratory, Central Avenue.

### McKinley County

Manuelito vicinity, \*Manuelito Complex, 6 miles south of Manuelito on secondary

Thoreau vicinity, Chaco Canyon National Monument, 64 miles north of Thoreau on New Mexico 58.

#### Mora County

Wagon Mound vicinity, \*Wagon Mound, east of Wagon Mound on U.S. 85.

Watrous, \*Watrous (La Junta), U.S. 85.

Watrous vicinity, Fort Union National Monument, 9 miles north of Watrous on New Mexico 477.

### Rio Arriba County

Blanco vicinity, Francés Canyon Ruin, SE\SE\, sec. 31, T. 30 N., R. 6 W. Cañones vicinity, Triping, 1.8 miles south of Caffones on Pueblo Mesa.

Española vicinity, \*Puyé Ruins, 14 miles west Española vicinity, \*Puyé Ruins, 14 miles west Clara Indian Reservation.

San Juan Pueblo vicinity, \*San Gabriel de Yungue-ouinge, 1 mile west of San Juan Pueblo on New Mexico 74 and secondary roads.

### Roosevelt County

Clovis vicinity, \*Anderson Basin (Blackwater Brow). 12 miles south and 6 miles east of Clovis via U.S. 70 and secondary roads.

### San Juan County

Aziec vicinity, Aztec Ruins National Monumeat, I mile north of Aztec on secondary

Parmington vicinity, Salmon Ruin, 9 miles east of Farmington off New Mexico 17.

# San Miguel County

Bell ranch vicinity, Bell Ranch Headquar-ters, north and east of the Conchas Reservoir.

Pecos vicinity, Pecos National Monument, south of Pecos on New Mexico 63.

San Jose vicinity, San Miguel del Vado Historic District, southeast of San Jose on N.M. 3, off U.S. 84-85.

Santa Fe vicinity, \*Glorieta Pass Battlefield, 20 miles southeast of Santa Fe on U.S. 84-85 and New Mexico 50 (also in Santa Fe County).

### Sandoval County

Jemes Springs vicinity, San Juan Mesa Ruin, SE'4SW'4 sec. 28, T. 18 N., R. 3 E., south-east of Jemes Springs.

Los Alamos vicinity, Bandelier National Monument, 12 miles south of Los Alamos on New Mexico 4,

Bernatillo vicinity, \*Sandia Cave, 11 miles eart of Bernatillo on New Mexico 44, Cibola National Forest.

Casa Salazar vicinity, \*Big Bead Mesa, west of Casa Salazar on secondary roads, Cibola National Forest.

#### Santa Fe County

trict, bounded on the south by properties fronting on E. DeVargas Street, on the west by properties fronting on College Street, on the east by property lines of St. Michael's Dormitory and the San Miguel Chapel, and on the north by the San Miguel Chapel, E. DeVargas Street, the State Parks Building property, and the Santa Fe River.

Santa Fe, Davey, Randall, House, Upper Canvon Road.

Santa Fe, National Park Service Southwest Regional Office, Old Santa Fe Trail.

Santa Fe, \*Palace of the Governors, The Plaza

Santa Fe, Reredos of Our Lady of Light, Cristo Rey Church, Canyon Road and Cristo Rey Street. Santa Fe, \*Santa Fe Plaza.

Santa Fe, Vigil, Donaciano, House, 518 Alto Street.

Santa Fe vicinity, \*Glorieta Pass Battlefield (see San Miguel County). Santa Fe vicinity, \*San Lazaro, 25 miles south of Santa Fe via New Mexico 10 and secondary road.

Santa Fe vicinity, \*Seton Village, 6 miles south of Santa Fe off U.S. 84-85 and secondary road.

Truchas vicinity, \*El Santuario de Chimayó, south of Truchas in Chimayo.

### Socorro County

Bingham vicinity, \*Trinity Site, 25 miles south of U.S. 380 on White Sands Missile Range.

ran Quivira vicinity, Gran Quivira Na-tional Monument, 1 mile east of Gran Gran Quivira on New Mexico 10 (also in Torrance County).

Magdalena vicinity, Gallinas Springs Ruin, SE¼SE¼ sec. 27, T. 1 S., R. 6 W. Socorro vicinity, Fort Craig, 37 miles south

of Socorro.

#### Taos County

Las Trampas, \*San Jose de Gracia Church. Las Trampas, \*Las Trampas Historic District. Ranchos de Taos, \*San Francisco de Assisi Mission Church, on the Plaza.

\*Blumenschein, Ernest L., House, Ledoux Street.

Taos, \*Carson, Kit, House, Kit Carson Avenue.

Taos vicinity, \*Taos Pueblo, 3 miles north of Taos.

### Torrance County

Gran Quivira National Monument (see Socorro County).

Abó vicinity. \*Abó, 3 miles west of Abó on U.S. 60 and secondary road in Abo State Monument.

Punta de Agua vicinity, \*Quarai, 1 mile south of Punta de Agua on secondary road in Quarai State Monument.

# Union County

Clayton vicinity, \*Rabbit Ears Complex), north and west of Clayton.
Folsom vicinity, \*Folsom Site, 8 miles west
of Folsom on banks of Dead Horse Gulch.

### Valencia County

Acoma, "San Estevan de Rey Mission Church, on New Mexico 23.

Casa Blanca vicinity, \*Acoma, 13 miles south of Casa Blanca on New Mexico 23.

El Morro vicinity, El Morro National Monument, 2 miles west of El Morro on New Mexico 53.

Zuni vicinity, \*Hawikuh, 12 miles southwest of Zuni, Zuni Indian Reservation.

#### NEW YORK

# Albany County

Albany, Albany Academy (Joseph Henry Memorial), Academy Park.

Albany, Albany City Hall, Eagle Street at Maiden Lane.

Albany, Albany Union Station, east side of Broadway between Columbia and Steuben Streets

Albany, Cherry Hill, South Pearl Street between First and McCarthy Avenues.

Albany, Delaware & Hudson Railroad Company Building, the Plaza on State Street. Albany, New York Executive Mansion, 138 Eagle Street.

Albany, New York State Capitol, Capitol Park. Albany, New York State Court of Appeals (State Hall), Eagle Street between Pine and Columbia Streets.

Albany, New York State Department of Education Building, Washington Avenue be-tween Hawk and Swan Streets.

Albany, Old Post Office, corner of Broadway and State Street.

Albany, Pastures Historic District.

Albany, Quackenbush House, 683 Broadway. Albany, St. Peter's Church, 107 State Street. Albany, \*Schuyler, Philip, Mansion, Clinton

and Schuyler Streets. Albany, Ten Broeck Mansion, 9 Ten Broeck Place.

Albany, Washington Park Historic District, Washington Park and properties that face it on Madison Avenue, Willett Street, State Street, and South Lake Avenue, plus Thurlow Terrace and Englewood Place.

Albany, Whipple Cast and Wrought-Iron Bowstring Truss Bridge, 1000 Delaware

Avenue.

Altamont, Delaware & Hudson Railroad Passenger Station (Altamont Village Hall). Main Street and the Delaware and Hudson Railroad.

Coeymans, Coeymans, Ariaanje, House, Stone House Road.

Coeymans, Coeymans School (Action Civil Polytechnic Institute), southwest corner of Westerlo Street and Civill Avenue.

Cohoes, Harmony Mill No. 3 (Mastodon Mill), 100 North Mohawk Street.

Cohoes, Lock 18 of Enlarged Eric Canal (Dou-ble Lock), west of 252 North Mohawk Street, east of Reservoir Street near Manor Avenue.

Cohoes, Music Hall, northwest corner of Remsen and Onelda Streets.

Cohoes, Van Schaick House, Van Schaick Avenue and the Delaware and Hudson Railroad track.

Watervliet, \*Watervliet Arsenal, South Broadway.

Watervliet, Watervliet Side Cut (Double Lock), 23d Street at the Hudson River.

### Allegany County

Alfred, Terra Cotta, Main Street (temporary site).

Belmont vicinity, Belvidere, on Gibson Hill Road, north of Belmont.

Angelica, Angelica Courthouse, Park Circle.

# Bronz County

The Bronx, \*New York Botanical Gardens, Southern and Bedford Park Boulevards. The Bronx, Rainey Memorial Gates, New

York Zoological Park, Bronx Park, The Bronx, \*Van Cortlandt, Frederick, House, Van Cortlandt Park at 242d Street.

# Broome County

Binghamton, Binghamton City Hall, Collier Street between Court and Academy Streets.

# Cayuga County

Auburn, Flatiron Building, 1-3 Genessee Street.

Auburn, \*Seward, William H., House, 33 South Street.

Poplar Ridge, "Wood, Jethro, House, New York 34B.

### Chautauqua County

Chautauqua, \*Miller, Lewis, Cottage, Chau-tauqua Institution, New York 17J. Mansion

mestown, Fenton, Governor, Mans (Walnut Grove), 68 South Main Street. Jamestown, Fenton, Westfield, Barcelona Lighthouse and Keep-

er's Cottage, East Lake Road.

### Chemung County

Elmira, Chemung County Courthouse Complex, 210-228 Lake Street.

#### Clinton County

\*Adirondack Forest Preserve, northeastern New York State (also in Essex, Franklin, Fulton, Hamilton, Herkimer, St. Lawrence, and Warren counties).

Plattsburgh, Kent-Delord House, 17 Cumberland Avenue.

Plattsburgh, Old Stone Barracks, Rhode Island Avenue, Plattsburgh Air Force Base. Piattsburgh vicinity, \*Plattsburgh Bay, Cum-berland Bay, east of Plattsburgh. Plattsburgh vicinity, \*Valcour Bay, 7 miles

south of Plattsburgh on the west shore of Lake Champlain.

#### Columbia County

Austerlitz vicinity, \*Steepletop (Edna St. Vincent Millay House), northeast of Austerlitz on East Hill Road.

Church Hill, \*Church, Frederic E., House, Olana, Church Hill, east end of Rip Van Winkle Bridge

Germantown, Clermont, Clermont State

Park.

udson, Front Street-Parade Hill-Lower Warren Street Historic District, Warren Street between Second Street and Parade Hudson. Hill, both sides of North Front and South Front Streets between Diamond and Allen (Perry) Streets, both sides of Prison Alley between North Front Street and the bluff, the north side of Fleet Street, and Parade Hill, and Franklin Square.

Kinderhook vicinity, \*Van Alen, Luycas, House, U.S. 9H, 2.1 miles south of U.S. 9. Kinderhook vicinity. \*Van Buren, Martin, House (Lindenwald), east of Kinderhook

on New York 9H.

Livingston, Livingston, Henry W., House (The Hill), at intersection of U.S. 9 and New York 82.

New Lebanon, \*Mount Lebanon Shaker Society, U.S. 20.

Stockport, The Church of Saint John the Evangelist, Chittenden Road,

#### Delaware County

Roxbury vicinity, \*Burroughs, John, Home, (Woodchuck Lodge), 2 miles from Roxbury.

#### Dutchess County

Fishkill vicinity, Van Wyck-Wharton House, on U.S. 9 south of Pishkill.

Hyde Park, Bergh-Stoutenburgh House. U.S. 9.

Hyde Park, Home of Franklin D. Roosevelt National Historic Site, 2 miles south of Hyde Park on U.S. 9.

Hyde Park, Stoutenburgh, William, House,

East Park, U.S. 9G.

Hyde Park, Vanderbilt Mansion National Historic Site, north edge of Hyde Park, Vanderbilt Mansion National U.S. 9.

Poughkeepsie, Church of the Holy Comforter

(Episcopal), 13 Davies Street, Poughkeepsie, Garfield Place Historic Dis-trict, both sides of Garfield Place.

Poughkeepsie, Italian Center, 225-227 Mill Street.

Poughkeepsie, Mill Street-North Clover Street Historic District, Mill, Mansion, Vassar,

Poughkeepsie, \*Morse, Samuel F. B., House, Locust Grove, 370 South Street.

Poughkeepsie, Poughkeepsie City Hall, 228 Main Street,

Poughkeepsie, Second Baptist Church, 36 Vassar Street

Poughkeepsie, Union Street Historic District, approximately 8 blocks in downtown Poughkeepsie centered around Union Street

Poughkeepsie, Vassar Home for Aged Men, 1 Vassar Street.

Vassar Institute, 12 Vassar Poughkeepsie, Street.

House Poughkeepsie, \*Vassar, Matthew, Academy and Livingston Springside, Streets.

#### Erie County

Buffulo, Albright-Knox Art Gallery, 1285 Elmwood Avenue.

Buffalo, Ansley Wilcox House National Historic Site, Delaware Avenue.

Buffalo, U.S. Post Office, 121 Ellicott Street.

#### Essex County

\*Adirondack Forest Preserve (see Clinton

Crown Point, \*Fort St. Frederic, junction of

New York 8 and U.S. 9N. Crown Point vicinity, Fort Crown Point, Crown Point Reservation, west of the south end of Lake Champlain Bridge and New

Lake Placid, Brown, John, Farm, John Brown Road.

Port Kent, "Watson, Elkanah, House, 3 miles east of U.S. 9.

Ticonderoga vicinity, \*Fort Ticonderoga, 2.5 miles south of Ticonderoga on New York

#### Franklin County

\*Adirondack Forest Preserve (see Clinton County).

### Fulton County

\*Adirondack Forest Preserve (see Clinton County). Johnstown, Fulton County Courthouse, North

William Street. Johnstown, \*Johnson Hall, Hall Street.

### Genesce County

Batavia, \*Holland Land Office, West Main Street,

# Greene County

Catskill, \*Cole, Thomas, House, 218 Spring Street.

Coxsackie vicinity, \*Bronck, Pieter, House, 2 miles northwest of Coxsackie on the west side of U.S. 9W.

Greenville vicinity, Prevost Manor House, west of Greenfield off New York 81,

### Hamilton County

\*Adirondack Forest Preserve (see Clinton County). Herkimer County

\*Adirondack Forest Preserve (see Clinton County)

Danube, Herkimer House, near New York 5S. East Herkimer vicinity, Fort Herkimer Church, south of East Herkimer on Route 58.

Herkimer, Herkimer County Courthouse, 320 North Main Street,

Herkimer, Herkimer County Historical Society (Dr. Walter Suiter House), 400 North Main Street.

Herkimer, Herkimer County Jail, 327 North Main Street.

Herkimer, The Reformed Church, 405 North Main Street.

Indian Castle vicinity, Indian Castle Church, East of Indian Castle on New York 5 South.

North Clover Streets, Davies and Lafayette Little Falls, Herkimer County Trust Co.
Place. Building, corner of Ann and Albany Streets.

Salisbury Center, Salisbury Center Covered Bridge, Fairview Road and Spruce Creek

#### Jefferson County

Sackets Harbor, Union Hotel, corner of Main and Ray Streets.

#### Kings County

Brooklyn, Boat House on the Lullwater of the Lake in Prospect Park, Prospect Park, rooklyn, \*Brooklyn Bridge (also in New Brooklyn.

York County), across the East River, connecting Brooklyn and Manhattan, Brooklyn,

rooklyn, \*Brooklyn Heights Historic Dis-trict, bounded by Atlantic Avenue, Court Street, Fulton Street, and the East River. Brooklyn, Flatbush Town Hall, 35 Snyder

Brooklyn, Houses on Hunterfly Road Historic District, 1698-1708 Bergen Street. Brooklyn, \*Plymouth Church of the Pilgrims,

75 Hicks Street. \*Wyckoff, Pieter, House, 5902 Brooklyn,

Canarsie Lane,

New York City, The Grecian Shelter, Prospect

Park near Parkside Avenue. New York City, Old Brooklyn Fire Headquar-ters, 365-367 Jay Street.

#### Lewis County

Lowville, \*Hough, Franklin B., House, Collins Street.

### Livingston County

Dansville, Pioneer Farm (McCurdy House), on the south side of Dansville on New York

#### Madison County

Cazenovia, Lorenzo, Ledyard Street (U.S. 20). Oneida, "Oneida Community Mansion House, Sherrill Road.

#### Monroe County

Rochester, \*Anthony, Susan B., House, 17 Madison Street.

Rochester, Campbell-Whittlesey House, 121
South Fitzhugh Street.

Rochester, Child, Jonathan, House and Breuster-Burke House Historia District, 37 South Washington Street and 130 Spring Street.

Rochester, Daisy Flour Mill, Inc., 1880 Blossom Road. Rochester, \*Eastman, George, House, 900

East Avenue. Rochester, Ely, Hervey, House, 11 Livingston

Rochester, Federal Building (Old Post Office), northeast corner of North Fitzhugh and Church Streets

Rochester, First Universalist Church, southeast corner of South Clinton Avenue and Court Street.

Rochester Savings Bank, 40 Rochester. Franklin Street.

# Montgomery County

Amsterdam vicinity, \*Eric Canal, 6 miles west of Amsterdam on New York 53, Fort Johnson, Village of Fort Johnson, junetion of S.R. 5 and 67.

### Nassau County

Oyster Bay, Long Island, Sagamore Hill National Historic Site, end of Cove Neck Road. Port Washington, \*Sousa, John Philip. House, Wildbank, 14 Hicks Lane, Sands Point.

# New York County

New York, The Admiral's House, Governor's Island.

New York, \*Arthur, Chester A., House, 123 Lexington Avenue.

New York, Bialystoker Synagogue (Willett Street Methodist Episcopal Church), 7-13 Willett Street.

New York, Blackwell House, Welfare Island, New York, The Block House, Governor's Island

New York, \*Brooklyn Bridge, Boroughs of Manhattan and Brooklyn across the East

New York, \*Carnegie Hall, Seventh Avenue,

56th to 57th Streets.

New York, \*Carnegie, Andrew, Manison, 2 East 91st Street.

New York, Castle Clinton National Monument, South Ferry.

Williams, Governor's York, Castle

New York, \*Central Park, bounded by Central Park South, Fifth Avenue, Central Park West, and 110th Street.

New York, Central Synagogue (Congregation Ahawath Chesed-Shaar Hashomayim), 646-652 Lexington Avenue.

New York, Chapel of the Good Shepherd, Welfare Island.

New York, Church of the Holy Apostles, 300 Ninth Avenue.

New York, \*City Hall, Broadway and Chambern Street

New York, City Hospital, Welfare Island.

New York, \*Cooper Union, Cooper Square, Seventh Street and Fourth Avenue.

New York, Dakota Apartments, 1 West 72d New York, \*Dyckman, William, House, 4881

Broadway. New York, Federal Hall National Memorial,

Wall and Nassau Streets. New York City, Fire House, Engine Company

31, 87 Lafayette Street. New York, Fire House Engine Company Thity-three, 44 Great Jones Street.

New York, First National City Bank, 55 Wall

New York, General Grant National Memorial, Riverside Drive and West 122d Street. National

ew York, Hamilton Grange Memorial, 287 Convent Avenue. New York, High Bridge Aqueduct and Water Tower, Harlem River at West 170th Street

(also in Bronx County). New York, India House, 1 Hanover Square.

New York, Jefferson Market Courthouse, 425 Avenue of the Americas.

New York, Lighthouse, Welfare Island. New York, Madison Avenue Facade of the Squadron A Armory, Madison Avenue between 94th and 95th Streets.

New York, Moore, William H., House, 4 East 54th Street.

York, J. P. Morgan and Co. Building, 23 Wall Street.

New York, \*Morgan, Pierpont, Library, 33 East 36th Street.

New York, \*Morris-Jumel Mansion, 160th Street and Edgecombe Avenue.

New York, Municipal Building, Centre Street. New York, \*New York Public Library, Fifth Avenue and 42nd Street.

New York, New York Shakespeare Festival Public Theater (Astor Library), 425 Lafayette Street.

New York, The Octagon, Welfare Island. New York City, 170-176 John Street Building, 170-176 John Street,

New York, 131 Charles Street House.

New York, \*The Players, 16 Gamercy Park. New York, \*Pupin Physics Laboratories, 1998. Columbia University, Broadway and 120th

New York, St. James Church, 32 James Street. New York, Saint-Mark's-in-the-Bowery, East 10th Street at Second Avenue.

New York, \*St. Paul's Chapel, Broadway between Pulton and Vesey Streets.

New York City, Schermerhorn Rose Block (New York State Maritime Museum Block), bounded by Front, Pulton, South Streets, and Burling Slip.

New York, Smallpox Hospital, Welfare Island. New York, Strecker Memorial Laboratory, Welfare Island.

New York, South Street Seaport

New York, South Street Scaport.

New York, Statue of Liberty National Monument, Liberty Island, New York Harbor (also in Hudson County, N.J.).

New York, Stuyvesant-Fish House, 21 Stuy-

vesant Street

New York, Theodore Boosevelt Birthplace National Historic Site, 28 East 20th Street. New York, \*Tredwell (Scabury) House, Old

Merchant's House, 29 East Fourth Street. New York, U.S. Customhouse, Bowling Green. New York, Watson, James, House, 7 State Street

New York, \*Woolworth Building, 233 Broadway.

#### Niagara County

Niagara Falls, \*Niagara Reservation, Youngstown vicinity, \*Old Fort Niagara, north of Youngatown on New York 18.

#### Oneida County

Clinton, Hamilton College Chapel, Hamilton College Campus,

Fort Stanwix National Monument, bounded by Dominick, Spring, Liberty, and James Streets.

Rome vicinity, \*Oriskany Battlefield, 5 miles east of Rome on New York 69. Utlca, Fountain Elms, 318 Genesee Street.

Utica, Utica State Hospital, 1213 Court Street. Westernville, \*Floyd, General William, House, West side of Main Street.

### Onondaga County

Syracuse, Gere, Robert, Bank Building, 121 East Water Street.

Syracuse, Onondaga County Savings Bank Building (Gridley Building), 101 South Salina Street.

Syracuse, Syracuse Savings Bank, 102 North Salina Street

Syracuse, Teall, Olider, House, 105 South Beech Street.

Syracuse, Third National Bank (Community Chest Building), 107 James Sireet. Syracuse, Weighlock Building, southeast cor-

ner of Erie Boulevard and Montgomery Street.

# Ontario County

Geneva, Parrott Hall (Denton House), West North Street between Castle Street and Preemption Road.

Victor vicinity, \*Broughton Hill, 1.25 miles south of Victor.

### Orange County

\*Delaware and Hudson Canal (also in Sullivan and Ulster countles and Pike and Wayne countles, Pa.).

Goshen, \*Historic Track, Main Street. Harriman, \*Harriman, E. H., Estate (Arden),

New York 17., New Windsor, New Windsor Cantonment, Temple Hill Road.

Newburgh, Crawford, David, House, 189 Montgomery Street.

Newburgh, Dutch Reformed Church, northeast corner of Grand and Third Streets.

Newburgh, \*Washington's Headquarters, Liberty and Washington Streets.

\*Palisades Interstate Park (see Bergen County, N.J.).

Vails Gate, Knox Headquarters, Quassaick Avenue and Forge Hill Road.

West Point, \*U.S. Military Academy, New York 218.

### Oswego County

Oswego, Fort Ontario, East Seventh Street, Oswego, Oswego City Library, 120 East Second Street.

## Otsego County

Cooperstown, Otsego County Courthouse, 193 Main Street.

Springfield, Hyde Hall, Glimmerglass State Park, east of County Route 31.

#### Putnam County

Brewster, Old Southeast Church, off New York 22, south of intersection with Putnam Lake Road.

### Queens County

Flushing, Flushing Town Hall, 137-35 Northern Boulevard.

Flushing, Kingsland Homestead, 37th Street and Parsons Boulevard.

Flushing, \*Old Quaker Meetinghouse, south side of Northern Boulevard.

Richmond Hill, \*Riis, Jacob, House, 84-41 120th Street.

### Rensselaer County

Rensselaer, \*Fort Crailo, south of Columbia Street on Riverside Street.

Schaghticoke, Knick Knickerbocker Road. Knickerbocker Mansion.

Troy, Burden Iron Works, Office Building, Polk Street.

Troy, Cannon Building, 1. Broadway. Troy, Fifth Avenue-Fulton Street Historic District, two blocks of Fifth Avenue, on the eastern edge of the downtown Troy business district, bounded on the north by Grand Street, on the south by Broadway, on the east (between Grand and Fuiton Streets) by Sixth Avenue and (between Fulton Street and Broadway) by Union Street, and on the west by Williams Street.

Troy, Gasholder House, Troy Gas Light Co., northwest corner of Jefferson Street and Fifth Avenue.

Troy, Ilium Building, northeast corner of Fulton and Fourth Streets. Troy, McCarthy Building, 255-257 River

Troy, National State Bank Building, 297 River Street.

Troy, W. & L. E. Gurley Co., 514 Pulton Street.

Walloomsac vicinity, \*Bennington Battle-field, New York 67, on Vermont line.

### Richmond County

New Brighton, Staten Island, Sailors' Snug Harbor Historic District, Richmond Terrace. Rosebank, Austen, Elizabeth Alice, House, 2

Hyland Boulevard. Staten Island, Battery Weed, Fort Washing-

ton Reservation. Staten Island, \*The Voorlever's House, Arthur

Kill Road, opposite Center Street. Tottenville. \*Conference

House, Hylan Boulevard.

# Rockland County

\*Palisades Interstate Park (see Bergen County, N.J.).

Stony Point vicinity, \*Stony Point Battle-field, north of Stony Point on U.S. 9W and U.S. 202

Tappan, \*De Wint House, Livingston Avenue and Oak Tree Road.

# St. Lawrence County

\*Adirondack Forest Preserve (see Clinton County).

Saratoga County

Albany vicinity, Saratoga National Historical Park, 30 miles north of Albany on U.S. 4 and New York 32.

Ballston Sps. Old Saratoga County Court-house Complex, 46 West High Street. Mount McGregor, Grant Cottage, County

Route 101 north of U.S. 9.

Sarotoga, Casino-Congress Park-Circular Street Historic District, bounded on the west by Broadway, on the north by Spring Street, and the southeast by Circular Street.

Saratoga Springs, Todd, Hiram Charles, House, 4 Franklin Square.

### Schenectady County

Delanson vicinity, Christman Bird and Wildlife Sanctuary, southeast of Delanson on Schoharie Turnpike.

Schenectady, Nott Memorial Hall, Union College, Union College campus.

### Schoharie County

North Blenheim, \*Old Blenheim Bridge, New York 30.

Schoharie, Old Lutheran Parsonage, adjacent to Spring Street in Lutheran Cemetery, Schoharie, Schoharie Valley Railroad Complex, Depot Lane.

#### Schuyler County

Tyrone vicinity, \*Lamoka, 2 miles west of Tyrone at northern edge of Lamoka Lake.

#### Seneca County

\*Stanton, Elizabeth Cady, Seneca Falls. House, 32 Washington Street.

#### Suffolk County

Cutchogue, \*The Old House, New York 25. East Hampton, Long Island, \*Moran (Thomas) House, Main Street.

Montauk vicinity, Montauk Point Lighthouse.

tony Brook, \*Mount, William Sydney, House, Gould Road and New York 25. Stony Brook,

#### Sullivan County

\*Delaware and Hudson Canal (see Orange County).

### Tioga County

Owego, Tioga County Courthouse, Village Park.

### Tompkins County

Ithaca, Boardman House, 120 East Buffalo Street.

Ithaca, Clinton House, 116 North Cayuga Street.

Ithaca, DeWitt Park Historic District, square bounded roughly by properties fronting on East Buffalo, East Court, North

Cayuga, and North Tioga Streets. haca. \*Morrill Hall, Cornell University, Cornell University campus.

Ithaca, Second Tompkins County Court-House, 121 East Court Street.

# Ulster County

\*Delaware and Hudson Canal (see Orange

County).
sopus, \*Burroughs, John, Cabin (Slabsides), west of West Park. Esopus,

\*Burroughs, John, Riverby Study, Esopus, West Park.

Hurley, \*Hurley Historic District, Hurley Street, Hurley Mountain Road, and Schoonmaker Lane.

Kingston, Clinton Avenue Historic District, includes all of Clinton Avenue between Westbrook Lane and North Front Street, North Front Street between Clinton Avenue and Fair Street, and the east side of Fair Street between North Front and John Streets.

Kingston, Kingston City Hall, 408 Broadway. Kingston, Senate House, northwest side of Clinton Avenue near the intersection of North Front Street.

New Paltz, \*Hasbrouck Jean House, Huguenot Street, opposite its junction with North Street.

New Paltz, \*Huguenot Street Historic District, Huguenot Street.

### Warren County

\*Adirondack Forest Preserve (see Clinton

Joshua's Rock, Lake George vicinity, \*The Owl's Nest (Edward Eggleston Estate), Route 9L.

### Wayne County

Palmyra, Market Street Historic District, Both sides of Market Street.

#### Westchester County

Croton-on-Hudson, \*Van Cortlandt Manor, U.S. 9, north of intersection with U.S. 9A Dobbs Ferry, Hyatt-Livingston House, 152 Broadway.

Katonah, Jay, John, Homestead, Jay Street, Mount Vernon, St. Paul's Church National Historic Site, Eastchester, Mount Vernon, Mount Vernon, Stevens, John, House, 29 West

Fourth Street.

North Tarrytown, \*Dutch Reformed (Sleepy Hollow) Church, north edge of Tarrytown on U.S. 9.

Tarrytown, Gould, Jay, Estate (Lyndhurst),

635 South Broadway.
Tarrytown vicinity, \*Irving, Washington,
House (Sunnyside), Sunnyside Lane.
283 Rell-

Upper Mills, \*Philipsburg Manor, 381 Bellwood Avenue. Yonkers, \*Philipse Manor, Warburton Avenue

and Dock Street.

Yonkers, Trevor, John Bond, House, 511 Warburton Avenue.

#### NORTH CAROLINA

#### Alamance County

Alamance vicinity, Alamance Battleground State Historic Site, 4 miles south of Alamance on North Carolina 62.

Burlington vicinity, Allen House, southwest of Burlington on Route 1, off North Carolina 62, near intersection with Route 1129.

#### Alleghany County

Whitehead vicinity, Brinegar Cabin, at mile 238.5, Blue Ridge Parkway.

#### Anson County

Wadesboro, Boggan-Hammond House and Alexander Little Wing, 210 Wade Street.

### Beaufort County

Bath, Bath Historic District, bounded on the west by Bath Creek, on the north by North Carolina 92, on the east by King Street, and on the south by Bath Creek.

Bath, Bonner House, Main and Front Streets. Bath, \*Palmer-Marsh House, 104 Main Street. Bath, St. Thomas Episcopal Church, Craven Street.

Washington, Bank of Washington, West End Branch, 216 West Main Street.

Washington, Beaufort County Courthouse, corner of West Second and Market Streets.

#### Bertie County

Roxobel vicinity, Woodbourne, west of Roxobel on Route 1139.

Windsor vicinity, Hope Plantation, 4 miles northwest of Windsor off North Carolina

Windsor vicinity, Jordan House, south of Windsor on North Carolina 1522.

Windsor vicinity, King House, northwest of Windsor on North Carolina 1116.

### Bladen County

Carvers, Oakland Plantation, off North Carolina 1730.

White Oak vicinity, Harmony Hall, west of White Oak on State Route 1351, near the Cape Fear River.

#### Brunswick County

Orton vicinity, St. Philip's Church ruins, bounded on the east by the Cape Fear River, on the south by County Route 1533, on the west by County Route 1529, and on the north by Orton Plantation.

#### Buncombe County

Asheville, \*Biltmore Estate, Biltmore Plaza.

Asheville, \*Wolfe, Thomas, House, 48 Spruce Street.

#### Burke County

Burke County Courthouse, Morgantown. Courthouse Square, bounded on the northwest by Union Street, on the northeast by Sterling Street, on the southeast by Meeting Street, and on the southwest by Green Street

Morganton, Creckside, intersection of U.S. 70 and 70-A west of Morgantown.

Morganton vicinity, Pleasant Valley, junction of Routes 1423, 1439, and 1438.

#### Cabarrus County

Concord vicinity, \*Reed Gold Mine, 11 miles southeast of Concord on North Carolina 601 and 200.

#### Caldwell County

Lenoir vicinity, Fort Defiance, north of Lenoir on North Carolina 268.

Camden, Camden County Courthouse, on North Carolina 343, 0.25 mile north of junction with U.S. 158 and U.S. 168.

Camden vicinity, Milford, on S.R. 1205, 05 mile south of junction with S.R. 343.

### Carteret County

Atlantic Beach vicinity, Fort Macon, on Bogue Point, on Fort Macon Road 4 miles east of Atlantic Beach.

Cape Lookout, Cape Lookout Light Station, on Core Banks, across Barden Inlet from Shackleford Banks,

#### Catawba County

Claremont vicinity, Bunker Hill Covered Bridge, 2 miles east of Claremont of U.S. 70.

Newton vicinity, St. Paul's Church and Ceme-tery (Lutheran), junction of North Caro-lina 1149 and North Carolina 1164.

### Chowan County

Edenton, The Barker House, south terminus of Broad Street. Edenton, \*Chowan County Courthouse, East

King Street.

Edenton, \*Cupola House, 408 South Broad Street.

Edenton, Iredell, James, House, 107 East Church Street.

# Craven County

New Bern, Attmore-Oliver House, 513 Broad Street.

New Bern, Blades House, 602 Middle Street, New Bern, The Bryan House and Office, 603-605 Pollock Street.

New Bern, Cedar Grove Cemetery, Bounded by Queen, George, Cypress, Howard, and Metcalf Streets. New Bern, Centenary Methodist Church, 209

New Street. New Born, Central Elementary School, 311-313 New Street and 517 Hancock Street.

New Bern, Christ Episcopal Church and Parish House, 320 Pollock Street. New Bern, Coor-Bishop House, 501 East Pront Street

Street. New Bern, Coor-Gaston House, 421 Craven

New Bern, First Baptist Church, northwest corner of Middle Street and Church Alley New Bern, First Presbyterian Church and Churchyard, New Street between Middle and Hancock Streets.

New Bern, Harvey Mansion, 219 Tryon Palace

New Bern, Hawks House, 306 Hancock Street. New Bern, Hollister, William, House, 613

New Bern, Jerkins, Thomas, House, 305 Johnson Street.

New Bern, Masonic Temple and Theater, 516 Hancock Street.

New Bern, Rhem-Waldrop House, 701 Broad Street.

New Bern, St. Paul's Roman Catholic Church, 510 Middle Street.

ew Bern, Simpson-Oaksmith-Patterson House, 226 East Front Street.

New Bern, Smallwood, Eli, House, 524 East Front Street.

New Bern, Smith, Benjamin, House, 210 Hancock Street.

New Bern, Smith-Whitford House, 506 Craven Street. New Bern, Stanly, Edward R., House, 502 Pol-

lock Street.

New Bern, Stanly, John Wright, House, 307 George Street,

New Bern, Stevenson House, 609-611 Pollock

New Bern, Taylor, Isaac, House, 228 Craven

New Bern, Tisdale-Jones House (New Bern City Schools Administration Building), 520 New Street.

New Bern vicinity, Bellair, 0,3 mile north of the junction of North Carolina 1401 and

#### Cumberland County

Fayetteville, Belden-Horne House, 233 Green

Payetteville, Cool Spring Place, 119 North Cool Spring Street.

Payetteville, Kyle House, 234 Green Street. Payetteville, Market House, Market Square. Payetteville, Nimocks House, 225 Dick Street.

#### Currituck County

Shawboro, The Twin Houses, on Highway 168 at junction with S.R. 1203 and 1147.

#### Dare County

Kitty Hawk, Wright Brothers National Memorial.

Manteo vicinity, Roanoke Island, Fort Ba-leigh National Historic Site, 4 miles north of Manteo on U.S. 158.

# Davidson County

Lexington, Old Davidson County Courthouse, Main and Center Streets.

#### Durham County

Bahama vicinity, Hardscrabble, southwest of Bahama on Route 1003, 0.9 mile west of the junction with Route 1461.

Durham vicinity, Bennett Place State Historic Site, intersection of State Routes 1313 and 1314.

Durham vicinity, \*Duke Homestead and To-bacco Factory, 0.5 mile north of Durham on Guess Road and east on County Route 1025.

### Edgecombe County

Battleboro, Old Town Plantation, U.S. 97, 4.7 miles east of the junction with U.S. 301. Battleboro, St. John's Episcopal Church, East Main Street.

Tarboro, The Barracks, 1100 Albemarle Street.

Tarboro, Blount House (The Grove), 130 Bridgers Street.

Tarboro, Calvary Episcopal Church and Churchyard, 411 East Church Street. Tarboro, Cotton Press, Town Common.

Turboro, Turboro Town Common, bounded by Wilson Street, Albemarle Avenue, Park Avenue, and St. Patrick Street.

Tarboro, Walston-Bulluck House (Pender Museum), 1018 St. Andrews Street,

Tarboro vicinity, Bracebridge Hall, near small crossroads of Macklesfield.

Tarboro vicinity, Coolmore Plantation, west of Tarboro on U.S. 64.

Tarboro Vicinity, Piney Prospect (Sugg House), 5.7 miles south of Tarboro off Route 1601.

#### Forsyth County

Salem College campus and area near Salem Square.

Winston-Salem, \*Salem Tavern, 800 South Main Street.

Winston-Salem, \*Single Brother's House, southwest corner of South Main and Academy Streets.

#### Franklin County

Louisburg, The Person Place, 603 North Main Street.

#### Gates County

Gatesville, Elmwood Plantation, 0.6 mile north of the junction of Route 1400 and North Carolina 37.

#### Guilford County

Greensboro, Blandwood, 411 West Washington Street.

Greensboro vicinity, Guilford Courthouse National Military Park, 6 miles northwest of Greensboro near U.S. 220.

High Point, Haley, John, House, 1805 East Lexington Avenue.

Jamestown vicinity, Mendenhall, Richard, Plantation Buildings, U.S. 29-70A.

#### Halifax County

Halifax, Halifax Historic District, bounded on the southwest by St. David Street, on the northwest by the Owens House drainage ditch, on the northeast by the Roanoke River, and on the southeast by the Magazine Spring Gut.

### Henderson County

Plat Rock vicinity, \*Carl Sandburg Home Na-tional Historic Site, 0.25 mile west of Plat Rock.

### Hertford County

Ahoskie vicinity, Mitchell, William, House, 3 miles east of Ahoskie on North Carolina 350.

Como vicinity, Hare Plantation House, miles west of the junction of Route 1317 and U.S. 258.

Como vicinity, Riddick House, I mile south of the intersection of Routes 1319 and 1322.

Murfreesboro, The Columns, Jones Drive. Murfreesboro, Freeman House (H Academy), 200 East Broad Street, Freeman House (Hertford

Murfreesboro, Meirose, 100 East Broad Street. Murfreesboro, Myrick House, 402 Broad Street

Murfreesboro, Murfreesboro Historic District, bounded on the east by a line 60 feet east of Fourth Street; on the south by Vance Street extending beyond to a point 1,050 feet west of Liberty Street and 300 feet south of Main Street; on the west by a line 500 feet west of Winder Street; and on the north by a line 120 feet north of Broad

Murfreesboro, Rea, William, Store, East Williams Street.

Murfreesboro, Roberts-Vaughan House, 130 East Main Street.

Murfreesboro, Wheeler, John, House, 403 East Broad Street.

#### Iredell County

Statesville vicinity, Fort Dobbs, Fort Dobbs Road.

### Johnson County

Clayton vicinity, Sanders-Hairr House, Route 1525 south of Clayton.

Newton Grove vicinity, Bentonville Battle-ground State Historic Site, 2 miles north of Newton Grove on County Route 1008.

Newton Grove vicinity, Harper House, Bentonville Battleground State Historic Site.

#### Jones County

Winston-Salem, Bethabara Moravian Church, Pollocksville vicinity, Foscus Plantation 2147 Bethabara Road.

Winston-Salem, \*Old Salem Historic District, of the junction of U.S. 17 and North Carolina 1002

Pollocksville vicinity, Sanderson House, southwest of Pollocksville on North Carolina 1115.

Trenton, Grace Episcopal Church, Lake View Drive and Weber Street.

### Lenoir County

Falling Creek vicinity, Cedar Dell, southeast of Falling Creek on North Carolina 1338, 0.4 mile from the intersection with North Carolina 1324.

Falling Creek vicinity, Wood, Dempsey, House, southwest of Falling Creek on North Carolina 1324

Kinston, Peebles House (Harmony Hall), 109 East King Street.

Kinston vicinity, Jackson, Jesse, House, on U.S. 11, south of Kinston.

#### Lincoln County

Iron Station vicinity, Ingleside, State Route 1383, 0.1 mile south of junction with High-Way 73.

Iron Station vicinity, Magnolia Grove, at junction of State Routes 1309 and 1313.

Lincolnton, Shadow Lawn, 301 West Main Street.

Lincolnton vicinity, Loretz House, northwest of Lincolnton on State Route 1204.

Lincolnton vicinity, Book Springs Camp Meeting Ground, on North Carolina 1373, 0.5 mile north of the intersection with North Carolina 16.

Machpelah vicinity, Tucker's Grove Camp Meeting Ground, north of Machpelah off North Carolina 1360.

# McDowell County

Pleasant Gardens, Carson House, east of Pleasant Gardens on U.S. 70.

### Mecklenburg County

Charlotte, Alexander, Hezekiah, House, 3420 Shamrock Drive.

Charlotte, Rosedale, 3427 North Tryon Street. Davidson, Eumenean Hall, Davidson College campus.

Davidson, Philanthropic Hall, Davidson College campus.

Huntersville, Cedar Grove, Route 2136, 0.8 mile northeast of junction with Route 2131.

Huntersville, Holly Bend, on State Route 2720, 0.25 mile west of junction with State

Route 2127. Huntersville vicinity, Latta House, 6 miles south of Huntersville on State Route 2125.

# Montgomery County

Mount Gilead vicinity, \*Town Creek Indian Mound, 4.5 miles southeast of Mount Glicad on North Carolina 73.

# Moore County

Carthage vicinity, Alston House, 8 miles northeast of Carthage on County Route

### Nash County

Dortches vicinity, Dortche House, southwest of Dortches on North Carolina 1527.

Rocky Mount vicinity, Stonewall, Falls Road Extension.

# New Hanover County

Wilmington, City Hall-Thalian Hall, 100 North Third Street.

Wilmington vicinity, \*Fort Fisher, 18 miles south of Wilmington on U.S. 421.

### Orange County

Chapel Hill, Chapel of the Cross, 304 East Franklin Street.

Chapel Hill, Chapel Hill Historic District. Chapel Hill, \*Old East, University of North Carolina, University of North Carolina

Chapel Hill, Playmakers Theatre (Smith Cameron Avenue, University of Hall)

North Carolina.

Hillsborough, Ayr Mount, St. Mary's Road, Hillsborough, Burwell School, North Churton Street.

Commandant's House, The, Hillsborough, Barracks Road.

Hillsborough, Eagle Lodge, 142 West King

Hillsborough, Hazel-Nash House, 116 West Queen Street

Hillsborough, Nash Law Office, 143 West Margaret Lane.

Hillsborough, \*Nash-Hooper House, 118 West Tryon Street Hillsborough, Old Orange County Court-

house, 106 East King Street. Hillsborough, Ruffin-Roulhac House, northeast corner of Churton and Orange Streets St. Matthew's Episcopal Hillsborough, Church and Churchyard, St. Mary's Road.

Hillsborough, Sans Souci, East Corbin Street. Hillsborough vicinity, Moorefields, on north Carolina 1135, 0.1 mile from its junction with North Carolina 1134.

### Pasquotank County

Elizabeth City, Old Brick House, 182 Brick

House Lane.
South Mills, Morgan House, 4.1 miles north
of the junction of Route 1333 and U.S. 17.

#### Pender County

Vista, Sloop Point, off Route 1581, 2.4 miles from the junction with U.S. 17.

Wilmington vicinity, Moores Creek National Military Park, 25 miles northwest of Wilmington on North Carolina 210.

#### Perquimans County

Bethel vicinity, Myers-White House, north-east of Bethel on Route 1347, 0.7 mile east of the junction with Route 1339.

Hertford vicinity, Newbold-White southeast of Hertford off Route 1336 north of the junction with Route 1337.

#### Pitt County

Grimesland vicinity, Grimesland Plantation, east of Grimesland on Route 2.

#### Polk County

Tryon vicinity, Block House Site, 0.5 mile east of U.S. 176 on the boundary between North and South Carolina.

#### Randolph County

Flint Hill Vicinity, Skeen's Mill Covered Bridge, Southwest of Flint Hill, 1.7 miles west on Route 1406 from the junction with Route 1408.

Pisgah, Pisgah Community Covered Bridge, Route 1109, 0.5 mile south of the junction with Route 1112.

### Richmond County

Hamlet, Scaboard Coast Line Passenger Depot, Main Street

Rockingham, Great Falls Mill, West Washington and Broad Avenue.

#### Rockingham County

Monroeton vicinity, Troublesome Creek Iron-Works, about 1.5 miles north of Monroeton on North Carolina 2422.

Wentworth, Wright Tavern, North Carolina 65.

### Rowan County

Granite Quarry vicinity, Braun, Michael, House, northwest of Granite Quarry on North Carolina 2308, 0.5 mile from the junction of North Carolina 2308 and U.S. 52

Rockwell vicinity, Grace Evangelical and Reformed Church, south of Rockwell near the intersection of Routes 1221 and 2335.

Salisbury, Community Building, Rowan County Courthouse, 200 North Main Street

Salisbury, Henderson, Archibald, Law Office, corner of Church and Fisher Streets.

McNeely-Strachan House, Salisbury. South Jackson Street.

Salisbury, Maxwell Chambers House, 116
South Jackson Street,
Salisbury, Zion Lutheran Church, Route
1006, 0.5 mile from the junction with Route 1221.

Long, Alexander, House, Sowers Spencer, Ferry Road.

#### Rutherford County

Rutherfordton, Trinity Lutheran Church, 702 North Main Street.

Rutherfordton vicinity, Fox Haven Planta-tion, 1.4 miles north of the intersection of North Carolina 1157 and 108.

#### Union County

Monroe, Monroe City Hall, 102 West Jefferson Street.

Union Courthouse, Courthouse Monroe. Square.

#### Vance County

Williamsboro, St. John's Episcopal Church, Route 1329.

Williamsboro vicinity, Burnside Plantation House, on Route 1335 about 1.8 miles east of Williamsboro Crossroads.

#### Wake County

Raleigh, Andrews-Duncan House, 407 North Blount Street.

Raleigh, Christ Episcopul Church, 120 East Edenton Street

Raleigh, Dodd-Hinsdale House, 330 Hillsborough Street

Raleigh, Executive Mansion, 210 North Blount Street.

Raleigh, Federal Building (Raleigh Post Office and Courtroom), 300 Fayetteville Street.

Raleigh, Hawkins-Hartness House, 310 North Blount Street. Haywood Hall, 211 New Bern

Avenue. Raleigh, Haywood, Richard B., House, 127

East Edenton Street. Raleigh, Heck-Andrews House, 309 North Blount Street

Raleigh, Lane, Joel, House, 728 West Hargett Street.

Raleigh, Lewis-Smith House, 515 North Wilmington Street.

Raleigh, Mordecai House, Mimosa Street Raleigh, Raleigh Water Tower, 115 West Mor-

gan Street Raleigh, St. Mary's Chapel, 900 Hillsborough Street.

Raleigh, Scaboard Coast Line Railroad Co.

Office Building, 325 Halifax Street.

Raleigh, State Bank of North Carolina (Christ Church Rectory), 11 New Bern Avenue.

Raleigh, State Capitol Building, Capitol Square, bounded by Wilmington, Edenton, Salisbury, and Morgan Streets.

Raleigh, White-Holman House, 209 East Morgan Street.

Raleigh vicinity, Midway Plantation, 8 miles east of Raleigh on U.S. 64.

Raleigh vicinity, Yates Mill, Lake Wheeler

### Warren County

Vaughan vicinity, Buck Spring Plantation (Nathaniel Macon House), no Vaughan on County Route 1348, north of Washington County

Creswell vicinity, Somerset Place State Historic Site, 9 miles south of Creswell on Lake Phelps.

### Watauga County

Valle Crucis vicinity, Mast Farm, on Route 1112, 0.4 mile east of the junction with Route 1135.

#### Wayne County

Premont vicinity, Aycock, Charles B., Birth-place, 1 mile south of Fremont off U.S. 117,

#### Wilkes County

Purlear vicinity, Cleveland, Robert, Log House, on Route 1300, 0.2 mile northwest of the junction with Route 1317.

Wilkesboro, Old Wilkes County Jail, North Bridge Street.

### Yadkin County

Richmond Hill vicinity, Richmond Hill Law School, north of Richmond Hill on County Route 1530.

# NORTH DAKOTA

### Benson County

Fort Totten vicinity, Fort Totten, south of Fort Totten.

### Billings County

Medora, Theodore Roosevelt National Memorial Park (also in McKenzie County).

### Burleigh County

Bismarck, Camp Hancock Site, 101 Main Avenue.

Menoken vicinity, "Menoken Indian Villiage Sife, 1.25 miles north of Menoken, Verendrye State Park.

#### McKenzie County

Theodore Roosevelt National Memorial Park (see Billings County).

### Mercer County

Stanton vicinity, \*Big Hidatsa Village Site, north bank of Knife River, I mile north of Stanton.

### Williams County

Buford vicinity, Fort Union Trading Port National Historic Site, west of Buford (also in Roosevelt County, Mont.).

### Adams County

Locust Grove vicinity, \*Serpent Mound, 5 miles northwest of Locust Grove on Ohio 73.

## Allen County

Spencerville vicinity, \*Miami and Eric Canal, Deep Cut, 2 miles south of Spencerville on Ohio 66.

### Athens County

Athans, "Manasseh Cutler Hall, Ohio Univer-

sity, Ohio University campus. he Plains, Hartman Mound (Connett Mound), Ohio 682, 0.1 mile west on small road.

# Auglaize County

Wapakoneta vicinity, Fort Amanda Site, 9 miles northwest of Wapakoneta on Ohio

# Brown County

Fincastle vicinity. Eagle Township Works ! Mound, southeast of Fincastle off Mound

Ripley vicinity, Rankin, John, House, east of Ripley, Liberty Hill.

### Butler County

Hamilton vicinity, Fairfield Township Works I, about 3.6 miles northeast of Hamilton between Ohio 4 and the Great Miami River Jacksonburg vicinity, Mann Mound (Leslie Mound), north of Jacksonburg off Gingrich

Middletown vicinity, Great Mound, about 3.5 miles west of Middletown off Wayne-Madison Road.

Oxford, Fisher Hall (Oxford Female College), Miami University campus.

Oxford, \*McGuffey, William H., House 401 East Spring Street.

Pisgah vicinity, Union Township Works II, about 1 mile south of Pisgah.

#### Carroll County

Carrollton, McCook, Daniel, House, Public

Carrollton vicinity, Petersburg Mill, 4.3 miles south of Carrollton on Ohio 322,

### Clark County

Enon, Enon Mound, Mound Street.

#### Columbiana County

East Liverpool, \*The Beginning Point of the U.S. Public Land Survey, on the Ohio-Pennsylvania boundary (also in Beaver County, Pa.)

East Liverpool, East Liverpool Pottery, southwest corner of Second and Market

East Liverpool, Thompson, Cassius Clark, House, 305 Walnut Street.

#### Cuyahoga County

Valley View Village. \*Ohio and Eric Canal, Ohio 631.

## Darke County

Fort Jefferson, Fort Jefferson Site, Ohio 121.

# Erie County

Milan, \*Edison, Thomas Alva, Birthplace.

# Fairfield County

lancaster, \*Sherman, John, Birthplace, 137 East Main Street.

Lancaster, Square 13 Historic District. Lancaster vicinity, Chestnut Ridge Farm,

southwest of Lancaster off U.S. 22. Lancaster vicinity, Concord Hall, 1445 Cin-

cinnati-Zanesville Road SW. Lancaster vicinity, Wollow Lane Farm, southwest of Lancaster on U.S. 22.

Tariton vicinity, Tariton Cross Mound, 0.5 mile north of Tariton on County Route 131.

### Franklin County

Columbus, Campbell Mound, McKinley Ave-

nue. 0.5 mile south of Trabue Road. Columbus, Fort Hayes, Cleveland Avenue and Interstate 71.

Columbus, Harrison, General William Henry Headquarters (Jacob Oberdier House), 570 West Broad Street.

Columbus, Hayes and Orton Halls, The Ohio State University, The Oval.
Columbus, Ohio Statehouse, southeast cor-

her of Broad and High Streets.

Columbus, Old Governor's Mansion, 1234 East Broad Street.

Columbus, Wyandotte Building, 21 West Broad Street.

Westerville, Hanby House, 160 West Main

Westerville, Towers Hall, Otterbein College, West Main and Grove Streets, Otterbein College campus.

### Gallia County

Gallipolis, Our House, 434 First Avenue. Greene County

Cedarville vicinity, Pollock Works, west of Cedarville off U.S. 42.

Cedarville vicinity, Williamson Mound State Memorial, northwest of Cedarville near U.S.

Pairborn vicinity, Huffman Field, Wright-Patterson Air Force Base, 1 mile southwest of Pairborn.

Pairborn vicinity, Wright-Patterson Air Force Base Mound, Area B, P Street between Seventh and Eighth Streets.

#### Guernsey County

Old Washington vicinity, \*S Bridge, National Road, 4 miles east of Old Washington on

#### Hamilton County

Cincinnati, Albee Theater, 13 East Fifth

Cincinnati, Cincinnati City Hall, 801 Plum

Cincinnati, Cincinnati Music Hall, 1243 Elm. Street

Cincinnati, Cincinnati Union Terminal, 1301 Western Avenue.

Cincinnati, Cuvier Press Club, 22 Garfield

Cincinnati, Delta Queen (steamboat), Public Landing.

Cincinnati, Findlay Market Building, Esplanade at Elder Street, between Elm and Race Streets.

Cincinnati, Langdon House, 3626 Eastern Avenue.

Cincinnati. \*Pendleton, George Hunt.

House, 559 East Liberty Street.
Cincinnati, Pittman, Benn, House, 1852
Columbia Parkway.

Cincinnati, Plum Street Temple, Eighth and Plum Streets

Cincinnati, Probasco, Henry, House, 430 West Cliff Lane. Cincinnati, Rookwood Pottery, Celestial and

Rookwood Place. Cincinnati, Stowe House, 2950 Gilbert

Avenue Cincinnati, William Howard Taft National

Historic Site, 2038 Auburn Avenue.
Elizabethtown vicinity, Fort Hill (Fort Miami), approximately 3 miles south of Elizabethtown on Brower Road.

Montgomery, Universalist Unuren District, Montgomery Road from 9433 District, Montgomery Road from 9433 north to Remington Avenue. Mount Nebo, William Henry Harrison Tomb,

Ohio 128.

#### Highland County

Hillaboro vicinity, Fort Hill, 18 miles southeast of Hillsboro on Ohio 41,

Pricetown vicinity, Workman Works, approx-imately 1.3 miles south of Pricetown.

Rainsboro vicinity, Barretts Mill, southeast of Rainsboro.

Rainsboro vicinity, Plum Run Mound, 1.8 miles northeast of Rainsboro on U.S. 50.

# Jackson County

Coalton vicinity, Leo Petroglyph, 4 miles northwest of Coalton off U.S. 35.

Jackson vicinity, Buckeye Furnace, 10 miles east of Jackson on Township Road 167, Milton Township.

### Jefferson County

Mount Pleasant, Friends Meetinghouse, near Ohio 150.

#### Knoz County

Mount Vernon, Pennsylvania Depot, South Main Street.

Mt. Vernon vicinity, McLaughlin Mound, 6.5 miles south of Mt. Vernon.

### Lake County

Fairport Harbor, Fairport Marine Museum, 129 Second Street.

Kirtland, Kirtland Temple, 9020 Chillicothe Road.

Mentor, Corning-White House, 8353 Mentor

Avenue.

Mentor, \*Garfield, James A., Home, Lawnfield, 1059 Mentor Avenue.

Painesville, Painesville City Hall, 7 Richmond Street.

## Licking County

Granville, The Buxton Inn, 313 East Broadway.

Granville vicinity, Alligator Effigy Mound, east of Granville off Ohio 16.

Brownsville vicinity, Flint Ridge, 1.5 miles north of Brownsville on County Route 668. Newark, \*Newark Earthworks, Mound Builders State Memorial.

#### Lorain County

Oberlin, \*Oberlin College, Tappan Square.

#### Lucas County

Maumee, Hull-Wolcott House, 1031 River Road.

Maumee vicinity, \*Fallen Timbers Battle-field, 2 miles west of Maumee on U.S. 24.

Toledo, Neukom, Albert, House, 301 Broadway.

Toledo, Old Central Post Office, 13th Street between Madison and Jefferson Avenues. Toledo, Philipps, Henry, House, 220 Columbia.

Toledo, Pythian Castle (Bleckner Music Company), 801 Jefferson Avenue. Toledo, St. Patrick's Catholic Church, 13th

Street and Avondale Avenue.

Toledo, Successful Sales Co. (Oliver House),

27 Broadway.

Toledo, Toledo City Market (city of Toledo Service Building), 237 South Eric Street.

Toledo, Toledo News-Bee Building, 604 Jackson Street.

Waterville, Columbian House, River and Farnsworth Roads.

Waterville vicinity, Interurban Bridge, 1 mile south of Waterville, across Maumee River,

# Mahoning County

Coitsville Township, \*McGuffey (William H.) Boyhood Home Site, McGuffey Road, near Ohio 616.

### Marion County

Marion, \*Harding, Warren G., Home, 380 Mount Vernon Avenue.

### Medina County

Medina, Medina County Courthouse, Liberty Street and Broadway, Public Square.

### Meigs County

Pomeroy vicinity, Buffington Island, 20 miles east of Pomeroy on Ohio 124, Lebanon Township.

### Mercer County

Fort Recovery Site, Fort Recovery on Ohio 49.

# Miami County

Lockington and vicinity, Lockington Locks Historical Area, T. 7 N., R. 6 E. of Washing-ton Township (Shelby County); T. 6 N., R. 6 E. of Washington Township (Miami County)

Piqua vicinity, Piqua Historical Area State Memorial (John Johnston Farm and Indian Agency), 1 mile north of Piqua.

# Montgomery County

Dayton, \*Dunbar, Paul Lawrence, House, 219 North Summit Street.

Dayton, Old Courthouse, northwest corner of Third and Main Streets.

Dayton, Victory Theater Building, 138 North Main Street.

Germantown, Germantown Covered Bridge, Center Street, over Little Twin Creek,

Kettering, Deeds Barn, Prugh Park.
Miamisburg vicinity, Miamisburg Mound,
south of Miamisburg on Mound Road.

### Morgan County

Stockport vicinity, Big Bottom, 1 mile south-east of Stockport on Ohio 266.

#### Ottawa County

Gibraltar Islands, \*Cooke, Jay, Home, Put-in-Bay, Lake Erie.

Marblehead, Marblehead Lighthouse, Ohio

Mineyahta-on-the-Bay, War of 1812 Battle Site, East Bay Shore Road, 1 mile west of the junction with T-142.

Put-in-Bay, South Bass Island, Perry's Vic-tory and International Peace Memorial National Monument.

#### Perry County

Gienford vicinity, Glenford Fort, approximately 0.75 mile south of Gienford.

#### Pike County

Piketon, Friendly Grove, Ohio 220 east of Piketon

#### Preble County

College Corner vicinity, Hueston Woods Park Mound, northeast of College Corner near Little Four Mile Creek.

Eaton vicinity, Fort St. Clair Site, 1 mile west of Eaton.

Eaton vicinity, Roberts Covered Bridge, 3 miles south of Eaton.

#### Richland County

Mansfield, Oak Hill Cottage, 310 Springmill Street.

#### Ross County

Bainbridge vicinity, Seip Earthworks, about 3 miles east of Bainbridge on U.S. 50.

Bourneville vicinity, Spruce Hill Works, east of Bourneville at Spruce Hill.

Chillicothe vicinity, Mound City Group National Monument, 4 miles north of Chillicothe on Ohio 104.

Chillicothe vicinity, Stitt, David, Mound, north of Chillicothe off Old Stone Road. Hopetown vicinity, \*Hopeton Earthworks, near Mound City Group National Monuments 112. ment on U.S. 23.

Scioto Township, Adena, Allen Avenue extended.

### Sandusky County

Fremont, \*Hayes, Rutherford B., Home (Spiegei Grove), Hayes and Buckland Avenues.

### Scioto County

West Portsmouth vicinity, Tremper Mound and Works, 3 miles north of West Portsmouth.

### Shelby County

Lockington Locks Historical Area (see Miami County)

Sidney, People's Federal Savings & Loan Association, Public Square, 101 East Court Street at Ohio Avenue.

# Stark County

Alliance, Glamorgan, 1025 South Union Ave-

Alliance, Mount Union College District. Canton, William McKinley Tomb, Seventh Street NW.

Massillion, Spring Hill, Wales Road NE.

### Summit County

Akron, Fort Island Works, approximately 600 feet west of the west end of Fort Island Drive.

Akron, Old Akron Post Office, 70 East Market Street.

Cuyahoga Falls, Chuckery Race, George Metropolitan Park.

Tallmadge, Tallmadge Town Square Historic District, Public Square.

# Trumbull County

Howland Corners vicinity, Seely, Dr. John W., House, 2245 Niles-Cortland Road.

Kinsman, Congressional Presbyterian Church, near Ohio 5-7.

Kinsman, Darrow, Clarence, Octagon House, Ohio 5 and 7.

Kinsman vicinity, Allen, Dr. Peter, House, Kinsman, West Williamsfield State Road north of the intersection of Ohio 87. North Bloomfield, Brownwood, Ohio 45.

Warren, Mahoning Avenue Historic District, 241-391 Mahoning Avenue NW.

#### Tuscarawas County

Bolivar vicinity, Fort Laurens Site, 0.5 mile south of Bolivar near Ohio 212.

Gnadenhutten vicinity, Gnadenhutten Mas-sacre Site, 1 mile south of Gnadenhutten. New Philadelphia, Schoenbrunn Site, U.S. 250.

Zoar, Zoar Historic District, bounded by Fifth Street on the north, Foltz Street on the east, First Street on the south, and by the rear property lines of those properties fronting on West Street on the west.

#### Warren County

Franklin vicinity, Hill-Kinder Mound, north-

east of Franklin off Deardoff Road. Lebanon, Glendower, U.S. 42. Lebanon vicinity, \*Fort Ancient, 7 miles southeast of Lebanon on Ohio 350, Fort Ancient State Memorial.

### Washington County

Marietta, Ohio Company Land Office, Campus Martius Museum, corner of Second and Washington Streets

Marietta, Putnam, Rufus, House, Campus Maritus Museum, corner of Second and Washington Streets.

Marietta, W. P. Snyder, Jr. (steamboat), on the Muskingum River at Sacra Via.

#### OKLAHOMA

#### Adair County

Stilwell vicinity, Golda's Mill, 12 miles northwest of Stilwell.

### Alfalfa County

Cleo Springs vicinity, Sod House, about 4 miles north of Cleo Springs.

### Atoka County

Atoka vicinity, Boggy Depot, 14 miles southwest of Atoka

Atoka vicinity, Middle Boggy Battle Site and Confederate Cemetery, approximately 1 mile north of Atoka

Limestone Gap vicinity, Leftore, Captain Charles, House, c. one-half mile north of Limestone Gap on U.S. 69.

Wapanucka vicinity, Old Faucett Well, ap-proximately 4 miles northeast of Wapanucka.

Wesley vicinity, Waddell's Station Site, approximately 3 miles southwest of Wesley.

### Blaine County

Canton vicinity, Cantonment, NW1/4 sec. 29, T. 19 N., R. 13 W.

Geary vicinity, Chisholm, Jesse, Grave Site, 8 miles northeast of Geary via unnumbered county roads.

### Bryan County

Achille vicinity, Bloomfield Academy Site, 2.5 miles south of Achille.

Bokehito vicinity, Armstrong Academy Site, approximately 3 miles northeast of Bokchito.

Colbert vicinity, Colbert, Colbert's Ferry, 3 miles

Durant vicinity, Carriage Point (Fisher's Sta-tion), 4 miles west of Durant.

Kenefic vicinity, Fort McCullock, approximately 2 miles southwest of Kenefic. Kenefick vicinity, Nail's Station, 2 miles

southwest of Kenefick. Nida vicinity, \*Fort Washita, southwest of Nida on Oklahoma 199.

# Caddo County

Apache, Apache State Bank, southwest corner of Evans and Coblake.

Hinton vicinity, Rock Mary, c. 4 miles west of Hinton.

#### Canadian County

El Reno vicinity, Fort Reno, 3 miles west and 2 miles north of El Reno.

#### Cherokee County

Park Hill, Murrell Home (Hunter's Home), N1/2 sec. 22, T. 16 N., R. 22 E. Tahlequah, \*Cherokee National Capitol.

Fort Towson vicinity, Fort Towson, I mile northeast of Fort Towson. Swink vicinity, Chief's House, 1.5 miles northeast of Swink.

#### Cimarron County

Wheeless vicinity, \*Comp Nichols, 3 miles northeast of Wheeless on Ranch Road,

#### Wood County

Perrysburg, Old Wood County Jail, 240 West Indiana Avenue.

Perrysburg vicinity, \*Fort Meigs, 1.3 miles southwest of Perrysburg.

Interurban Bridge (also in Lucas County).

Upper Sandusky vicinity, Indian Mill, 3.5 miles northeast of Upper Sandusky on Crane Township Road.

#### Comanche County

Cache vicinity, Quanah Parker's Star House, Eagle Park.

Lawton vicinity, \*Fort Sill, north of Lawton.

## Garvin County

Davis vicinity, Initial Point, about 7.5 miles west of Davis on Garvin-Murray County line (also in Murray County)

Erin Springs, Erin Springs Mansion (Frank Murray Home), south of the Washita River.

### Delaware County

Splitlog Church, 9 miles Grove vicinity, Split northeast of Grove.

Siloam Springs vicinity, Hildebrand Mill, about 10 miles west of Siloam Springs.

# Ellis County

Arnett vicinity, Site of Town of Grand, c. 14 miles south of Arnett,

# Garvin County

Hoover vicinity, Site of Fort Arbuckle, c. 0.5 mile north of Hoover.

# Haskell County

Kinta vicinity, McCurtain, Green, House, NE%NE% sec. 35, T. 8 N., R. 20 E.

# Johnston County

Bromide vicinity, Wapanucka Academy Site, approximately 2 miles southeast of Bromide.

Emet vicinity, White House of the Chicka-saws, northwest of Emet.

Tishomingo, Chickasaw National Capitals, Capitol Avenue, between Eighth and Ninth Streets.

## Kay County

Newkirk vicinity, \*Deer Creek Site, 6 miles northeast of Newkirk.

# Kingfisher County

Kingfisher, Scay Mansion, corner of 11th Street and Zellers Avenue.

# Kiowa County

Lugert vicinity, Devil's Canyon, approxi-mately 3 miles southeast of Lake Altus

Mountain Park vicinity, Camp Radziminski, approximately 4 miles northwest of Mountain Park.

#### Latimer County

Higgins vicinity, Pusley's Station, approximately 2 miles southwest of Higgins.

Bed Oak vicinity, Edwards Store, approxi-mately 8 miles northeast of Red Oak, Red Oak vicinity, Holloway's Station, approx-imately 5 miles northeast of Red Oak.

Red Oak vicinity, McLaughlin Site, 6 miles southwest of Red Oak.

Wilburton vicinity, Riddle's Station Site, c. 3 miles east of Wilburton.

### Le Flore County

Hodgens vicinity, Conser, Peter, House, 3.5 miles west of Hodgens.
Shadypoint vicinity, Trahern's Station, approximately 9 miles west of Shadypoint. Spiro vicinity, Choctow Agency/Walker Sta-tion, approximately 1 mile northeast of

Spiro vicinity, Spiro Mound Group, NE¼ sec. 29, W½ of NW¼ sec. 28, T. 10 N., R. 26 E.

### Logan County

Guthrie, Carnegie Library, Oklahoma Avenue and Ash Street.

#### Love County

Marietta vicinity, Washington, Bill, Ranch House, about 4 miles southwest of Marietta.

#### McCurtain County

Millerton vicinity, \*Wheelock Academy, east of Millerton on U.S. 70.

Millerton vicinity, Wheelock Church, 2 miles northeast of Millerton.

#### McIntosh County

Rentiesville vicinity, Honey Springs Battle-field, north of Rentiesville (also in Muskogee County).

#### Mayes County

Mazie vicinity, Union Mission Site, about 5 miles northeast of Mazie.

Pensacola vicinity, Cabin Creek Battlefield, about 3 miles north of Pensacola near Cabin Creek.

## Murray County

Initial Point (see Garvin County).

### Muskogee County

Fort Gibson, \*Fort Gibson.

Honey Springs Battlefield (see McIntosh

Muskogee, Union Agency, Agency Hill in Honor Heights Parks. Muskogee vicinity, Fort Davis, 2.5 miles northeast of Muskogee.

# Oklahoma County

Edmond, Old North Tower, 400 East Hurd Street, Central State College campus. Jones vicinity, "Ringing the Wild Horse" Site, W1/2 sec. 17 and E1/2 sec. 18, T. 13 N., B. 1 Br.

Oklahoma City, Overholser House, 405 Northwest 15th Street.

# Okmulgee County

Okmulgee, \*Creek National Capitol. Okmulgee vicinity, Nuyaka Mission, approximately 11 miles west of Okmulgee.

# Payne County

Stillwater, Old Central, Oklahoma State Unitersity, Oklahoma State University campus. Yale, Thorpe, Jim, House, 704 East Boston

# Pittsburg County

McAlester vicinity, Perryville, approximately 4 miles south of McAlester.

# Pushmataha County

Tuskahoma vicinity, Tuskahoma, Choctare Council House, 2 miles north of Tuska-

#### Roger Mills County

Cheyenne vicinity, \*Washita Battlefield, northwest of Cheyenne on U.S. 283.

#### Rogers County

Oologah vicinity, Will Rogers Birthplace, about 4 miles northeast of Oologah.

#### Sequoyah County

Akins vicinity, \*Sequoyah's Cabin, Oklahoma 101, Sequoyah's Cabin State Park,

Optima vicinity, "Stamper Site, 2.5 miles south of Optima on the south bank of the North Canadian River.

#### Wagoner County

Tullahassee vicinity, Tullahassee Mission Site, northeast of Tullahassee.

### Washington County

Bartlesville, Nellie Johnstone No. 1, Johnstone Park.

### Washita County

Colony, Seger Indian Training School (Colony School), east edge of Colony.
Colony vicinity, \*McLemore Site, 4 miles southeast of Colony on Oklahoma 69.

### Woodward County

Fort Supply, Fort Supply Historic District, NE 1/4 sec. 9, T. 24 N., R. 22 W.

### OREGON Baker County

Sumpter, Sumpter Valley Gold Dredge, southwest of town near Cracker Creek.

### Benton County

Corvalis, Corvalis Arts Center (Episcopal Church of the Good Samaritan), 700 Southwest Madison Avenue. Philomath, Philomath College, Main Street.

# Clackamas County

Oregon City, McLoughlin House National Historic Site, McLoughlin Park, between Seventh and Eighth Streets.

### Clatsop County

Astoria, \*Elmore, Samuel, Cannery, on the waterfront at the foot of Flavel Street. Astoria, \*Fort Astoria, 15th and Exchange Streets.

Astoria vicinity, Fort Clatsop National Me-morial, 4.5 miles south of Astoria. Hammond, Fort Stevens, Fort Stevens State

Park.

#### Deschutes County

Bend, Pilot Butte Inn, 1121 Wall Street.

### Harney County

Burns vicinity, Pete French Round Barn, SE%, SE%, Sec. 16 T. 28 S., R. 33 E.

# Jackson County

Jacksonville, \*Jacksonville Historic District, Jacksonville, Orth, John, House, northwest corner of intersection of Main and Third Streets.

### Josephine County

Wolf Creek, Wolf Creek Tavern, on U.S. 99.

### Klamath County

Fort Klamath vicinity, Fort Klamath Site, approximately 1.25 miles southeast of Fort Klamath.

Worden, \*Lower Klamath National Wildlife Refuge (see Siskiyou County, Calif.).

## Lake County

Fort Rock vicinity, \*Fort Rock Cave, SW1/4 NW1/4 sec. 25, T. 25 S., R. 13 E.

#### Lane County

Eugene, Deady Hall, University of Oregon campus.

Eugene, Villard Hall, University of Oregon,

### Malheur County

Jordan Valley, Pelota Fronton, Bassett Street (U.S. 95).

Vale, Old Stone House, 283 South Main

#### Multnomah County

Portland, Brown, Captain John A., House, 525 Northwest 19th Avenue.

Portland, The Old Church (Calvary Presby-terian Church), 1422 SW, 11th Avenue.

#### Polk County

Willamina vicinity, Fort Yamhill Site, at the confluence of Cosper Creek and the South Fork of the Yamhill River.

#### Wasco County

The Dalles, Fort Dalles Surgeon's Quarters, 15th and Garrison Streets.

# PENNSYLVANIA

### Adams County

Gettysburg, Gettysburg National Military

Gettysburg, Pennsylvania Hall, Gettysburg College campus.

Gettysburg vicinity, Eisenhower National Historic Site, southwest edge of Gettysburg National Military Park.

### Allegheny County

Natrona Heights vicinity, Old Burtner Stone House, Burtner Road, northwest of Natrona Heights.

Pittsburgh, Allegheny Post Office (Old North Post Office), Allegheny Center.

Pittsburgh, \*Forks of the Ohio, Point Park. Pittsburgh, St. Stanislaus Kostka Roman Catholic Church, 21st and Smallman Streets.

### Beaver County

Ambridge, \*Old Economy, northwest of Pitts-

burgh on Pennsylvania 65.
Glasgow vicinity, \*The Egginning Point of the U.S. Public Land Survey (see Columbiana County, Ohio).

## Berks County

Birdsboro vicinity, Boone, Daniel, Homestead Site and Bertolet Cabin, approximately 2 miles north of Birdsboro.

Kutztown vicinity, Hottenstein Mansion, 2 miles east of Kutztown on U.S. 222.

Morgantown vicinity, Hopewell Village Na-tional Historic Site, 10 miles northeast of Morgantown Interchange, Pennsylvania Turnpike.

Pleasant Valley, Gruber Wagon Works, southeast of Mount Pleasant on Pennsylvania 183.

Reading, Pagoda, Duryea Drive and Skyline Boulevard.

Womelsdorf vicinity, \*Weiser, Conrad, House, 2 miles east of Womelsdorf, U.S. 422.

#### Blair County

Altoona vicinity, \*Horseshoe Curve, 5 miles west of Altoona on Pennsylvania 193.

Johnstown vicinity, Allegheny Portage Railroad National Historic Site, U.S. 22 (also

in Cambria County).

### Bucks County

Doylestown, Fonthill, East Court Street, at intersection of Pennsylvania 313.

Doylestown, Fountain House, State and Main

Doylestown, James-Lorah House, 132 North

Main Street. Doylestown, Mercer Museum, Pine and Ashland Streets.

Doylestown, Moravian Pottery and Tile Works, Court Street and Swamp Road (Pennsylvania 313)

Fallsington, Fallsington Historic District. Levittown, Pemberton, Phineas, House (Bol-

ton Mansion), Holly Drive. Morrisville, "Summerseat (Thomas Barclay House), Clymer Street and Morris Avenue Morrisville vicinity, Pennsbury Manor, on

Delaware River south of Bordentown Road. New Hope vicinity, Honey Hollow Watershed, 21/2 miles south of the Delaware River on Pennsylvania 263.

Philadelphia vicinity, \*Biddle, Nicholas, Es-tate (Andalusia), 1.4 miles north of Phila-

delphia on Pennsylvania 32.

Yardley vicinity, \*Washington Crossing State Park, between Yardley and New Hope, on the Delaware River (also in Mercer County, N.J.) .

#### Cambria County

Allegheny Portage Railroad National Historic Site (see Blair County).

Johnstown, Cambria Public Library Build-

ing, 304 Washington Street.

Johnstown vicinity, Johnstown Flood Na-tional Memorial, intersection of U.S. 219 and Pennsylvania 869.

#### Centre County

Curtin, Curtin Village (Eagle Ironworks), Route 14010.

### Chester County

Birmingham, Birmingham Friends Meetinghouse, 1245 Birmingham Road.

Chadds Ford vicinity, Brinton's Mill, 1.5 miles north of Chadds Ford on U.S. 100.

Chadds Ford vicinity, Harvey, William, House, northwest of Chadds Ford on Brinton's Bridge Road just north of U.S. 1. Chadds Ford vicinity, Oakdale, southwest of

Chadds Ford on Hillendale Road. Chadds Ford vicinity, Pennsbury Inn., on U.S. 1 at junction with Hickory Hill Road.

Chester Springs vicinity, Good News Buildings (Yellow Springs Spa), north of Chester Springs on Art School Road.

Hamorton vicinity, Barnes-Brinton House, east of Hamorton on U.S. 1.

Hamorton vicinity, Longwood Gardens District, on U.S. 1.

Kennet Square vicinity, \*Cedarcroft (Bayard Taylor House), north of Kennet Square. Marshallton, Bradford Friends Meetinghouse,

east side of Northbrook Road.

Marshallton, Marshall, Humphry, House, Strasburg Road (Pennsylvania 162) at the intersection of Northbrook Road.

Mendenhall, Peters, William, House, Hillen-

Norristown vicinity, \*Valley Forge, Valley Forge State Park (also in Montgomery County).

Valley Porge vicinity, Cressbrook Farm (Du-portail's Quarters), south of Valley Porge off U.S. 76.

Valley Forge vicinity, Harvard, David, House (Lee and Bradford Quarters), south of Valley Forge off U.S. 76.

West Chester, Chester County Courthouse, 10 North High Street.

West Chester, Collins Mansion, 633 Goshen Road

West Chester, First Presbyterian Church of West Chester, 130 West Miner Street. West Chester, National Bank of Chester

County, 17 North High Street.

West Chester, Strode's Mill (Etter's Mill), intersection of Pennsylvania 100-52 and County Route 15087.

West Chester vicinity, Orthodox Meeting-house, southwest of West Chester on Birmingham Road.

#### Clinton County

Lock Haven, Heisey House, 362 East Water

#### Cumberland County

Camp Hill, Peace Church, northwest corner of the intersection of S.R. 641 and St. John's Road.

Carlisle, \*Carlisle Indian School, east edge of Carliale on U.S. 11.

Carlisle, \*Old West, Dickinson College, Dickinson College campus.

#### Dauphin County

Harrisburg, Walnut Street Bridge, Walnut Street at Susquehanna River.

#### Delaware County

Ardmore, Pont Reading, 2713 Haverford Road. Broomall, Massey, Thomas, House, Lawrence Road, opposite Springhouse Road.

Battlefield. \*Brandywine Ford. Chadds Brandywine Battlefield Park.

Chadds Ford, Chadds Ford, intersection of U.S. 1 and Pennsylvania Route 100. Chadds Ford, Chadd House, Pennsylvania 100.

Chadds Pord, Gilpin Homestead, Harvey Road

Chadds Ford vicinity, Painter, William, Farm, 2 miles northeast of Chadds Ford on U.S. 1, Chester, Penn, William, Landing Site, Penn and Front Streets.

Chester, 1724 Chester Courthouse, Market Street below Fifth Street.

Concord Township, Isy Mills Historic District, corner of Ivy Mills and Pole Cat Roads. Concordville, Newlin, Nicholas, House, Con-

cord Road.

Dilworthtown vicinity, \*Brinton, William House, 1704 House, Oakland Road near junction of U.S. 202 and County Route 15199.

Essington, The Lazaretto, Wanamaker Avenue at Second Street

Essington, \*The Printzhof, Taylor Avenue and Second Street

Haverford, Federal School, Haverford-Darby Road.

Haverford, Nitre Hall, Karakung Drive.

Media vicinity, Old Rose Tree Tavern, junction of Rose Tree and Providence Roads north of Media

Prospect Park, Morton Homestead, 100 Lincoln Avenue.

Swarthmore. \*West, Benjamin, Birthplace, Swarthmore College campus.

Thornbury, Chester Creek Historic District. encompasses the flood plains and bluffs of the West Branch of Chester Creek.

Upland, Pusey, Caleb, House, 15 Race Street. Wallingford, Leiper, Thomas, Estate, Avondale Road.

#### Eric County

Erie, Cashier's House, 413 State Street. Erie, Old Customshouse, 409 State Street.

### Fayette County

Mount Braddock vicinity, Meason, Isaac, House (Dr. Christopher Gist Plantation), U.S. 119 North.

Point Marion vicinity, \*Gallatin, Albert, House, Friendship Hill, 3 miles north of Point Marion on Pennsylvania 166.

Uniontown vicinity, Fort Necessity National Battlefield, 11 miles east of Uniontown on U.S. 40

Uniontown vicinity, \*Searighta Tollhouse, National Road, west of Uniontown near U.S. 40.

### Franklin County

Chambersburg, Brown, John, House, 225 East King Street.

Chambersburg, Franklin County Jail, northwest corner of King and Second Streets.

Mercersburg, Lane House, 14 North Main Street.

#### Greene County

Jefferson, Hughes House, Hatfield Street.

#### Huntingdon County

Rockhill Furnace, \*East Broad Top Railroad, U.S. 522.

#### Juniata County

Missintown vicinity, Tuscarora Academy, & miles south of Missintown at the intersection of Routes 34005 and 34028.

#### Lackawanna County

Scranton, \*Powderly, Terence V., House, 614 North Main Street,

Tripp Family Homestead, 1011 Scranton, North Main Avenue.

#### Lancaster County

Brickerville, \*Stiegel-Coleman House, Penn-sylvania 501 and U.S. 322. Ephrata, \*Ephrata Clotster

Lancaster, \*Buchanan, James, House (Wheat-

land), 1120 Marietta Avenue Lancaster, Central Market, William Henry

Place. Lancaster, Ellicott, Andrew, House, 123 North

Prince Street Lancaster, \*Fulton Opera House, 12-14 North

Prince Street. Lancaster, Herr, Hans, House, 1851 Hans Herr

Drive.

Lancaster, Old City Hall, Penn Square.

Quarryville vicinity, \*Fulton, Robert, Birthplace, 8 miles south of Quarryville on U.S.

#### Lebanon County

Cornwall, \*Cornwall Iron Furnace, 5 miles south of Lebanon on U.S. 322. Schaefferstown, Brendle Farms, intersection

of Routes 501 and 897.

# Lehigh County

Allentown, Nonnemaker House (Thomas Memborier House), 301 South Lehigh (Thomas Street

Catasauqua, \*Taylor, George, House, Front Street.

### Luzerne County

Eckley, Eckley Historic District.

Forty Fort, Denison House, 35 Denison Street. Wilkes-Barre, Gathn, George, Hall (Reynolds House), 92 South River Street.

Wilkes-Barre, McClintock Hall, 44 South River Street.

Wilkes-Barre, Weiss Hall, South River Street.

# Lycoming County

Williamsport, Post Office, West Fourth Street between Government Place and West Street. Mercer County

Mercer vicinity, Johnston's Tavern, 6 miles south of Mercer on U.S. 19.

Monroe County East Stroudsburg vicinity, Zion Lutheran Church off River Road.

# Montgomery County

Audubon, Mill Grove, Pawling Road. Collegeville vicinity, Evansburg Historic Dis-trict, on U.S. 422, bounded by Cross Keys Road, Grange Avenue, Mill Road, and Ridge Pike.

Collegeville vicinity, Kuster Mill, on Skip-pack Creek at Mill Road and Water Street

Conshohocken, Mount Joy (Peter Legauz Mansion), North Lane and Hector Street, Evansburg vicinity, Skippack Bridge, east of Evansburg on Pennsylvania 422.

Fort Washington, Farmar Mill, north of Flourtown junction of U.S. 309 and Pennsylvania 73.

Fort Washington, Hope Lodge, 553 Bethlehem

Horsham vicinity, \*Graeme Park, Kelth Val-

Plymouth Meeting, Hovenden House, Barn, and Abolitton Hall, No. 1 East Germantown

Plymouth Meeting, Plymouth Friends Meetinghouse, corner of Germantown and Butler Pikes.

Plymouth Meeting, Plymouth Meeting Historic District, contained within a rectangle having the following coordinates: On the northwest latitude 40°06'24" N., longitude 76'17'03'' W.; on the northeast latitude 40'08'27'' N., longitude 75"15'54'' W.; on the southeast latitude 40°05'54" N., longitude 75°16'06" W.; on the southwest latitude 40°05'39" N., longitude 75°17'01" W. rappe, "Augustus Lutheran Church, Seventh Avenue East and Main Street.

'Valley Forge (see Chester County).

#### Northampton County

Bethlehem Historic District, Bethlehem. Subdistrict A.

Bethlehem, The Old Water Works, located in Historic Bethlehem Park.

Bethlehem, The Tannery, located in Historic Bethlehem Park.

## Northumberland County

Northumberland, \*Priestley, Joseph, House, Priestley Avenue.

## Philadelphia County

Philadelphia, \*Academy of Music, Broad and Locust Streets.

Philadelphia, \*American Philosophical Society Hall, Independence Square

Philadelphia, Arch Street Meetinghouse, 302-338 Arch Street. Philadelphia, Arch Street Presbyterian

Church, 1726-1732 Arch Street.

Philadelphia, The Athenacum of Philadelphis, 219 South Sixth Street.

Philadelphia, \*Bartram, John, House, 54th Street and Eastwick Avenue. Philadelphia, Beggarstown School, 6669 Ger-

mantown Avenue. Philadelphia, Billmeyer, Daniel, House, 6504

Germantown Avenue. Philadelphia, Billmeyer, Michael, House,

6505-6507 Germantown Avenue.

Philadelphia, \*Carpenters' Hall, 320 Chestnut Street

Philadelphia, Cathedral of Sts. Peter and

Paul, 18th Street and the Parkway.
Philadelphia Centennial National Bank, 3200 Market Street.

Philadelphia, Chamounix, West Fairmont Park, overlooking Schuylkill Falls. Philadelphia, \*Chew House, Germantown Avenue between Johnson and Cliveden

Philadelphia, \*Christ Church, Second Street

between Market and Filbert Streets. Philadelphia, The Cliffs, East Fairmount Park

near 33d Street,

Philadelphia, Clinton Street Historic Dis-frict, four blocks facing on Clinton Street bounded by ninth and 11th Streets, Pine and Spruce Streets.

Philadelphia, \*Coleman, William, (Woodjord). East Fairmount Park. William, Philadelphia, Conyngham-Hacker House,

5214 Germantown Avenue. Philadelphia, Deshler-Morris House, 5442

Germantown Avenue. Philadelphia, Drinker's Court, 236-238 De-

lancey Street. Philadelphia, \*Eakins, Thomas, House, 1729

Mount Vernon Place.

Philadelphia, \*Eastern State Penitentiary, 21st Street and Fairmount Avenue.

Philadelphia, "Elfreth's Alley Historic Dis-trict, between Second and Front Streets. Philadelphia, Fairmount Park, extends along both banks of the Schuylkill River and Wissahickon Creek, from the Art Museum at Spring Garden Street to Northwestern Avenue.

Philadelphia, First Unitarian Church, 2121 Chestnut Street.

Philadelphia, Forrest, Edwin, House, 1326 North Broad Street

Philadelphia, \*Fort Mifflin, Marina and Penrose Ferry Roads.

Philadelphia, Fort Mifflin Hospital, Marina and Penrose Ferry Roads.

Philadelphia, \*Founder's Hall, Girard Col-

lege, Corinthian and Girard Avenues.

Philadelphia, Frankford Arsenal, Tacony and Bridge Streets.

Philadelphia, Free Quaker Meetinghouse, southwest corner of Fifth and Arch

Philadelphia, Furness Library, 34th Street below Walnut Street.

Philadelphia, Germantown Academy and Headmasters' Houses, Schoolhouse Lane and Greene Street.

Philadelphia, \*Germantown Historic District, Germantown Avenue, between Windrim Avenue and Upsal Street.

Philadelphia, Gloria Dei (Oid Swedes') Church National Historic Site, Swanson Street, between Christian and Water

Philadelphia, Grumblethorpe, 5267 Germantown Avenue.

Philadelphia, Grumblethrope Tenant House,

5269 Germantown Avenue. hiladelphia, \*Hamilton, William, House, The Woodlands, 40th Street and Woodland Philadelphia, Avenue West.

Philadelphia, Hatfield House, Pairme Park, 33rd Street near Girard Avenue. Pairmount

Philadelphia, Head House Square, both sides of 400 block of South Second Street, Philadelphia, Hill-Physick House, 321 South

Fourth Street. Philadelphia, Howell House, 5218 German-

town Avenue.

Philadelphia, Independence National His-torical Park, bounded by Walnut, Sixth, torical Park, bounded by Walnut, Sixth, Chestnut, and Second Streets. Philadelphia, \*Institute of the Pennsylvania

Hospital, 111 North 49th Street. Philadelphia, Irish, Nathaniel, House, 704

South Front Street.

Philadelphia, Ivy Lodge, 29 East Penn Street. Philadelphia, Johnson House, 6306 Germantown Avenue.

Philadelphia, Kosciuszko House, 301 Pine

Philadelphia, \*Logan, James, Home, Stenton, 18th and Courtland Streets.
Philadelphia, \*MacPherson, John,
(Mount Pleasant), Fairmount Park.

Philadelphia, Masonic Temple, 1 North Broad Street

Philadelphia, Maxwell Ebeneezer, House, 200 West Tulpenhocken Street.

Philadelphia, Metropolitan Opera House, 858 North Broad Street,

Philadelphia, Mikveh Israel Cemetery, northwest corner of Spruce and Darien Streets. Philadelphia, The Monastery, Fairmount Park, Kitchen's Lane at Wissahickon Creek.

Philadelphia, Mother Bethel A.M.E. Church, 419 South Sixth Street.

Philadelphia, Music Fund Hall, 808 Locust Street

Philadelphia, \*New Market, South Second Street between Pine and Lombard Streets. Philadelphia, Old City Historic District, includes parts of Washington Square East and Franklin Square East Development preps.

Philadelphia, \*U.S.S. Olympia, Pler 40, at the foot of Chestnut Street.

Philadelphia, \*Peale, Charles Willso House, (Belfield), 2100 Clarkson Avenue.

Philadelphia, Pennsylvania Academy of the Fine Arts, southwest corner of Broad and Cherry Streets.

Philadelphia, \*The Pennsylvania Hospital, Eighth and Spruce Streets.

Philadelphia, Philadelphia College of Art (Asylum for the Deaf and Dumb), northwest corner of Broad and Pine Streets.

Philadelphia, Philadlephia Contributionship, 212 South Fourth Street.

Philadelphia, \*Poe, Edgar Allan, House, 530 North Seventh Street.

Philadelphia, The Randolph House, East Fairmount Park.

Philadelphia, Reading Terminal, 1115-1141

Market Street. Philadelphia, \*Reynolds-Morris House, 225

South Eighth Street. Philadelphia, St. Clement's Protestant Epis-

copal Church, southwest corner of 20th and Cherry Streets.

Philadelphia, St. George's Methodist Church, 324 New Street

Philadelphia, 702 South Front Street.

Philadelphia, Society Hill Historic District, bounded on the north by Walnut Street (both sides), on the south by Lombard Street, on the east by the pier line of the Delaware River, and on the west by Eighth Street (both sides).

Philadelphia, South Front Street Historic District, west side of South Front Street (700 to 712) between Bainbridge and Kenilworth Streets.

Philadelphia, Southwalk District, bounded by Delaware and Washington Avenues, Pitth, Lombard, Front, and Catherine

Philadelphia, \*Sully, Thomas, Residence, 530 Spruce Street.

Philadelphia, Twelfth Street Meetinghouse, 20 South 12th Street.

Philadelphia, U.S. Naval Home, Gray's Ferry Avenue and 24th Street.

Philadelphia, Upsala, 6430 Germantown Avenue.

Philadelphia, \*Walnut Street Theatre, Ninth and Walnut Streets.

Philadelphia, Wanamaker, John, House, 2032 Walnut Street.

Philadelphia, Widow Maloby's Tavern, 700 South Front Street.

Philadelphia, Woodland Terrace, 501-519, 500-520 Woodland Terrace.

Philadelphia, Wyck House, 6026 Germantown Avenue.

## Pike County

\*Delaware and Hudson Canal (see Orange

County, N.Y.). filford, \*Pinchot, Gifford, House, Grey Towers, west edge of Milford. Milford.

# Susquehanna County

Susquehanna, Eric Railroad Station.

# Union County

New Berlin, New Berlin Presbyterian Church (New Berlin Community Center), High and Vine Streets

New Berlin, Old Union County Courthouse, corner of Market and Vine Streets.

# Venango County

Titusville vicinity, \*Drake Oil Well, 3 miles southeast of Titusville on Pennsylvania 36, Drake Well Memorial Park.

# Wayne County

\*Delaware and Hudson Canal (see Orange County, N.Y.).

## Westmoreland County

Greensburg vicinity, Site of Old Hannastown, 4 miles northeast of Greensburg off U.S. 119.

Harrison City vicinity, \*Bushy Run Battlefield, 2 miles east of Harrison City on Pennsylvania 993.

# York County

Handver, Nace, George, House, 113-115 West Chestnut Street.

York, Billmeyer House, East Market Street. York, Cookes House, 438-440 Codorus Street. York, Gates, Horatio, House and Golden Plough Tavern, 157-159 West Market Street.

#### PUERTO RICO

#### San Juan

\*La Forteleza, San Juan Island, between San Juan Bay and Calle Recinto Oeste. San Juan National Historic Site.

San Juan, San Juan Historic District, northwestern triangle of the islet of San Juan.

#### RHODE ISLAND

#### Bristol County

Bristol, Bristol County Courthouse, High Street

Bristol, Bristol Customs House and Post Office, 420-448 Hope Street

Bristol, Church, Benjamin, House, 1014 Hope Street.

Bristol, Longfield (Charles Dana Gibson House), 1200 Hope Street. Bristol, Reynolds, Joseph, House, 956 Hope

Street.

Warren, Warren United Methodist Church (First Methodist Church), 27 Church Street.

#### Kent County

Anthony, Greene, General Nathanael, Homestead 40 Taft Street.

East Greenwich, Armory of the Kentish Guards, Armory and Pierce Streets.

East Greenwich, Kent County Courthouse, 127 Main Street.

East Greenwich, Varnum, General James Mitchell, House, 57 Pierce Street. East Greenwich, Witmarsh, Colonel Micah,

House (John Reynolds House), 294 Main Street.

Warwick, Arnold, John W., House, 11 Roger Williams Avenue

Warwick, Gaspee Point, off Namquid Drive. Warwick, Pontiac Mills, Knight Street, Pontisc.

Rhodes, Christoper, House, 25 Warwick, Post Road.

# Newport County

Jamestown, Fort Dumpling, Ocean Street. Middletown, Whitchall, Berkeley Avenue Newport, Baldwin, Charles H., House, Belle-

vue Avenue opposite Perry Street. Newport, Bell, Isaac, House, 70 Perry Street. Newport, Bellevue Avenue-Casino Historic District, 170-230 Bellevue Avenue.

Newport, The Breakers, Ochre Point Avenue. Newport, \*Brick Market, Thames Street and Washington Square.

Newport, Chateau-sur-Mer, Bellevue, Leroy, Lawrence, and Shepard Avenues

Newport, Clark, Sherman, House, 279 Thames

Newport, Clarke Street Meetinghouse (Second Congregational Church), Clarke Street. Newport, Cook, Clark, House, 285 Thames Street.

Cotton, Dr. Charles, House, 5 Newport,

Cotton's Court. Newport, Covell, William King, III, House, 72 Washington Street.

Newport, The Elms, Bellevue Avenue

Newport, Fort Adams State Park, Harrison Avenue.

Newport, Gale, Levi H., House, 89 Touro Street

Newport, Griswold, John, House, 76 Bellevue Avenue.

Newport, House, 295 Thames Street.

Newport, House, 319 Thames Street

Newport, "Hunter House, 54 Washington Street.

Industrial National Bank, 303 Newport, Thames Street.

Newport, \*King, Edward, House, Aquidneck Park, Spring Street.

Newport, Lucas-Johnston House, 40 Division

Newport, Luce Hall, U.S. Naval War College. Newport, Marble House, Bellevue Avenue.

Memorial Park Miantonomi Newport, bounded on the south by Admiral Kalb-fuss Road, on the west by Girard Avenue, on the north by property of the Newport Housing Authority, and on the east by Hillside Avenue.

Newport, Newport Artillery Company Armory, 23 Clarke Street.

Newport Casino, 194 Bellevue Newport, Avenue.

Newport, \*Newport Historic District, near but not including the waterfront within the 18th-century town limits.

Newport, \*Old Colony House (Old State-house), Washington Square.

Newport, Newport Steam Factory, 449 Thames Street

Newport, Perry Mill, 337 Thames Street.

\*Redwood Library, 50 Bellevue Newport, Avenue. Newport, Rogers, Joseph, House, 37 Touro

Street Newport, Sayer Building, 281-283 Thames

Street. Newport, \*Sherman, William Watts, House,

2 Shepard Avenue Newport, Shiloh Church (Trinity School-house), 25 School Street.

Newport, Stevens, Robert, House, 261-265 Thames Street.

Newport, Stiles, Egra, House, 14 Clarke Street. Newport, Tillinghast, Charles, House, 243-

245 Thames Street. Newport, Touro Synagogue National His-toric Site, 85 Touro Street.

\*Trinity Church, 141 Church Newport, Street.

Newport, United Congressional Church, Spring and Pelham Streets.

Newport, \*U.S. Naval War College, Coaster's Harbor Island.

Newport, \*Vernon House, 46 Clarke Street Newport, \*Wanton-Lyman-Hazard House, 17 Broadway

Newport, White Horse Tavern, 26 Marlborough Street.

Newport, Whitehorne, Samuel, House, 414 Thames Street.

## Providence County

Berkeley, Berkeley Mill Village. Bounded by properties on both sides of Martin Street and Mendon Road on the northeast and northwest, by the railroad on the southwest, and the cemetery on the southeast Central Falls, Jenks Park, adjoining 580 Broad Street.

Chepachet, Chepachet Village Historic Dis-trict, along both sides of Rhode Island 102-U.S. 44 north from the intersection of U.S. 44 and Rhode Island 102 to the intersection of Rhode Island 100 and 102-U.S. 44; included are properties on both sides of Dorr Drive, Douglas Hook Road, Point Lane, and Oil Mine Lane.

156 Scituate Cranston, Joy Homestead, Avenue.

Cranston, Sprague, Governor William, Mansion, 1351 Cranston Street,

East Providence, Walker, Philip, House, 432 Massasolt Avenue.

Forestdale, Forestdale Mill Village Historic District, running east and west along Main

Street, northerly upon Maple Avenue. Foster, Dorrance, Captain George, House, Jencks Road.

Glocester, Glocester Town Pound, Pound Road and Chopmist Hill Road.

\*Arnold, Eleazer, House, Great Road (Rhode Island 123)

Lincoln, Arnold, Israel, House, Great Road. Lincoln, Blackstone Canal (Paul Ronci Memorial Park), from Front Street north to Ashton Dam.

Pawtucket, \*Old Slater Mill, Roosevelt Avenue.

Pawtucket, Trinity Church, 50 Main Street. Providence, The Arcade, 130 Westminster Street and 65 Weybosset Street.

Providence, Arnold-Palmer House, 33 Chestnut Street.

Congregational Beneficent Providence, Church, 300 Weybosset Street.

Providence, Brackett, Charles, House, 45 Prospect Street.

Providence, Brick School House, 24 Meeting Street.

Providence, \*Brown, John, House, 52 Power

Providence, \*College Hill Historic District, bounded on the north by Olney Street, on the south by Cohan Boulevard, on the east by Hope Street, and on the west by the Providence, and Moshassuck rivers.

Providence, Congdon Street Baptist Church, 17 Congdon Street.

Providence, \*Corliss-Carrington House, 66 William Street,

Providence, Customs House, 24 Weybosset Street

Providence, Dexter, Edward, House, 72 Waterman Street.

Providence, Elizabeth Building, 100 North Main Street.

Providence, Federal Building, Kennedy Plaza. \*First Baptist Meetinghouse. Providence. North Main Street between Thomas and Waterman Streets,

Providence, Grace Church, 175 Mathewson Street.

Providence, Haile, Joseph, House (Gardner House, 106 George Street

Providence, Hopkins, Gove House, 15 Hopkins Street. Governor Stephen,

\*Ives, Thomas P., House, 66 Providence, Power Street. Providence, Lippitt, Governor Henry, House,

199 Hope Street. Providence, Market House, Market Square.

Providence, Martin Hall, Eaton Street.
Providence, Moshassuck Square (American Screw Co. Factories), Stevens Street.

Providence, Pawtucket, Central Falls, Lincoln vicinity, Blackstone Canal, extends from Front Street Bridge, Lincoln, Steeple and Promenade Stre Streets, Providence.

Providence, Pearce, Nathaniel, House, 305 Brook Street.

Providence, Roger Williams National Memorial, Old Town. Joseph and William,

Providence, Russell, House, 118 North Main Street. Providence, Sixth District Courthouse, 150

Benefit Street. Providence, State Arsenal, 176 Benefit Street.

Providence, Statehouse, 90 Smith Street. Repertory Trinity Square Providence. Theater (Majestic Theater), 201 Washington Street

Providence, \*University Hall, Brown University, Brown University campus. Providence, Woods-Gerry House, 62 Prospect

Street.

Smithfield, Allenville Mill, 5 Esmond Street.

# Washington County

Charlestown, Fort Ninigret, Fort Neck Road. Charlestown, Indian Burial Ground, Narrow Lane.

Narragansett, The Towers, Ocean Road.

Saunderstown, \*Stuart, Gilbert, Birthplace, Gilbert Stuart Road.

Westerly, Babcock-Smith House, 124 Granite Street.

Westerly, U.S. Post Office, High and Broad Streets.

Wickford, St. Paul's Church, 76 Main Street, Shaw, Dr. Wickford (North Kingstown), William G., House, 41 Brown Street.

Wickford vicinity, Smith's Castle, north of Wickford on the Post Road.

#### SOUTH CAROLINA

#### Abbeville County

Abbeville, Town of Abbeville Historic District. Abbeville, Abbeville Opera House, Court Square,

Abbeville, Burt, Armistead, House, 306 North Main Street.

Abbeville, Trinity Episcopal Church and Cemetery, Church Street.

#### Allendale County

Allendale vicinity, Red Bluff Flint Quarries, 13 miles southwest of Allendale, off U.S.

Johnson's Landing vicinity, Lawton Mounds, 0.75 mile south of Johnson's Landing off South Carolina 73.

# Anderson County

Anderson, Anderson Historic District, blocks in the city of Anderson, bounded by Hampton, Main, Pranklin, McDuffie, Ben-son, and Pant Streets.

Anderson, Johnson-Morris Cottage, 220 East Morris Street.

Pendleton, Pendleton Historic District, the district is enclosed by a rectangle, the coordinates of which are on the northwest corner latitude 34°40' N., longitude 82°-50'34.5" W.; on the northeast corner latibude 34°40' N., longitude 82°45'54'' W.; on the southeast corner latitude 34°38'15'' N., longitude 82°45'54'' W.; and on the southwest latitude 34°38'15'' N., longitude 82°50'34.5" W.

Pendleton vicinity, Ashtabula, 1.25 miles northeast of Pendleton on S.C. 88,

Pendleton vicinity, Woodburn, end of Wood-burn Road, 1.5 miles west of Pendleton.

# Bamberg County

Bamberg vicinity, \*Woodlands (William Gilmore Simms Estate), on Highway 78, 3 miles south of Bamberg.

Ehrhardt vicinity, Rivers Bridge State Park, 6 miles southwest of Ehrhardt via South Carolina 641 and 36.

# Barnwell County

Barnwell, Church of the Holy Apostles (Episcopal), 1706 Hagood Avenue. Barnwell, Old Presbyterian Church, 1905

Academy Street.

# Beaufort County

Beaufort, The Anchorage, 1103 Bay Street.
Beaufort, Barnwell, William, House, 800
Prince Street.

Beaufort, Barnwell-Gough House, 705 Washington Street.

Beaufort, Beaufort Historic District, bounded on the north by Boundary Street, on the west by Hamar and Bladen Streets, and on the south and east by the Beaufort River.

Beaufort, Cuthbert, John A., House, 1203 Bay

Beaufort, Tabby Manse (Thomas Fuller House), 1211 Bay Street,

Beaufort, Verdier, John Mark, House, 801 Bay Street.

Beaufort vicinity, Hunting Island State Park Lighthouse, 17 miles south-southeast of Beaufort via U.S. 21.

Gardens Corner vicinity, Sheldon Church Ruins, northwest of Gardens Corner on U.S. 21.

Hilionhead vicinity, Skull Orcek (Hilton Head), north of Hiltonhead off Hickory Bluff-Mount Calvary Church Road, Laurel Bay vicinity, Chester Field Site, south of Laurel Bay on Port Royal Island.

# Berkeley County

Cainhoy vicinity, The White Church (St. Thomas Episcopal Church), approximately 2 miles north of Cainhoy on County High-

Goose Creek, \*St. James' Goose Creek. Huger, \*Pomption Hill Chapel, 0.5 mile southwest of the intersection of South Carolina 41 and 402.

Huger vicinity, \*Middleburg Plantation, c. 2 miles southwest of Huger, on the East Branch of the Cooper River

Moncks Corner, Strawberry Chapel and Site of Town of Childsburg, southeast of Moncks Corner on South Carolina 402.

Moncks Corner vicinity, \*Mulberry, off U.S. 52 on the Cooper River

of Mount Holly. Mount Holly vicinity, Medicay, 2.1 miles east

Stephen's Episcopal Church, on South Carolina 45.

#### Calhoun County

Fort Motte, Fort Motte Battle Site, 2.3 miles northeast of Fort Motte on County Route

#### Charleston County

Awendaw vicinity, Sewee Mound (The Old Fort), 2.8 miles south of Awendaw. Charleston, \*Aiken, William, House and As-

sociated Railroad Structures, 456 King Street.

Charleston, Blake Tenements, 2-4 Courthouse Square.

Charleston, Branford-Horry House, 59 Meeting Street.

Charleston, \*Brewton, Miles, House, 27 King

Charleston, \*Brewton, Robert, House, 71 Church Street.

Charleston, \*Charleston Historic District (extended), the total area corresponds to the Old and Historic District delineated in the zoning ordinance of the city of Charleston, ratified on August 16, 1966.

Charleston, Citizens and Southern National Bank of South Carolina, 50 Broad Street. Charleston, \*College of Charleston, Glebe, George, St. Philip and Green Streets.

Charleston, The Exchange and Provost, East Bay and Broad Streets.

Charleston, Fireproof Building, 100 Meeting Street. Charleston, Fort Sumter National Monu-

ment, Charleston harbor. Charleston, \*Gibbs, William, House, 64 South

Battery. Charleston, \*Heyward, DuBois, House, 76 Church Street.

Charleston, \*Heyward-Washington House, 87 Church Street

Charleston, McCrady's Tavern and Long Room, 153 East Bay Street

Charleston, \*Mills, Clark, Studio, 51 Broad Street.

Charleston, Powder Magazine, 79 Cumberland Street. Charleston, Rose, Thomas, House, 57-59

Church Street. Charleston, Russell, Nathaniel, House, 51

Meeting Street.

Charleston, \*Rutledge, Edward, House (Car-ter-May House), 117 Broad Street. Charleston, \*St. Michael's Episcopal Church,

80 Meeting Street. Charleston, Simmons-Edwards House, 12-14

Legare Street. Charleston, Site of Old Charles Towne, Albe-

marle Point.

Charleston, South Carolina State Arsenal (Old Citadel), 2 Tobacco Street (Marion Square).

Charleston, Stuart, Colonel John, House, 104-106 Tradd Street.

Charleston, Sword Gates House, 32 Legare Street, 111 Tradd Street.

Charleston harbor, Castle Pinckney, on Shute's Folly Island.

Charleston vicinity, \*Drayton, John, House, Drayton Hall, 12 miles west of Charleston off South Carolina 61.

Charleston vicinity, Fenwick Hall, on John's Island approximately 10 miles south of Charleston.

Charleston vicinity, Fort Johnson/Powder Magazine, approximately 3 miles southeast of Charleston.

Charleston vicinity, Magnolia Gardens, 10 miles northwest of Charleston on South Carolina 61.

Edisto Island, \* Brick House Ruin.

Edisto Island vicinity, Edisto Island Presby-terian Church, 1.9 miles north of Edisto Island on South Carolina 174.

Edisto Island vicinity, Old House Plantation, northeast of Edisto Island via South Carolina 174, County Route 768, and unnumbered road.

Edisto Island vicinity, Middleton's Planta-tion, 3.5 miles north of Edisto Island, then south 2 miles via unnumbered road.

Edisto Island vicinity, The Presbyterian Manse, northwest of Edisto Island via South Carolina 174 and unnumbered road.

Edisto Island vicinity, Scabrook, William, House, north of Edisto Island via South Carolina 174 and County Routes 968 and

Edisto Island vicinity, Trinity Episcopal Church, about 1.2 miles north of Edisto

Island on South Carolina 174.

Georgetown vicinity, \* St. James' Church, 17 miles south of Georgetown, near the Santee River.

McClellanville vicinity, \* Hampton Planta-tion, 8 miles north of McClellanville. Mount Pleasant, Old Courthouse, 311 King

Mount Pleasant vicinity, Auld Mound, north-east of Mount Pleasant, 1.2 miles southeast of U.S. 17.

Mount Pleasant vicinity, Buzzard's Island Site, northeast of Mount Pleasant, 1.3 miles

south of U.S. 17.

Mount Pleasant vicinity, Christ Episcopal Church, 4.6 miles northeast of Mount Pleasant on U.S. 17.

Rockville, Village of Rockville Historic Height.

Rockville vicinity, Fig Island Site, 2 miles southwest of Rockville on Edisto Island on the north bank of Ocella Creek.

Rockville vicinity, Hanckel Mound, 2 miles northwest of Rockville on Wadmalaw Island.

Rockville vicinity, Horse Island, 1 mile south of Rockville on Seabrook Island.

# Cherokee County

Chesnee vicinity, Cowpens National Battle-field, 2 miles east of Chesnee at junction of South Carolina 11 and South Carolina 110

## Chester County

Chester, City of Chester Historic District. Chester vicinity, Catholic Presbyterian Church, 14 miles southeast of Chester on South Carolina 97 and County Route 355.

Chester vicinity, Lewis Inn, 6.5 miles northeast of Chester on South Carolina 72, then 0.5 mile west on South Carolina 909.

Chester vicinity, McCollum Mound (Turkey Greek Mound and Village), 14 miles northwest of Chester off S.C. 9.

Richburg vicinity, Elliott House, 0.3 mile north of Richburg on South Carolina 901, then 1 mile on County Route 136.

Rowell, Landsford Canal, off U.S. 21, a 2-mile section parallel to the Catawba River.

# Chesterfield County

Cheraw, St. David's Episcopal Church and Cemetery, Church Street.

# Clarendon County

Summerton vicinity, Santee Indian Mound, south of Summerton off U.S. 301.

#### Colleton County

Jacksonboro vicinity, Pon Pon Chapel, on Parker's Ferry Road, 1 mile from South Carolina 64.

Walterboro, Colleton County Courthouse, corner of Hampton and Jeffries Streets. Walterboro, Old Colleton County Jail, Jeffries

Boulevard.

Boulevard.

Society

Alterboro, Walterboro Library Society Walterboro, Building, 801 Wichman Street.

#### Darlington County

Hartsville vicinity, \*Coker Experimental Farms, west of Hartsville on South Caro-

Hartsville vicinity, Kelley, Jacob, House, 3 miles west of Hartsville, Route 2, South Carolina S-16-12.

#### Dillon County

Dillon, Dillon, James W., House, 1302 West Main Street.

Latta vicinity, Early Cotton Press, 0.5 mile west of junction of S.C. 917 and 38.

#### Dorchester County

Summerville vicinity, \*Middleton Place, 10 miles southeast of Summerville on South Carolina 61.

Summerville vicinity, Old Dorchester, Dor-chester State Park, including the ruins of the village and fort of Dorchester and St. George's Church, on the Ashley River near the mouth of Dorchester Creek.

# Edgefield County

Edgefield, Edgefield Historic District.

Edgefield vicinity, Blocker House, about miles northwest of Edgefield on U.S. 25. Edgefield vicinity, Cedar Grove, 5 miles

northwest of Edgefield on U.S. 25. Edgefield vicinity, Horn Creek Baptist Church, south of Edgefield via Routes 34,

133, and a dirt road.

North Augusta vicinity, Big Stevens Creek Baptist Church, about 8 miles northwest North Augusta on South Carolina 230.

# Fairfield County

Jenkinsville vicinity, Ebenezer Associate Re-formed Presbyterian Church (Old Brick Church), 4.3 miles north of Jenkinsville on South Carolina 213.

Jenkinsville vicinity, Little River Baptist Church, 3.8 miles north of Jenkinsville on

S.C. 213.

Longtown vicinity, Blink Bonnie (Robertson Place), 10 miles northeast of Ridgeway.

Monticello vicinity, Davis Plantation, 0.25 mile south of Monticello on South Carolina 915

Ridgeway, Century House (Brick House), South Carolina 34, 1 block west of Main

Ridgeway vicinity, St. Stephen's Episcopal Church, about 1 mile northeast of Ridge-way on County Route 106. Ridgeway vicinity, Valencia, about 2 miles northwest of Ridgeway on County Route

Winnsboro, Ketchin Building, 231 South Con-

gress Street

Winnsboro, Rural Point (Robertson House), Old Camden Road.

Winnsboro, Winnsboro Historic District, bounded on the west by Garden Street; on the south by Buchanan Street, Fairfield Country Club, and Moultrie Street; on the east by Congress Street, Zion Street, Walnut Street, and Gooding Street; and on the north by a line running from Roosevelt Street to Woodland Terrace.

# Georgetown County

Georgetown, City of Georgetown Historic District, the Old City of Georgetown, bounded on the south by the Sampit River; on the west by Wood Street; on the north by U.S. 17; and on the east by Meeting Street.

Georgetown, Georgetown County Rice Mu-seum, Old Market Building, Front and Screven Streets.

Georgetown, Prince George Winyah Church (Episcopal) and Cemetery, corner of Broad and Highmarket Streets.

Georgetown vicinity, \*Hopsewee (Thomas Lynch House), 12 miles south of Georgetown on U.S. 17.

Pawleys Island, Pawleys Island Historic District, bounded on the north by Williamson House property line, on the south by Prevost House property line, on the east by the Atlantic Ocean, and on the west by Marshlands.

#### Greenville County

Conestee, McBee Methodist Church, Main Street

Greenville, Christ Church (Episcopal) and Churchyard, 10 North Church Street. Greenville, Earle Town House, 107 James

Greenville, Greenville City Hall, Northwest corner of Main and Broad Streets. Greenville, Whitehall, 310 West Earle Street. Tigerville vicinity, Poinsett Bridge, about 4

miles north of Tigerville on County Route

#### Greenwood County

Cokesbury and vicinity, Old Cokesbury Historic District and Masonic Female College Conference School, bounded on the north-east by South Carolina 398; on the southeast by a straight line intersecting South Carolina 97 at the junction of South Carolina 254; on the south by South Carolina 97; bounded on the southwest by South Carolina 163 and a straight line running northwest to South Carolina 185; on the northwest by South Carolina 180; and on the north by a straight line running east from the intersection of South Carolina 180 and U.S. 178 to the intersection of South Carolina 95 and 398.

Ninety Six vicinity, Old Ninety Six and Star Fort, 2 miles south of Ninety Six between South Carolina 248 and 27.

# Horry County

Conway, Old Horry County Courthouse and Jail, Main Street.

# Jasper County

Gillisonville, Gillisonville Baptist Church, U.S. 278.

Robertville, Robertville Baptist Church, intersection of U.S. 321 and County Route 26.

# Kershaw County

Camden, City of Camden Historic District, bounded on the south by the city limits, on the east and west by the Southern Railroad right-of-way, and on the north by Dicey Creek Road.

Camden, Fort Camden, southern area of Camden, De Kalb Township.
Camden vicinity, Adamson Mounds Site, c. 2 miles west of Camden, along the left bank of Mound Creek

Camden vicinity, \*Camden Battlefield, 5 miles north of Camden on U.S. 521 and 601.

Camden vicinity, McDowell Sits (Chestnut Mounds), 2.5 miles south of Camden, surrounding the mouth of Big Pine Creek on the Wateree River.

## Lancaster County

Lancaster, Lancaster County Courthouse, 104 North Main Street.

Lancaster, Lancaster County Jail, 208 West Gay Street.

# Laurens County

Laurens, Laurens County Courthouse, Laurens Courthouse Square.

## Lexington County

Lexington, Fox House (Classical and Theological Seminary of the Evangelical Lu-

theran Synod of South Carolina and Adjacent States), 232 Fox Street.

#### Marlboro County

Wallace vicinity, Pegues Place, 6 miles north of Wallace, just off U.S. 1 on County Route

#### McCormick County

Parksville vicinity, Price's Mill, 2 miles east of Parksville on Steven's Creek

Willington vicinity, De La Howe State School, 3 miles southeast of Willington on South Carolina 81.

#### Marlboro County

Bennettsville, Jennings-Brown House, 121 South Marlboro Street.

#### Newberry County

Newberry, Newberry Opera House, Boyce and Nance Streets.

Newberry, Old Courthouse, Newberry, 1207 Caldwell Street.

#### Ocones County

Seneca vicinity, Alexander-Hill House, approximately 10 miles north of Seneca of Route 183.

Walhalla vicinity, Oconee Station and Richards House, 11 miles north of Walhalla via South Carolina 11 and County Route 95. Walhalla vicinity, Stumphouse Tunnel Com-plex, 5 miles north of Walhalla via South

Carolina 28 and Route 226.

Westminster vicinity, Prather's Bridge, over Tugaloo River, 10 miles southwest of West-minster via U.S. 124, then 1 mile northwest on County Route 68, then 0.25 mile west on county Route 160.

# Orangeburg County

Eutawville vicinity, Eutaw Springs Battle-ground Park, 2 miles east of Eutawville on South Carolina 6 and 45.

## Pickens County

\*Calhoun, John C., House, Fort Clemson, Hill, Clemson University campus.

Clemson, St. Julien-Ravenel House (Hanover House), Clemson University campus.
Pendleton vicinity, Old Stone Church and
Cemetery, off U.S. 76, 1.5 miles north of
Pendleton at the intersection of County

Pickens vicinity, Hagood Mill, 3. northwest of Pickens on U.S. 178.

# Richland County

Columbia, Arsenal Hill (Palmetto Ironworks and Armory), 1800 Lincoln Street. Columbia, Caldwell - Hampton - Boylston

House, 829 Richland Street.

Columbia, Chestnut Cottage, 1718 Hampton Street.

Columbia Historic District 1 Columbia. bounded on the south by Laurel Street; on the west by a line midway between Gadsden and Wayne Streets and a line midway between Gadsden and Lincoln Streets; on the north by a line two-thirds of the distance north of Calhoun Street between Calhoun and Elmwood Avenue; and on the east by a line midway between Assembly and Park Streets and by Park Street.

Columbia, Columbia Historic District II. bounded on the south by Taylor Street and a line midway between Taylor and Bianding Streets; on the west by a line between Marion and Sumter Streets; on the north by Richland Street and a line between Richland and Calhoun Streets; and on the east by Bull Street, then through the block between Barnwell and Henderson,

by Pickens, and by Henderson. Columbia, DeBruhl-Marshall House, 1401 Laurel Street.

Columbia, First Baptist Church, 1306 Hampton Street.

Marion Street

Columbia, Hall, Ainsley, House, 1616 Blanding Street.

Columbia, Hampton-Preston House, 1615 Blanding Street. Columbia, Horry-Guignard House, 1527 Sen-

ate Street.

Columbia, The Lace House, 803 Richland Street.

Columbia, Lorick-Baker House, 1727 Hampton Street

Columbia, Mills Building, South Carolina State Hospital, 2100 Bull Street.

Columbia, Old Campus District, University of South Carolina, bounded on the west by Sumter Street, on the south, east, and north by buildings not included in the old campus quadrangle.

Columbia, Picriccorn House (Hale-Elmore-Scibels House), 1601 Richland Street. Columbia, South Carolina Governor's Man-

tion, 800 Richland Street.

South Carolina Statehouse, Columbia. bounded on the north by Main Street, on the west by Assembly Street, on the south by Senate Street, and on the east by Sumter Street.

Columbia, Supreme Court of South Carolina Building, northwest corner of Gervals and Sumter Streets.

Columbia, Sylvan Building (Central National Benk), 1500 Main Street.

Columbia, Trinity Episcopal Church, 1100 Sumter Street.

Columbia, Washington Street United Methodist Church, 1401 Washington Street.

Columbia, Wilson, Thomas Woodrow, Boy-hood Home, 1705 Hampton Street. Columbia vicinity, Millwood, Garner's Ferry

Eastover vicinity, Kensington Plantation House, 8 miles east of Eastover near Farm Road 764.

#### Saluda County

Saluda vicinity, Saluda Old Town Site, 10 miles north of Saluda on Route 54.

# Spartanburg County

Glenn Springs vicinity, Camp Hill (Smith House), 2 miles south of Glenn Springs on South Carolina 215.

Moore vicinity, Price's Post Office, function of County Routes 86, 199, and 200.
Spartanburg, Evins-Bivings House (Dr.

James Bivings House), 563 North Church Street.

Spartanburg, Foster's Tovern, 191 Cedar Spring Road.

Spartanburg, Scay, Jammie, House, Darby Road off Crescent Avenue, within the city

Spartanburg vicinity, Walnut Grove Planta-tion, 8 miles southeast of Spartanburg, c. 1 mile east of the intersection of U.S. 221 and Interstate 26.

# Sumter County

Pinewood vicinity, Milford Plantation, 2 miles west of Pinewood on South Carolina

Stateburg vicinity, The Borough House Plantetion, Stateburg, and vicinity.

Sumter vicinity, Stateburg Historic District, within a rectangle bounded by the following coordinates: On the northwest, latitude 33°59'37.6" N., longitude 80°32'30' the northeast, Intitude 33°59'37.6" N., longitude 80°29'214" W.; on the south-east, latitude 33°56'42.9" N., longitude 80°29'214" W.; and on the southwest, latitude 33'56'42.9" N., longitude 80°32'30"

## Union County

No. 39-Pt. II-7

Cross Keys vicinity, Padgett's Creek Baptist Church, 2 miles east of Cross Keys.
Union, Herndon Terrace, North Pinckney
Street at the corner of Catherine Street.

Columbia, First Presbyterian Church, 1324 Union vicinity, Cross Reys House, 12 miles southwest of Union on South Carolina 49. Union vicinity, Pinckneyville, 13 miles north-

NOTICES

east of Union on South Carolina 13. Union vicinity, Rose Hill, 9 miles south-southwest of Union on County Route 16.

#### Williamsburg County

Kingstree, Thorntree (Witherspoon House), Fluitt-Nelson Memorial Park.

Bethany vicinity, Kings Mountain National Military Park, northwest of Bethany on South Carolina 161.

McConnellsville vicinity, Brattonsville His-torio District, east of McConnellsville on County Route 165, 2 miles south of the intersection with South Carolina 322. Rock Hill, The White House, 258 East White

## SOUTH DAKOTA

# Buffalo County

Chamberlain vicinity, \*Crow Creek Site, 15 miles north of Chamberlain on the east side of the Missouri River near South Dakota 47.

Fort Thompson vicinity, \*Fort Thompson Mounds, near Fort Thompson on South Dakota 50, Crow Creek Indian Reservation.

#### Clay County

Vermillion, Austin-Whittemore Museum, 15 Austin Avenue.

#### Custer County

Custer, Custer County Courthouse, 411 Mt. Rushmore Road.

#### Davidson County

Mitchell, \*Mitchell Site, municipal golf course.

#### Dewey County

Mobridge vicinity, \*Molstad Village, 18 miles south of Mobridge, overlooking the Oahe Reservoir.

# Hanson County

Bloom vicinity, \*Bloom Site, east of Bloom on the James River.

## Hughes County

Pierre vicinity, \*Arzberger Site, 7.5 miles east of Pierre on the Missouri River.

# Lawrence County

Deadwood, \*Deadwood Historic District,

# Lincoln County

\*Blood Run Site (see Lyon County, Iowa). Lyman County

# Lower Brule vicinity, \*Langdeau Site, north of Lower Brule on South Dakota 47W.

# Pennington County

Keystone vicinity, Mount Rushmore National Memorial, 3 miles west of Keystone off U.S. 16A.

# Shannon County

Batesland vicinity, \*Wounded Knee Battlefield, 11 miles west of Batesland, Pine Ridge Indian Reservation.

# TENNESSEE

# Anderson County

Oak Ridge, \*X-19 Reactor, Oak Ridge National Laboratory.

# Bedford County

Wartrace vicinity, Martin House, 7 miles northeast of Wartrace off Tennessee 64.

# Blount County

Maryville vicinity, Sam Houston School-house, northeast of Maryville on Tennessee 8.

#### Bradley County

Cleveland vicinity, Red Clay Council Ground, 13 miles south of Cleveland.

Elizabethton, Carter, John and Landon, House (The Mansion), East Broad Street. Elizabethton vicinity, \*Sycamore Shoals, 2 miles west of Elizabethton on the Watauga River.

#### Cheatham County

Kingston Springs vicinity, Mound Bottom,

east of Kingston Springs on Route 2. Kingston Springs vicinity, Narrows of the Harpeth, north of Kingston Springs on Route 2.

#### Claiborne County

Cumberland Gap National Historical Park (see Bell County, Ky.). Tazewell, Parkey House, Main Street.

#### Davidson County

Donelson, Two Rivers (David H. McGavock House), McGavock Pike.

Hermitage, Tulip Grove, Lebanon Road. Nashville, Belgir, 2250 Lebanon Road.

Nashville, Belmont, Belmont Boulevard. Nashville, Federal Office Building (Customs

House), Broadway. Nashville, First Presbyterian Church (Down-

town Presbyterian Church), 154 Fifth Ave-

Nashville, Gymnasium, Vanderbilt Univer-sity, southwest corner of West End and 23d Avenues.

Nashville, Holy Trinity Church, 615 South Sixth Avenue.

Nashville, J. S. Reeves and Co. Building, 208-210 Public Square. Nashville, Jubilee Hall, Fisk University, 17th

Avenue North. Nashville, Nashville Children's Museum (Lindsley Hall, University of Nashville), 724 Second Avenue South.

Nashville, Nashville City Cemetery, 1001 South Fourth Avenue.

Nashville, Nashville Union Station, Broadway and 10th Avenue South.

Nashville, The Parthenon, Centennial Park. Nashville, \*Peabody College for Teachers, 21st Avenue South and Edgehill Avenue. Nashville, Ryman Auditorium (Grand Old

Opry House), 116 Opry Place. Nashville, St. Mary's Catholic Church, 330 Fifth Avenue North.

Nashville, Second Avenue Commercial District, Second Avenue North between Brandon Street and Broadway. Nashville, \*Tennessee State Capitol, Capitol

Hill.

Nashville, Traveller's Rest, Franklin Road. Nashville vicinity, Belle Meade, Harding Road at Leake Avenue.

Nashville vicinity, \*The Hermitage, 12 miles east of Nashville on U.S. 70N. Old Hickory, Cleveland Hall, 4041 Old Hickory Boulevard.

## Fayette County

La Grange, Immanuel Church (Episcopal). Second and Chestnut Streets.

# Franklin County

Huntland vicinity, Falls Mill, 1 mile off U.S. 64.

# Greene County

Greeneville, Andrew Johnson National Historic Site, Depot and College Streets.

## Hamilton County

Chattanooga, Brown's Ferry Tavern, Brown's Ferry Road.

Chattanooga, Chattanooga Union Station, West Ninth and Broad Streets.

Chickemauga and Chattenooga National Military Park (see Catoosa County, Ga).

#### Hardin County

Shiloh, Shiloh National Military Park.

#### Hickman County

Nunnelly vicinity, Pinewood, approximately 3 miles north of Nunnelly on Pinewood Road (Route 3).

#### Knox County

Knoxville, \*Blount, William, Mansion, 200 West Hill Avenue.

Knoxville, Knoxville City Hall, City Hall Park, Western Avenue.

Knoxville, Marble Springs, Neubert Springs

Park, James, House, 422 West Knoxville. Cumberland Avenue.

Knoxville vicinity, Ramsey House, Thorngrove Pike.

#### Loudon County

Greenback, National Campground, Route 1, Loudon, Carmichael Inn, off U.S. 11.

Loudon vicinity, Bowman House, east of Loudon on Little River Road.

Loudon vicinity, Cannon-Calloway House, west of Loudon off U.S. 11.

# Madison County

Jackson, Jones, Casey, Home and Railroad Museum, 211 West Chester Street. Pinson vicinity, \*Pinson Mounds, 3 miles east

of Pinson on secondary road.

#### Maury County

Columbia, Mayes-Hutton House, 306 West

Sixth Street.

Columbia, \*Polk, James K., House, West, Seventh and South High Streets.

Columbia vicinity, Beechlaum, south of Co-lumbia on U.S. 31.

Columbia vicinity, Clifton Place, southwest of Columbia on Mount Pleasant Highway. Columbia vicinity, \*Rattle and Snap, on U.S. 43.

olumbia vicinity, St. John's Episcopal Church, 6 miles west of Columbia. Columbia vicinity, St.

Columbia vicinity, Zion Presbyterian Church, 63 miles west of Columbia off Tennessee 99.

## Monroe County

Vonore vicinity, \*Fort Loudoun, U.S. 411.

# Montgomery County

Clarksville, Clarksville Federal Building, southwest corner of Commerce and South Second Streets.

Clarksville, Emerald Hill (Eagle's Nest). North Second Street.

Clarksville, Poston Block, southwest corner of Main and Telegraph Streets. Clarksville, Sevier Station, west side of

Walker Street, 216 feet south of B Street,

# Moore County

Lynchburg, Jack Daniel Distillery, on Ten-nessee 55.

# Morgan County

Rugby and vicinity, Rugby Colony, on Tennessee 52 (also in Scott County).

## Pickett County

Byrdstown vicinity, Hull, Cordell, Birthplace, west of Byrdstown.

## Rhea County

Dayton, Rhea County Courthouse, Market Street between Second and Third Avenues,

# Roane County

Harriman, Harriman City Hall, Roane Street and Walden.

Kingston, Roane County Courthouse, Kentucky Avenue.

Kingston, Southwest Point, on east bank of Tennessee River, off Route 58.

# Robertson County

Cedar Hill vicinity, Wessyngton, about 3 miles Lebanon vicinity, Sellars Indian Mound, East south of Cedar Hill, near Calebs Creek. of Lebanon off Tennessee 26.

# Rutherford County

Maney Murfreesboro, Oaklands, North Avenue.

Murfreesboro vicinity, Stones River National Battlefield, 3 miles northwest of Murfreesboro on U.S. 41.

Smyrna, Davis, Sam, Home, Tennessee 102. Scott County

Rugby Colony (see Morgan County).

# Sevier County

Sevierville, Buckingham House, Sevierville Pike.

Sevierville, Sevier County Courthouse, Court Avenue.

## Shelby County

Memphis, \*Beale Street Historic District, Beale Street from Main to Fourth Streets Memphis, First Baptist Church, 379 Beale Avenue.

Memphis, Hunt-Phelan Home, 533 Beale

Avenue. Memphis, The Lee and Fontaine Houses of the James Lee Memorial, 680-690 Adams

Memphis, Randolph House, 546 Beale Street, Memphis, Tri-State Bank, 390 Beale Street, Memphis, Victorian Village District, Adams and Jefferson Streets.

#### Stewart County

Dover vicinity, Fort Donelson National Military Park, 1 mile west of Dover on U.S. 79.

## Sullivan County

Kingsport, Netherland Inn and Complex, 2144 Netherland Inn Road.

K'ngsport, The Preston Farm, 4812 Orebank Road.

Kingsport vicinity, \*Long Island of the Hol-ston, south fork of the Holston River.

Piney Flats vicinity, Rocky Mount, southwest of Piney Flats off County Route 11E.

# Sumner County

Castalian Springs, \*Castalian Springs (Bledsoe's Lick), Gallatin-Hartsville Pike (Tennessee 25).

Gallatin vicinity, Cragfont, about 5 miles west of Gallatin off Tennessee 25.

Hendersonville vicinity, Rock Castle, south-east of Hendersonville on Indian Lake Road.

# Washington County

Johnson City vicinity, Tipton-Haynes House, southeast of Johnson City on U.S. 19W. Jonesboro, Jonesboro Historic District, bounded roughly by College Street, Sabin Avenue, and properties fronting on Main Street on the north; by Franklin Avenue and Depot Street on the south; by Second Avenue, Oak Grove Avenue, and private property on the west; and by private property on the east

Jonesboro, vicinity, Taylor Christopher, House, southwest of Jonesboro off Old U.S. 11-E.

# Williamson County

Franklin, Franklin Historic District, bounded by North Margin Street on the north; Big Harpeth River and North and South First Avenue on the east; both sides of South Margin street on the south; and both sides of North and South Fifth Avenue on the

Franklin, Rainey-Lawrence House, 244 First Avenue South.

Franklin, St. Paul's Episcopal Church, 510 Main Street.

Franklin vicinity, \*Franklin Battlefield, south of Franklin on U.S. 31.

#### Wilson County

#### TEXAS

Nes

Mes

Pul

Sh

B

n

E

H

E

# Armstrong County

Palo Duro vicinity, \*JA Ranch, Palo Duro Canyon.

#### Aransas County

Rockport, Mathis, Thomas H., House, 612 Church Street.

# Bastrop County

Bastrop, Allen-Bell House, 1408 Church Street

Hills Prairie vicinity, Hill, Abraham Wiley, House, 5 miles southwest of Hills Prairie.

#### Bexar County

San Antonio, \*The Alamo, Alamo Plaza.
San Antonio, Edward H. White II Museum
(Hangar Nine), Brooks Air Force Base.
San Antonio, \*Espada Aqueduct, Espada
Road, Just east of U.S. 281S.

San Antonio, First National Bank of San At-tonio, 213 West Commerce Street, San Antonio, King William Historic District, San Antonio, La Villita Historic District,

bounded by Durango, Navarro, Alamo Streets and the San Antonio River. San Antonio, \*Mission Concepcion, 807 Mis-

sion Road. San Antonio, Mission San Francisco de la

Espada, Espada Road. San Antonio, Mission San Juan Capistrano,

Mission Road. San Antonio, Navarro, Jose Antonio, House Complex, 228-232 South Laredo Street.

San Antonio, Old Lone Star Brewery, 110-116 Jones Avenue.

San Antonio, San Jose Mission National Historic Site, 6519 San Jose Drive.

San Antonio, \*Spanish Governor's Palace, 105

Military Plaza,
San Antonio, U.S. San Antonio Arsenol,
bounded by South Flores Street on the west, East Arsenal Street on the south, the San Antonio River on the east, and private property on the north.

San Antonio, Ursuline Academy, 300 Augusta Street.

# Blanco County

Blanco, Edwards-Conn House, at the intersection of U.S. 281 and the southwest boundary of the courthouse square.

Johnson City vicinity, \*Lyndon B. Johnses National Historic Site (also in Gillespie County).

## Bowie County

Texarkana, Offenhauser Insurance Building, State Line Avenue and Third Street.

# Cameron County

southwest of Port Isabel.

Brownsville, \*Fort Brown.

Brownsville, \*Resaca de la Palma Battlefield, north edge of Brownsville on Parades Line

Brownsville vicinity, \*Palo Alto Battlefield, junction of Farm Roads 1847 and 511, 63

miles north of Brownsville.

Port Isabel vicinity, Brazos Santiago Depot, off Port Isabel, north end of Brazos Island.

Port Isabel vicinity, Garcia Pasture Site, Loma del Mesquite about 2 miles south-

# Chambers County

Cove vicinity, Site 41 CH 110, east of Cove and north of U.S. 10.

Wallisville vicinity, Orcoquisac Archeological District, north of Wallisville on Lake Miller.

# Cherokee County

Alto viciniay, George C. Davis Site, about 6 miles southwest of Alto on Texas 21.

#### Comal County

New Braunfels, First Protestant Church (United Church of Christ), 296 South Sequin Street.

New Braunfels, Klein, Stephen, House, 131 South Sequin Street

New Braunfels, Lindheimer House, 489 Comal Avenue.

#### Concho County

Paint Rock vicinity, Paint Rock Indian Pictograph Site, 1 mile northwest of Paint Rock of U.S. 83.

# Crockett County

Sheffeld vicinity, Fort Lancaster, 10 miles east of Sheffield on U.S. 290.

#### De Witt County

Cusro, De Witt County Courthouse, bounded by North Gonzales, East Live Oak, North Clinton, and East Courthouse Streets.

# El Paso County

El Paso, Chamizal National Memorial.

El Paso, Magoffin Homestead, 1120 Magoffin

E Paso, Old Fort Blias, 1800 block Doniphan Street; property between Doniphan Street and the Rio Grande, north of Franklin

El Pago vicinity, Hucco Tanks, 22 miles northeast of El Pago off U.S. 62.

E Paso vicinity, Northgate Site, 7 miles north of El Paso on Fort Bliss Military Beservation.

San Elizario, Presidio Chapel of San Elizario, south side of the Plaza.

Socorro, Socorro Mission, Moon Road and F.M. 258.

Ysieta, Ysieta Mission, on U.S. 80.

# Fannin County

Bonham vicinity, The Sam Rayburn House, 15 miles west of Bonham on U.S. 82.

# Fayette County

Winedale, Winedale Inn Complex, off FM 1457.

## Fisher County

Noodle vicinity, Foy Steadman Site, 8.5 miles northwest of Noodle,

# Galveston County

Calveston, Ashbel Smith Building, 914-916 Avenue B (Strand Avenue)

Galreston, Bishop's Palace (Gresham House), 1402 Avenue J (Broadway).

Galmaton, El Mina Shrine Temple, 2328 Broadway.

Galveston, Sealy, George, House, 2424 Broadway. Galveston.

The Strand Historic District, bounded on the north by Avenue A, on the east by 20th Street, on the south by an alley asparating Avenues C and D, and on the west by the railroad passenger depot extending north to Avenue A (including lots 5, 6, and 7 of block 685 between Avenue A and New Strand Street).

Galveston, Trueheart-Adriance Building, 212

20d Street

Galveston, U.S. Customhouse (Old Galveston Customhouse), southeast corner of 20th and Post Office (Avenue E) Streets.

Calveston, Ursuline Convent, 2600 Avenue N. Galveston, Williams, Samuel May, House, 3501 Avenue P.

# Gillespie County

Fredericksburg, Fredericksburg Historic Distrief, bounded by a line running southeast six blocks from the corner of Acorn and Schubert along Schubert to Adams; northtast one block on Adams to Travis; south east on Travis one block to Liano; south-west on Liano two blocks to Austin; southeast on Austin three blocks to Elk; southwest two blocks on Elk to San Antonio; northwest on San Antonio three blocks to Llano; southwest one block on Llano to Barons Creek; northwest along the creek one block behind Creek Street to Adams; southwest one-half block on Adams to the rear property line of lots facing Creek Street; then northwest six blocks to Acorn; northeast four and one-half blocks to the corner of Acorn and Schubert

Fredericksburg, Fredericksburg Memorial Library, Courthouse Square. \*Lyndon B. Johnson National Historic Site

(See Blanco County).

# Goliad County

Goliad, Old Market, House Museum, southwest corner of South Market and Pranklin Goliad vicinity, \*Presidio Nuestra Schora de Loreto de la Bahia, 1 mile south of Goliad State Park on U.S. 183.

Goliad vicinity, Ruins of Mission Nuestra Senora del Rosario de los Cujanes, approximately 3.8 miles southwest of Goliad off U.S. 59.

#### Gonzales County

Gonzales, Gonzales County Courthouse, bounded by St. Louis, St. Paul, St. Law-rence, and St. Joseph Streets. Gonzales, Kennard House, 621 St. Louis

Street.

Gonzales vicinity, Braches Home, 12 miles southeast of Gonzales on U.S. 90 Alternate.

#### Guadalupe County

Sequin, Erskine House No. 1 (Hollamon

House), 902 North Austin Street.
Seguin, Los Nogales, northeast corner of
South River and East Live Oak Streets.

Seguin, Sebastopol (Zorn House), northeast corner of West Court and North Erkel Streets.

# Hale County

Plainview. \*Plainview Site, 0.5 mile west of the junction of U.S. 70 and 87.

## Harris County

Houston, 1884 Houston Cotton Exchange Building, 202 Travis Street.

Houston vicinity, \*San Jacinto Battlefield, 22 miles east of Houston on Texas 134.

# Hill County

Hillsboro, Hill County Courthouse, Courthouse Square.

## Houston County

Crockett, Monroe-Crook House, 707 East Houston Street.

Kennard vicinity, Westerman Mound, 5.8 miles southeast of Kennard.

# Hutchinson County

Fritch vicinity, Antelope Creek Archeological District, about 3 miles northeast of Pritch off Texas 136.

# Jack County

Jacksboro vicinity, \*Fort Richardson, south of Jacksboro on U.S. 281.

# Jeff Davis County

Fort Davis, Fort Davis National Historic Site, junction of Texas 17 and 118.

## Jefferson County

Beaumont, French Home Trading Post, 2995 French Road.

Beaumont, McFadden House Complex, 1906 McFadden.

Beaumont vicinity, \*Lucas Gusher, Spindle-top Oil Field, 3 miles south of Beaumont on Spindletop Avenue.

## Jones County

Abilene vicinity, Fort Phanton Hill, 14 miles north of Abilene on Ranch Road 600.

#### Kaulman County

Terrell vicinity, \*Porter, Walter C., Farm, 2 miles north of Terrell on Parm Road 986.

#### Kenedy County

Kingsville vicinity, \*King Ranch, in and near Kingsville (also in Kleberg, Nucces, and Willacy countles).

# Kleberg County

\*King Ranch (see Kenedy County).

#### Lamar County

Paris, Maxey, Samuel Bell, House, 812 East Church Street.

# Lampasas County

Lampasas, Lampasas County Courthouse, bounded by South Live Oak, East Fourth, South Pecan, and East Third Streets.

## Lavaca County

Hallettsville, allettsville, Lavaca County Courthouse, bounded by La Grange, Second, Third, and Main Streets

Hallettsville, Lay-Bozka House, 205 Fairwinds.

#### Lee County

Giddings, Schubert House, 183 Hempstead Street.

# Liberty County

Dayton vicinity, Site 41 LB 4, 12 miles southeast of Dayton.

# Lubbock County

Lubbock vicinity, Lubbock Lake Site, north of Lubbock near the intersection of Clovis Highway and Loop 289.

#### McLennan County

Earle-Napier-Kinnard House, 814 South Fourth Street,

Waco, Fort House, 503 East Fourth Street, Waco, McCulloch House, 406 Columbus Avenue

Waco, Mann, John Wesley, House, 100 Mill Street.

Waco, Waco Suspension Bridge, across the Brazos River at Bridge Street.

# Marion County

Jefferson, Alley-Carlson House, 501 Walker Street.

Jefferson, Beard House, 212 North Vale Street. Jefferson, Epperson-McNutt House, 409 South Alley Street.

Jefferson, Excelsior Hotel, Austin Street between Market and Vale Streets.

Jefferson, Freeman Plantation House, 0.8 mile

west of Jefferson on Route 49.

Jefferson, Jefferson Historic District, bounded roughly by Owens, Priou, Taylor, Lafayette, Market, Camp, Walnut extended, Polk, Vale, and Line Streets; and by a line paral-lel to and between Dixon and Walker Streets, and by a line north of and parallel to Dixon Street.

Jefferson, Jefferson Playhouse, northwest corner of Market and Henderson Streets, Jefferson, The Magnolias, 209 East Broadway, Jefferson, Old U.S. Post Office and Courts Building, 223 Austin Street.

Jefferson, Perry, Captain William, House, northwest corner of Walnut and Clarksville Streets.

Jefferson, Planters Bank Building, 224 East Austin Street.

Jefferson, Presbyterian Manse, northeast corner of Alley and Delta Streets.

Jefferson, Sedberry House, 211 North Market Street.

Jefferson, Singleton, Captain House, 204 North Soda Street. Singleton, Captain William E.

Jefferson, Woods, Perry House (Old Ligon Place), 502 Walker Street.

# Maverick County

Eagle Pass, Fort Duncan, bounded on the east by Monroe, on the north by Garrison, on the south by the city limits, and on the west by the Rio Grande.

#### Medina County

Castroville, Castroville Historic District, bounded on the northwest by a line 45° north-northeast through the center of the Medina River and intersecting Texas 471; on the southwest by Constantinople Street, to Houston Street, by Naples Street from Houston to Florence Streets, by Constantinople Street from Florence to Gentile Streets, and by Gime Street to the river; bounded on the southeast by a line 45° north-northeast through the center of the river to Texas 471; and on the northeast by Texas 471.

Castroville, Landmark Inn Complex, Florella and Florence Streets.

#### Menard County

Fort McKavett, Fort McKavett Historic District, south bank of the San Saba River.

Menard vicinity, Presidio San Luis de Las Amarillas, approximately 1 mile northwest of Menard on Texas 29.

## Montague County

Bowle, Fort Worth and Denver City Depot, on U.S. 81.

# Nacogdoches County

Nacogdoches, Old Nacogdoches University Building, Washington Square.

#### Nueces County

\*King Ranch (see Kenedy County).

# Oldham County

Adrian vicinity, Rocky Dell, 9 miles north-west of Adrian and 2.7 miles north of U.S.

Vega vicinity. \*Landergin Mesa, east side of East Alamosa Creek, Mansfield Ranch.

Weatherford, Parker County Courthouse, Courthouse Square.

## Potter County

Fritch vicinity, Alibates Flint Quarries and Texas Panhandle Pueblo Culture National Monument, southwest of Fritch on the Canadian River.

# Real County

Camp Wood, Mission San Lorenzo de la Santa Cruz, on the west side of Texas 55 at the north edge of the city.

# Robertson County

Calvert, Hammond House, bounded by Burnet, China, Elm, and Hanna Streets.

# San Augustine County

San Augustine, Cartwright, Matthew, House, 912 East Main Street.

San Augustine, Cullen, Ezekiel, House, 207 South Congress.

# San Patricio County

San Patricio vicinity, McGloin, James, Homestead, I mile northwest of San Patricio on FM 666.

# Shackelford County

of Albany on U.S. 283.

# Shelby County

Center, Shelby County Courthouse, Courthouse Square.

# Shelby County

Teaselville vicinity, Dewberry, Colonel John House, 1 mile north of Teaselville on FM

#### Starr County

Roma, Roma Historic District.

#### Tarrant County

Fort Worth, Flatiron Building, 1000 Houston Street.

Fort Worth, Gulf, Colorado & Sante Fe Railroad Passenger Station, 1601 Jones Street. Worth, Knights of Pythias Building,

315 Main Street. Fort Worth, Pollock-Capps House, 1120 Penn Street.

Port Worth, Tarrant County Courthouse, bounded by Houston, Belknap, Weatherford, and Commerce Streets.

## Terrell County

Dryden vicinity, Meyers Springs Pictograph Site, 10 miles northeast of Dryden.

## Tom Green County

San Angelo, \*Fort Concho, south edge of San Angelo.

## Travis County

Austin, Barker History Center (Old Library), University of Texas, South Mall, University of Texas campus.

Austin, Bremond Block Historic District, a block bounded on the northeast by West Eighth Street, on the southeast by Guadalupe Street, on the southwest by West Seventh Street, and on the northwest by San Antonio Street; also the west side of San Antonio Street between West Seventh and West Eighth Streets and the south side of West Seventh Street from No. 315

to No. 610 Guadalupe Street. Austin, Carrington-Covert House, 1511 Colorado Street

Austin, Driskill Hotel, 117 East 7th Street. Austin, French Legation, 802 San Marcos

Austin, Gethsemane Lutheran Church, 1510 Congress Avenue.

Austin, Hardeman House, 401 East 16th Street.

Austin, Littlefield House, 24th Street and Whitis Avenue,

Austin, Neill-Cochran House, 2310 San Gabriel.

Austin, Ney, Elisabet, Studio and Museum, 304 East 44th Street.

Austin, The Old Bakery, 1006 Congress Avenue

Austin, Old Land Office Building, 108 East 11th Street.

Austin, Texas State Capitol, Congress and 11th Streets.

Austin, Texas Governor's Mansion, 1010 Colorado Street

Austin, U.S. Post Office (Old Post Office) and Federal Building (O. Henry Hall), 126 West Sixth Street.

Austin, Woodlawn (Pease Mansion), 6 Niles Road.

Austin vicinity, Levi Rockshelter, on Lick Creek west of Texas 71, about 27 miles west of Austin.

# Val Verde County

Comstock vicinity, Lower Pecos Canyon Archeological District, 12 miles west of Comstock on U.S. 90.

Comstock vicinity, Seminole Canyon Archeological District, 7 miles west of Comstock, south of U.S. 90.

Albany vicinity, Fort Griffin, 15 miles north Langtry vicinity, Mile Canyon (Eagle Nest Canyon), northeast of Langtry off U.S. 90.

Langtry vicinity, Rattlesnake Canyon Size about 4 miles southwest of Langtry,

#### Victoria County

D

Inez vicinity, Fort St. Louis Site, about II miles south of Inez on Garcitas Creek.

#### Waller County

Hempstead vicinity, Liendo, 2 miles north-east of Hempstead off FM 1488.

## Washington County

Brenham, Pampell-Day House, 409 West Alamo Street.

Brenham vicinity, Hatfield Plantation, northwest of Brenham off Farm-to-Market 912. Chappell Hill, Browning House, 0.6 mls south of U.S. 290 and F.M. 1155 intersection.

Gay Hill vicinity, The Red House, northwest of Gay Hill via Texas 36 and Farm-to-Market 390.

Independence, Houston, Mrs. Sam, Home, PM 390, one block east of the intersection with P.M. 50.

#### Willacy County

\*King Ranch (see Kenedy County).

#### Williamson County

Georgetown, Tinnen House, 1220 Austin Street.

Old Round Rock, Inn at Brushy Creek (Cole House), Taylor exit of U.S. 79, off Inter-state Highway 35, west side.

Round Rock vicinity, Merrell, Captain Nelson, House, northeast of Round Rock on U.S. 79.

## Wise County

Decatur, Administration Building, Decatur Baptist College, 1602 South Trinity Street.

# Young County

Newcastle vicinity, \*Fort Belknap, 1 milt south of junction of Texas 24 and 251. South Bend, \*Harrell Site, 1 mile north of South Bend on the Brazos River.

## UTAH

# Beaver County

Beaver, Beaver County Courthouse, 90 East Center Street.

## Rox Elder County

Brigham City, Box Elder Stake Tabernack, Main Street between Second and Third South Streets.

Collinston vicinity, Hampton's Ford Steet Stop and Barn, northwest of Collingston of Utah 154 at the Bear River. Episcope

orinne, Corinne Methodist Episcopel Church, corner of Colorado and South Corinne, Sixth Street.

Ogden vicinity, Southern Pacific Relired Ogden-Lucin Cut-of Trestle, 30 miles west of Ogden at the north arm of the Great Salt Lake.

Promontory, Golden Spike National Historic Site.

# Cache County

Logan, Old Main, Utah State University, Utah State University campus.

# Carbon County

Green River, \*Desolation Canyon (also in Emery, Grand, and Uintah Countles),

# Emery County

\*Devolation Canyon (see Carbon County). Grand County

\*Desolation Canyon (see Carbon County).

Iron County Cedar City vicinity, Old Irontown, about 22 miles west of Cedar City, 3 miles south of Utah 56.

#### Millard County

Cove Fort vicinity, Cove Fort, 2 miles east of Interstate 15 on Utah 4. Descret vicinity, Fort Descret, 2 miles south of Descret on Utah 257.

iće,

13

20

nt.

h-

gr-

0.

14

in

199

de

et.

He 51.

ter

rd

96 00

th

44

Ho

ty.

in

22 01

Pilmore, Utah Territorial Capitol, Center

Street between Main and First West

#### Pinte County

Junction, Piute County Courthouse, Main Street at Center Street.

## Salt Lake County

Salt Lake City, Beehine House, 67 East South Temple Street.

Balt Lake City, Cathedral of the Madeleine (Roman Catholic), 331 East South Temple Street.

Sail Lake City, Chase, Isaac, Mill, Liberty Park, Sixth Street East.

Salt Lake City, The Council Hall (Old City Hall), Capitol Hill, head of State Street.

Salt Lake City, Devereaux House (Staines-Jennings Mansion), 334 West South Temple Street. Salt Lake City, \*Emigration Canyon, east edge of Salt Lake City on Utah 65.

Salt Lake City, Fort Douglas, Fort Douglas Military Reservation.

Salt Lake City, Granite Paper Mill, 6900 Big Cottonwood Canyon Road.

Salt Lake City, Keith-Brown Mansion and Carriage House, 529 East South Temple

falt Lake City, Ottinger Hall, 233 Canyon Road

Salt Lake City, Platts, John, House, 364 Quince Street. Salt Lake City, St. Mark's Episcopal Cathe-

dral, 231 East First South Street.

Salt Lake City, Salt Lake City and County Building, 451 Washington Square. Balt Lake City, \*Temple Square. Salt Lake City, Utah State Historical Society Mansion and Carriage House, 603 East South Tananta City South Temple Street.

South Temple Street.
Salt Lake City, Young, Brigham, Forest
Formhouse, 732 Ashton Avenue.
Salt Lake City, \*Young, Brigham, House,
Lion House, 63 South Temple Street.
Salt Lake City, Z.C.M.I. Cast Iron Front
Clina City, Z.C.M.I. Cast Iron Front

(Zions Cooperative Merchantile Institute), 15 South Main Street.

Sah Lake City vicinity, \*Bingham Canyon Open Pit Copper Mine, 18 miles southwest of Salt Lake City on Utah 48.

Sait Lake City vicinity, Little Dell Station, west of Sait Lake City in Mountain Dell Canyon, near the intersection of Utah 239

# San Juan County

handing vicinity, Edge of the Cedars In-dian Ruin, 0.25 mile west of Fourth North and Fourth West Streets.

Buff vicinity, Hovenweep National Monument (see Montezuma County, Colo.).

Monticello vicinity, \*Alkali Ridge, 25 miles southeast of Monticello on secondary road, 10 miles east from Recapture Creek on

# Sanpete County

Manti, Manti Temple, U.S. 89, north edge of

# Summit County

Park City vicinity, Kimball Stage Stop, NE SW 1/4 sec. 20, T. 1 S., R. 4 E.

# Tooele County

loseps, Iosepa Settlement Cemetery, Skull Valley (NW\\SE\\SE\\SE\\ sec. 22, T. 3 S., R. 8 W.

why. Wendover on U.S. 40.

#### Uintah County

\*Desolation Canyon (see Carbon County).

## Utah County

Fairfield, Stagecoach Inn.

Pleasant Grove, Driggs, Benjamin W., House, 119 East Battlecreek Road.

Provo vicinity, Olmsted Station Power House, 5 miles north of Provo on U.S. 189.

#### Wasatch County

Heber City, Wasatch Stake Tabernacle and Heber Amusement Hall, Main Street at 100 North Street and 100 West Street corners. Midway, Watkins-Coleman House, 5 East Main Street.

# Washington County

Pine Valley, Pine Valley Chapel and Tithing Office, Main and Grass Valley Streets. Rockville, Desert Telegraph and Post Office, Utah. 15.

St. George, Old Washington County Courthouse, 85 East 100 North.

St. George, St. George Tabernacle, intersection of Tabernacle and Main Streets.

St. George, Young, Brigham, Winter Home and Office, corner of Second North and First West Streets.

Santa Clara, Hamblin, Jacob, House.

Silver Reef, Wells Fargo and Company Express Building, Main Street.

Washington, Washington Cotton Factory, on U.S. 91 (Prontage Road West).

#### Wayne County

Pruita, Fruita Schoolhouse, Utah 24. Green River vicinity, Horseshoe (Barrier) Canyon Pictograph Panels, 43 miles south of Green River secs. 17, 19, T. 27 S., R. 16 E.

## Weber County

Ogden, Bertha Eccles Community Art Center, 2580 Jefferson Avenue.

Ogden, Goodyear, Miles Cabin, Tabernacle Square.

## VERMONT

# Addison County

Addison, Chimney Point Tavern, Vermont

Middlebury, \*Willard, Emma, House, Middlebury College Campus. Orwell, Mount Independence, on Lake Cham-

plain opposite Fort Ticonderoga.

Ripton vicinity, \*Frost, Robert, Farm, Homer Noble Farm, 1 mile north on Vermont 125, 3 miles east of Ripton,

## Bennington County

Bennington, Bennington Battle Moument, Monument Circle.

Manchester, Equinox House, Main Street.

North Bennington, McCullough Mansion, southwest corner of West and Park Streets, South Shaftsbury, \*Frost, Robert, Farm, The Gully, 0.25 mile east of Vermont 7 on Buck Hill Road.

# Caledonia County

Lyndon, Old Schoolhouse Bridge, South Wheelock Road.

# Chittenden County

Burlington, Ethan Allen Engine Co. No. 4, Church Street.

Burlington, Follett House, 63 College Street. urlington, U.S. Post Office and Custom House (Smith-Goldberg U.S. Army Reserve Burlington, Center), southeast corner of Main and Church Streets.

Jericho, Old Red Mill, on Route 15. Shelburne, \*The Ticonderoga, Shelburne

# Franklin County

St. Albans, Houghton House, 86 South Main Street.

#### Grand Isle County

Grand Isle, Hyde Log Cabin, U.S. 2.

#### Orange County

Strafford, \*Morrill, Justin Smith, Home-stead, south of the Common.

# Rutland County

Castleton, Castleton Medical College Building, South Street.

Hubbardton, Hubbardton Battlefield, junc-tion of Castleton-Hubbardton Road, and Old Military Road to Mount Independence.

#### Washington County

Montpelier, \*Vermont Statehouse, State Street.

#### Windsor County

Goulds Mill, Eureka Schoolhouse, Charleston Road.

Ludlow, Black River Academy, High Street. Plymouth, Plymouth Historic District, the entire village of Plymouth; bounded on the east by East Mountain, on the south by Blueberry Hill and Soltudus Mountain, on the west by Mount Tom, and on the north by Wood Peak.

Plymouth Notch, \*Coolidge, Calvin, Home-stead, off Vermont 100A.

Windsor, Old Constitution House, 16 North Main Street.

Windsor, \*Robbins and Lawrence Armory

and Machine Shop, South Main Street, Windsor, Windsor House, North Main Street Woodstock, \*Marsh, George Perkins, Boyhood Home, 54 Elm Street.

# VINGIN ISLANDS

#### St. Croix Island

Christiansted, Christiansted National His-

\*Columbus Landing Site, Salt River Bay.

# St. Thomas Island

St. Thomas National Historic Site, Charlotte Amalie.

## VIRGINIA

# Accomack County

Accomack, St. James Church, east side of Daugherty Road between Back Street and Ocean Highway. Hallwood vicinity, Wessells Root Cellar, 0.1

mile north of intersection of Routes 701 and 692.

Horntown vicinity, Corbin Hall, east of Horntown on Route 679.

Mappaville, vicinity, Wharton Place, 0.4 mile southeast of Route 679.

Metomkin Island vicinity, Bowman's Folly, 2.5 miles southeast of intersection of Route 652 and Route 13.

Onancock, Hopkins and Brother Store, Market Street

Onancock, Kerr Place, northeast corner of Crockett Avenue and Market Street.

Pungoteague, St. George's Church, northwest side of Route 178, 0.3 mile northeast of the intersection with Route 180.

## Albermarle County

Charlottesville vicinity, Farmington, 0.9 mile west of the intersection of Routes 250 and 29-250 Bypass.

Charlottesville vicinity, \*Monticello, 2 miles south of Charlottesville on Virginia 53.

Cismont vicinity, Castle Hill, 0.8 mile northwest of Route 231, 2 miles northeast of the Intersection with Route 600.

Covesville vicinity, Redlands, 0.1 mile east of intersection of Routes 708 and 627.

Keene vicinity, Christ Church Glendower, on Route 713, 0,4 mile southwest of its intersection with Route 712.

#### Alexandria (independent city)

\*Alexandria Historic District. bounded roughly by the Capital Beltway on the south, Alfred and Patrick Streets on the west (with an extension westward along Prince Street), Oronoco and Princess Streets on the northwest and northward respectively (with an extension northward along George Washington Memorial Parkway to the north city limits), and by the Potomac River on the east

Carlyle House, 123 North Fairfax Street. \*Christ Church, southeast corner of Cameron and Columbus Streets.

\*Gadsby's Tavern, 128 North Royal Street. The Lyceum, 201 South Washington Street.

#### Alleghany County

Covington, Humpback Bridge, 0.2 mile south of U.S. 60, 0.8 mile southwest of intersection of U.S. 60 and County Route 651.

#### Amelia County

Chula vicinity, Wigwam, 8 miles northwest of Chula.

#### Amherst County

Sweet Briar, Sweet Briar House, 0.1 mile southwest of the intersection of Routes 29 and 624.

## Appomattox County

Appomattox vicinity, Appomattox Court House National Historical Park, 3 miles northeast of Appomattox on Virginia 24.

#### Arlington County

Arlington, The Glebe, 4527 North 17th Street. Arlington vicinity, Arlington House (Custis-Lee Mansion), Arlington National Ceme-

# Augusta County

Spottswood vicinity, Old Providence Stone Church, northwest of Spottswood at junction of Virginia 613 and 620.

Waynesboro, Swannanoa, 0.5 mile west of Route 610, 0.4 mile south of intersection of Route 610 and Route 250 (also in Nelson County).

## Bath County

Bacova vicinity, Hidden Valley, 1.1 miles north of intersection of Routes 621 and 39.

# Bedford County

Bedford vicinity, Fancy Farm, on Route 43, 0.1 mile north of the intersection with Route 682.

Bedford vicinity, Three Otters, 0.7 mile west of the intersection of Routes 838 and 43. Forest vicinity, New London Academy, 0.1 mile east of intersection of S.R. 297 and

Lynchburg vicinity, \*Poplar Forest, 0.5 mile south of intersection of Routes 661 and

# Botetourt County

Pincastle, Botetourt County Courthouse, northwest corner of Main and Roanoke

incastle, Fincastle Historic District, bounded roughly by Back and Carper Streets on the north, by properties front-in on Hancock Street on the east, by Grif-Fincastle, fin Alley, the cemetery, and a line midway between Main Street and Murray Street on the south, and Catawba Street on the west.

## Buckingham County

Buckingham, Buckingham Court House Historic District, along Route 60 extending 0.3 mile east of interesection of Routes 60 and 631, through Buckingham Court House.

Dillwyn vicinity, Francisco, Peter, House, southeast of Dillwyn, 0.9 mile south of S.R.

#### Buena Vista (independent city)

Southern Seminary Main Bullding, intersection of Ivy and Park Avenues.

#### Campbell County

Long Island vicinity, Green Hill, 0.3 mile south of intersection of Routes 633 and

#### Caroline County

Bowling Green vicinity, Old Mansion, 0.4 mile south of intersection of Routes 2 (301) and 207.

Port Royal, Port Royal Historic District, bounded on the north by the intersection of Route 301 and the Rappahannock River; extending 0.1 mile east of intersection of Routes T 1004 and T 1005, 0.1 mile west of intersection of Routes T 1003 and 301, and 0.2 mile south of intersection of Routes T 1003 and 301.

Port Royal vicinity, \*Camden, 0.5 mile north of intersection of Routes 686 and 17.

Port Royal vicinity, Gay Mont, on U.S. 17 near junction with U.S. 301.

## Charles City County

Charles City, Charles City County Court-house, 0.1 mile south of intersection of Routes 628 and 5.

Charles City vicinity, \*Berkeley Plantation (Benjamin Harrison V Birthplace and Home), 8 miles west of Charles City.

Charles City vicinity, Greenway, 0.6 mile west of intersection of Routes 5 and 155. Charles City vicinity, \*Tyler, John, House (Sherwood Forest), 4 miles east of Charles City on Virginia 5.

Charles City vicinity, \*Westover, 7 miles west of Charles City on Virginia 5.

Charles City vicinity, Westover Church, 5 miles west of Charles City off Virginia 5. Hopewell vicinity, Eppes Island, between Eppes Creek and the James River at the

confluence of the James and Appomattox Rivers.

Hopewell vicinity, \*Shirley, 0.4 mile south-west of Route 608, 1.5 miles west of inter-section of Route 608 and Route 5.

## Charlotte County

Brookneal vicinity, Staunton Hill, 0.8 mile west of Turnip Creek, 0.2 mile southeast of Route 619, 1.4 miles southwest of intersection of Route 619 and Route 693.

# Charlottesville (independent city)

Albemarle County Court House Historic District.

\*Rotunda, University of Virginia, University of Virginia campus.

\*University of Virginia Historic District, bounded on the north by University Ave-nue, on the south by Jefferson Park Avenue, on the east by Hospital Road, and on the west by McCormick Road.

## Chesterfield County

Midlothian vicinity, Bellona Arsenal, 0.1 mile northwest of Route 673, 2 miles northwest of the intersection with Route 147

Winterpock vicinity, Eppington, 1.6 miles south of intersection of Routes 621 and

# Clarke County

Berryville vicinity, Annefield, 0.7 mile east of intersection of Routes 633 and 652.

Berryville vicinity, Fairfield, 0.2 mile east of intersection of Routes 340 and 610

Berryville vicinity, Long Branch, 0.1 mile north of Long Branch, 18 miles southwest of Route 626, 0.1 mile west of intersection of Route 626 and Route 624.

Boyce vicinity, Saratoga, 0.4 mile southeast of intersection of Routes 723 and 617.

Millwood, Millwood Mill, southwest side of intersection of Routes 723 and 255.

White Post vicinity, \*Greenway Court, 1 mile south of White Post on Virginia 277. White Post vicinity, The Tuleyries, 15 min east of White Post off Route 628,

## Culpeper County

100

M

Ž:

Stevensburg vicinity, Salubria, 0.8 mile sut of intersection of Routes 3 and 663. Warrenton vicinity, Little Fork Church in-tersection of Routes 624 and 726.

# Cumberland County

Cartersville vicinity, Ampthill, on SR 801. 3 miles north of intersection with SR ( Cartersville vicinity, Cartersville Bridge, Vr. ginia 45 over the James River (also in Goochland County).

# Danville (independent city)

Danville Public Library, 975 Main Street.

#### Dinwiddie County

Dinwiddle vicinity. Burnt Quarter, 0.7 mls southwest of intersection of Routes 67. 613, and 645.

Petersburg vicinity, \*Five Forks Battlefeld. 12 miles west of Petersburg on County Road 627 at Church Road.

Petersburg vicinity, Mayfield Cottage, 85 mile east of intersection of Routes 1 and

Petersburg stersburg vicinity, Petersburg National Battlefield, southeast, south, and south-west of Petersburg (also in Prince George County)

Rowanta vicinity, Williamson Site, 0.9 mle north of intersection of Routes 693 and

## Essex County

Caret vicinity, Blandfield, 0.7 mile east of intersection of Routes 624 and 17. Loretto vicinity, Brooke's Bank, 1 mile east

of Loretto, 1.4 miles north of Route 17. Loretto vicinity, Elmwood, 0.2 mile southwest of the intersection of Routes 640 and 17.

Loretto vicinity, Vauter's Church, 1 mile northwest of Loretto on U.S. 17.

# Fairfax County

Accotink vicinity, Pope-Leighey House, east of Accotink off U.S. 1.

Accotink vicinity, Woodlawn Plantation, 01 mile west of intersection of U.S. 1 and Route 235.

Alexandria vicinity, \*Gunston Hall, 15 miles south of Alexandria on Virginia 242. Alexandria vicinity, Huntley, 6918 Harrison

Lane. Alexandria vicinity, \*Mount Vernon, 7 miles south of Alexandria on George Washington

Memorial Parkway.

Chantilly vicinity, Sully, 0.8 mile northest of the intersection of Routes 28 and 50.

Dranesville Tarera Dranesville vicinity, Dranesville Tareta 11919 Leesburg Pike. Lorton, Pohick Church, 9201 Richmond High-

way.

# Falls Church (independent city)

The Falls Church, 115 East Fairfax Street

# Fauquier County

Upperville, Upperville Historic District.

Fluvanna County

Bremo Bluff vicinity, \*Bremo, 0.9 mile north of intersection of Routes 15 and 656. Columbia, Point of Fork, west bank of Rivanna River, 0.3 mile north of southeast end of Route 624, 1.3 miles southeast of intersection of Route 624 and Route 654.

Palmyra, Fluvanna County Courthouse His toric District, extending 0.3 mile north of the intersection of Routes 601 and 15 and to the Rivanna River on the south-bounded on the east by Route 15 and on the west by the river.

#### Franklin County

Booky Mount vicinity, Booker T. Washington National Monument, 16 miles east of Rocky Mount on Virginia 122.

#### Frederick County

unddictown vicinity, \*Cedar Creek Battlefeld and Belle Grove, on Interstate 81 between Middletown and Strasburg.

## Fredericksburg (independent city)

Fredericksburg Historic District, bounded on the northeast by the Rappahannock River; on the southwest by a line parallel to Prince Edward Street halfway between it and Winchester Street; extending north to Canal Street and south to the intersection of Hazel Run and the river.

Enmore, 1201 Washington Avenue. Mouroe Law Office, 908 Charles Street \*Rising Sun Tavern, 1306 Caroline Street.

## Gloucester County

Gloucester vicinity, Abingdon Glebe House, 0.7 mile south of the intersection of Routes

Gloucester vicinity, Roaring Spring, 0.3 mile

east of Virginia 616. Goucester vicinity, Rosewell, 0.1 mile west of Carter Creek, 15 miles southeast of Route 644, 0.3 mile south of intersection of Route 644 and Route 632

Gloucester vicinity, Toddsbury, 1.1 miles east of intersection of Routes 622 and 14 (3).

Ware Neck vicinity, Lowland Cottage, southwest of Ware Neck, 0.6 mile south of Route

White Marsh vicinity, Abingdon Church, 0.6 mile south of the intersection of Routes 17 ami 614

## Goochland County

Carterwille Bridge (see Cumberland County). Goothland, Goochland County Court Square, east side of Route 6 (Route 522)

Goothland vicinity, Bolling Hall, west of Goochland off Virginia 600,

Manakin vicinity, \*Tuckehoe, on James River southeast of Manakin via secondary roads. Cornie vicinity, Woodlawn, at the intersec-tion of Routes 250 and 612.

Pemberton vicinity, Howard's Neck, 1 mile northwest of Pemberton.

Bock Castle vicinity, Rock Castle, east side of the southern end of Route 600.

# Grayson County

Trout Dale vicinity, \*Ripshin, north side of Route 732, 0.1 mile east of the intersection with Route 503.

# Greene County

Standardsville, Greene County Courthouse, northwest corner of Route 649, 0.1 mile south of intersection with Route 33.

Standards vicinity, Octonic Stone, 1.7 miles northwest of the intersection of Routes 837 and 1001.

# Halifax County

South Boston vicinity, \*Berry Hill, 1.5 miles south of intersection of Routes 659 and

# Hampton (independent city)

Fort Monroe, Old Point Comfort.

Fort Wool, on Island at the entrance to Hampton Roads between Willoughby Spit and Old Point Comfort.

Mempion Institute, south side of Route 60, 0.8 mile northwest of intersection of Route 60 and Hampton Roads Bridge Tunnel.

Bobert House, east end of Marina Road on Rampton Creek.

St. John's Church, northwest corner of West Queen and Court Streets.

#### Hanover County

Ashland vicinity, Fork Church, east side of Route 738 at intersection with Route 685. Ashland vicinity, \*Henry, Patrick, House (Scotchtown), 10 miles northwest of Ashland on Virginia 685.

Ashland vicinity, Slash Church, on Virginia

Hanover, Hanover County Courthouse, east side of Route 301 at intersection of Route 1006 and Route 301.

Hanover, Hanover County Courthouse His-toric District, the boundaries extend 0.1 mile northeast and 0.1 mile southwest of Route 301; the northern boundary extends 0.1 mile north of the intersection of Routes 301 and 1006; the southern boundary is the

intersection of Routes 301 and 1001. Richmond vicinity, Richmond National Bat-tlefield Park (also in Henrico County and Richmond).

Richmond vicinity, \*Ruffin, Edmund, Plantation (Marlbourne), 11 miles northeast of Richmond on U.S. 360.

# Harrisonburg (independent city)

Morrison House, northwest corner of the intersection of West Market and North Liberty Streets.

#### Henrico County

Dutch Gap vicinity, Henrico, northeastern tip of Farrar Island.

Richmond National Battlefield Park (see Hanover County).

Richmond vicinity, Flood Marker of 1771, 0.8 mile southeast of the intersection of Routes 5 and 156.

Richmond vicinity, James River and Kana-wha Canal Historic District, extends from Ship Locks to Bosher's Dam.

Richmond vicinity, Malvern Hill, 1.2 miles southeast of intersection of Routes 5 and

#### Hopewell (independent city)

Appointfox Manor, at the confluence of the James and Appomattox Rivers, on the south bank.

Weston Menor, south bank of Appomattox River, 0.4 mile west of Route 10.

# Isle of Wight County

Benn's Church, \*St. Luke's Church, Smithfield, Old Isle of Wight County Courthouse, northeast corner of Main and Mason

# James City County

Five Forks vicinity, Powhatan, 0.8 mile north of the intersection of Routes 615 and 5. Jamestown, Colonial National Historical Park (also in Williamsburg and in York County).

Jamestown, Jamestown National Historic Site, Jamestown Island.

Lightfoot vicinity, Pinewoods (Warburton House), 14 miles southwest of the inter-

section of Routes 613 and 614.
Williamsburg vicinity, "Carter's Grove, 0.2
mile southeast of intersection of Routes 60 and 667.

Williamsburg vicinity, Kingsmill Plantation, 5 miles south of Williamsburg.

## King George County

Comorn vicinity, Marmion, 0.8 mile northeast of intersection of Routes 649 and 609.

King George Court House vicinity, Nanzatico, 1.8 miles south of intersection of Routes 650 and 625.

Sealston vicinity, Lamb's Creek Church, on Virginia 607.

# King and Queen County

Stevensville vicinity, Hillsborough, 0.6 mile southwest of Route 633, 1.9 miles northwest of its intersection with Route 632.

#### King William County

King William, King William County Courthouse, east side of Route 619, 0.1 mile north of intersection of Route 619 and Route 30.

Mangohick vicinity, Mangohick Church, south of Mangohick off Virginia 30. Tunstall vicinity, \*Elsing Green, 2.1 miles southwest of intersection of Routes 632 and 623.

West Point vicinity, Chelsea, 1.7 miles north of intersection of Chelsea Road and Route 30.

#### Lancaster County

Kilmarnock vicinity, \*Christ Church, 3 miles south of Kilmarnock on Virginia 3. Lively vicinity, St. Mary's Whitechapel, 0.1 mile northwest of intersection of Routes 354 and 201.

Weems vicinity, Corotoman, south side of the intersection of Routes 222 and 631.

# Lee County

Cumberland Gap National Historical Park (see Bell County, Ky.).

# Lexington (independent city)

\*Barracks, Virginia Military Institute, north edge of Lexington on U.S. 11.

\*Lee Chapel, Washington and Lee University campus.

Lexington Preservation District, bounded on the north and west by the southwestern tributary of Maury River and the Chesa-peake & Ohio Railroad; and on the south by Edmondson Avenue, extending 800 feet east of Randolph Street.

# Loudoun County

Aldie, Aldie Historic District, extending 0.1 mile east of the intersection of Routes 612 and 50, 0.1 mile west of the intersection of Routes 50 and 732, and 0.2 mile north and 0.3 mile south of Route 50.

Leesburg, Leesburg Historic District, beginning on the east at the intersection of Loudoun and Market Streets, running northeast parallel to Church Street to the intersection of a line in projection of North Street; then northwest to and along North Street to intersection of Church Street; then northeast parallel to King Street to Intersection of a line in projection of Union Street; then northwest along Union Street to the intersection of a line in extension of Liberty Street; then southwest to the intersection of Liberty and North Streets; then northwest along an extension of North Street until intersecting a line in projection of Ayr Street; then southwest along Ayr Street to a point 100 feet southwest of Ayr Street and Twin Branch Creek; then southeast along an extension of South Street to a point 200 feet west of King Street; then southwest parallel to King Street to a point 500 feet south of the railroad; then east across King Street and parallel to South Street for 1,700 feet; then northeast parallel to King Street to the intersection of Loudoun and Market

eesburg vicinity, \*Monroe, James, House, Oak Hill, 8 miles south of Leesburg on U.S. 15.

Leesburg vicinity, \*Oatlands, 1 mile south of intersection of Routes 15 and 651,

Leesburg vicinity, \*Waterford Historic Dis-trict, Virginia 665, 7 miles northwest of Leesburg, A pentagonal-shaped area following topographical features; measuring, from the intersection of Main Street and Second Street, 0.9 mile to the northeast, 1.4 miles to the southeast, 1.2 miles to the southwest, 1.2 miles to the west, and 0.9 mile to the northwest.

Middleburg vicinity, Welbourne, 0.1 mile south of Route 743, 1.2 miles northwest of its intersection with Route 6111.

Sterling vicinity, Broad Run Bridge and Tollhouse, at intersection of Routes 7 and 28 with Broad Run.

# Louisa County

Gordonsville vicinity, Boswell's Tavern, 0.1 mile southeast of intersection of Routes 22 and 15.

Gordonsville vicinity, Hawkwood, 0.5 mile west of the intersection of Routes 617 and 15.

Poindexter vicinity, Ionia, north of Poindexter, off Route 640 near its intersection with Route 613.

Trevilians vicinity, Westend, 1.1 miles south of the intersection of Routes 638 and 22. Zion Crossroads vicinity, Green Springs, northeast of Zion Crossroads, off U.S. 15.

#### Lunenburg County

Lunenburg, Lunenburg Courthouse Historic District, 0.2 mile west and north of the Intersection of Routes 40 and 49; and 0.4 mile east and south of the intersection of Routes 40 and 675.

# Lynchburg (independent city)

The Academy of Music, 522-526 Main Street. Point of Honor, 112 Cabell Street. Garland Hill Historic District.

Lynchburg Court House, Ninth Street between Court and Church Streets.

#### Madison County

Madison County Courthouse, Madison, TIS 29.

Madison vicinity, Hebron Lutheran Church northeast side of Routes 638 and 653, 1 mile northeast of the intersection of Routes 638 and 231.

#### Matheus County

Hudgins vicinity, Cricket Hill (Fort Cricket Hill), northeast of Hudgins, 0.2 mile east of the intersection of Routes 669 and 223.
Williams vicinity, Poplar Grove Mill and
House, west of Williams on secondary road.

# Mecklenburg County

Clarksville vicinity, Prestwould, 0.1 mile north of Roanoke River, 16 miles south-west of intersection of Route 15 and Route 701, 1 mile north of Clarksville city limits.

# Middlesex County

Saluda vicinity, Christ Church, on Route 33, Urbanns, Mills, James, Storehouse (Old To-bacco Warehouse), south side of Route T-1002.

Montgomery County

Blacksburg vicinity, Smithfield, 1 mile west of Blacksburg city limits. Elliston vicinity, Fotheringay, 1.4 miles south

of intersection of Routes 11 and 631.

# Nelson County

Swannanoa (see Augusta Waynesboro, County).

New Kent County

New Kent Court House, St. Peter's Church, north side of Route 642, 0.4 mile northeast of intersection of Route 642 and Route 609. Tunstall vicinity, Hampstead, 1 mile north-west of the intersection of Routes 606 and 607.

# Newport News (independent city)

Denbigh Plantation, 0.2 mile southwest of southern end of Lukas Creek Road.

Hilton Village, bounded by the James River on the southwest, Post Street on the north-west, the Chesapeake & Ohio Railroad tracks on the northeast, and Hopkins Street on the southeast.

Jones, Matthew, House, Fort Eustis Military Reservation, intersection of MacAuliffe Audubon, Mill Grove, Pawling Road.

Lee Hall, 0.6 mile northwest of intersection of U.S. 60 and Virginia 238.

# Norfolk (independent city)

Allmand-Archer House, 327 Duke Street. Christ Church, 421 East Freemason Street. U.S. Customshouse, 101 East Main Street. Freemason Street Baptist Church, northeast

Freemason and North Bank Streets. MacArthur, General Douglas, Memorial (Norfolk City Hall), 421 East City Hall Avenue. Myers Moses, House, southwest corner of East

Freemason and North Bank Streets. Norfolk Academy Building, 420 Bank Street, St. Paul's Church, 201 St. Paul's Boulevard. West Freemason Street Area Historic District, bounded on the north by Brambleton Avenue, on the east by property lines on east side of Duke Street, on the south by property lines on south side of West Freemason Street, and on the west by the Elizabeth River.

Whittle House, 225 West Freemason Street, Willoughby-Baylor House, 601 Freemason Street.

# Northampton County

Bridgetown, Hungars Church, 0.2 mile east of the intersection of Routes 619 and 622. Bridgetown vicinity, Vaucluse, 1.8 miles south of the intersection of Routes 619 and 657. Bridgetown vicinity, Winona, 0.7 mile south of Route 619, 0.4 mile northwest of inter-

section of Route 619 and Route 622. Cheapside vicinity, Custis Tombs, 1.3 miles northwest of intersection of Routes 644 and 645.

Cheriton vicinity, Eyre Hall, 1.6 miles north of intersection of Routes 13 and 680.

Eastville, Northampton County Court House Historic District.

Eastville vicinity, Caserta, 1 mile northwest of intersection of U.S. 13 and Route 630.

Eastville vicinity, Pear Valley, 0.1 mile south of intersection of Routes 689 and 628. Pranktown vicinity, Glebe of Hungar's Par-ish, 1.3 miles northwest of intersection of

Routes 622 and 619. Jamesville vicinity, Sommers House, 0.2 mile southwest of intersection of Routes 183 and 691.

Nassawadox vicinity, Brownsville, 1.2 miles southeast of the intersection of Routes 608 and 600.

# Orange County

Barboursville vicinity, Barboursville, 0.5 mile south of intersection of Routes 777 and 678. Orange vicinity, Mayhurst, 0.4 mile southwest of intersection of Routes 15 and 647.

Orange vicinity, \*Madison, James, House, (Montpelier), 4 miles west of Orange on Virginia 20.

## Page County

Luray, Aventine Hall, 143 South Court Street. Patrick County

Critz vicinity, Reynolds Homestead, east side of Route 798, 0.5 mile north of the intersection with Route 626.

# Petersburg (independent city)

Battersea, 793 Appomattox Street Blandford Church, 319 South Crater Road. Centre Hill, North of Franklin Street at the end of Centre Hill Lane,

City Market, Cockade Alley. \*Exchange Building, 15-19 West Bank Street. Farmers' Bank, northwest corner of Bollingbrook Street and Cockade Alley.

# Pittsylvania County

Chatham vicinity, Little Cherrystone, 0.1 mile north of intersection of Routes 703 and

## Portsmouth (independent city)

\*Drydock No. 1, Norfolk Naval Shipyard. Portsmouth Courthouse, northeast corner of Court and High Streets.

Portsmouth Naval Hospital, on Hospital Point at Washington and Crawford Streets.

Portsmouth Olde Towne Historic District bounded on the north by Crawford Parkway, on the south by London Street, on the east by the Elizabeth River, and extending 0.1 mile west of Washington Street.

#### Powhatan County

Powhatan Court House, Powhatan Court House Historic District, 0.2 mile north and south and 0.1 mile east and west of Route 13 and 300.

Powhatan vicinity, Belmead, 0.5 mile northwest of Intersection of Routes 663 and 600.

#### Prince Edward County

Briery vicinity, Briery Church, 0.3 mile north of intersection of Routes 747 and 671.

Hampden-Sydney, Hampden-Sydney College Historic District, bounded approximately by the campus of Hampden-Sydney College. Worsham, Debtors' Prison, On U.S. 15.

# Prince George County

Petersburg National Battlefield (see Dinwiddie County).

Brandon vicinity, \*Brandon, west bank of the James River at end of Route 611. Hopewell vicinity, Merchant's Hope Church, 0.5 mile west of intersection of Route 66

and Virginia 10.

# Prince William County

Dumfries, Old Hotel, U.S. 1. Manassas vicinity, Manassas National Baltlefield Park.

Minnieville vicinity, Bel Air, 0.9 mile west of Route 640.

The Plains vicinity, Beverly Mill (Chapusa Mill), north side of the intersection of Routes 600 and 55.

Woodbridge vicinity, Rippon Lodge, 0.8 mls north of the intersection of Routes 1 and

#### Pulaski County

Radford vicinity, Ingles Ferry, 0.9 mile north of intersection of Routes 611 and 624.

# Richmond (independent city)

Barrett House, 15 South Fifth Street. Beers, William, House, 1228 East Broad Street.

Bell Tower, Capitol Square. Branch Building, 1015 East Main Street Broad Street Station, Broad and Robinson Streets

Cabell, Henry Coalter, House, 116 South Third Street. Confederate Memorial Chapel, 2900 Gront

Crozet House (Curtis Carter House), 100 East

Donnan-Asher Iron Front Building, 1207-1211 East Main Street. Main Street.

\*Egyptian Building, southwest corner of Essi Marshall and College Streets. First African Baptist Church, northeast cor-

ner of College and East Broad Streets. First Baptist Church, northwest corner of

12th and Broad Streets. Glasgow House, 1 West Main Street Hancock-Wirt-Caskie House, 2 North Finh

Hazall House, 211 East Franklin Street Street

Hollywood Cemetery, 412 Cherry Street. James River and Kanaucha Canel Historic

District (see Henrico County).

James River and Kanauha Connected
Locks, south of Cary Street between 10th

Jefferson Hotel, northeast corner, West Main and North Jefferson Streets.

Kent-Valentine House, 12 East Franklin

Leigh, Benjamin Watkins, House, 1000 East Leigh Street Baptist Church, 517 North 25th

Linden Row, 100-114 East Franklin Street Main Street Station, 1520 East Main Street

Maupin-Maury House, 1105 East Clay Street, Maymont, Spottswood Road. \*Maroc. James, Tomb, Hollywood Cemetery,

412 South Cherry Street.

Monument Avenue Historic District, bounded on the southeast by a straight line running from the center of the block on Grace Street between Ryland and Lombardy Streets to the intersection of Birch Street and Park Avenue; on the southwest by Park Avenue to Belmont Avenue and then west in a straight line to the intersection of Roseneath Road and Wythe Avenue; on the northwest by a straight line from Wythe Avenue and Roseneath Road to Grace Street and Roseneath Road; and on the northeast by Grace Street.

Monumental Church, 1224 East Broad

nd

ä.

64

41

die.

gti

nd

th

sd

cti

fft

rt.

455

60

of

th

ric

est ch

111

ttt

ist

et.

Morson's Row, 219-223 Governor Street. Putney Houses, 1010-1012 East Marshall Street.

\*Richmond City Hall, bounded by 10th, Broad, 11th, and Capitol Street. Richmond National Battlefield Park, East

Broad Street. St. John's Church Historic District, bounded roughly by 22d Street on the west, Marshall Street on the north, East Franklin Street on the south, and 29th Street on the

\*St. John's Episcopal Church, East Broad Street between 24th and 25th Streets.

St. Paul's Church, 815 East Grace Street St. Peter's Church, 800 East Grace Street.

Scott-Clarke House, 9 South Fifth Street. Scoond Presbyterian Church, 9 North Fifth Street

Stellering Arms Hospital, 1008 East Clay

Shockoe Slip Historic District. Steams Iron Front Building, 1007-1013 East Main Street.

Stewart-Lee House, 707 East Franklin Street. Tredegar Ironworks, bounded on the north by the James River and Kanawha Canal, on the south by the James River, on the west by Route 1 (301), and thence extending 0.4 mile east

Post Office and Customshouse, 1000 East Main Street.

Velentine Museum, 1005-1015 East Clay Street

Virginia Governor's Mansion, Capitol Square,
'Virginia State Capitol (Second Conjederate

Capitol), Capitol Square, West Franklin Street Historic District, all properties fronting on West Franklin Street between Laurel and Ryland Streets.

White House of the Confederacy, Clay and 12th Streets.

William J. Clark Library and Barco-Stevens Hall, west side of Lombardy Street at in-tersection with Brook Road.

# Richmond County

Ethel vicinity, "Menokin, 0.8 mile southwest of Route 690, 1.2 miles northwest of inter-

Section of Routes 690 and 621.
Tappahannock vicinity, \*Sabine Hall, 1.4 miles south of intersection of Routes 624 and 360.

Warsaw, Richmond County Court House, at intersection of U.S. 360 and Virginia 3.

Warsaw vicinity, \*Tayloe, John, Plantation (Mount Airy), 1 mile west of Warsaw on

# Roanoke County

Salem, Evons House, 213 Broad Street. Salem, Williams-Brown House-Store, 523 East Main Street.

# Rockbridge County

Lexington, Alexander-Withrow House, north corner of Main and Washington Streets.

Marshall John, House, Ninth and Marshall Lexington, \*Washington and Lee University Streets.

Lexington vicinity, Timber Ridge Presbyte-rian Church, 0.3 mile southwest of intersection of Routes 11 and 716.

Staunton vicinity, \*McCormick, Cyrus, Farm and Workshop, 18 miles south of Staunton on U.S. 11 and Rockbridge County 606 at Walnut Grove.

# Rockingham County

Broadway, Tunker House (Yount-Zigler House), 0.2 mile east of the intersection of Routes 736 and 42.

Broadway vicinity, Lincoln Homestead and Cemetery, on Virginia 42, 1 mile south of its intersection with Route 684.

# Scott County

Nickelsville vicinity, Killgore Fort House, southeast side of Virginia 71, 0.8 mile south of Intersection with Virginia 670.

#### Shenandoah County

Middletown vicinity, Fort Bowman, 0.4 mile northeast of intersection of Routes 11 and

New Market, New Market Historic District, present-day town limits.

New Market vicinity, New Market Battlefield Park, 1 mile north of the intersection of Routes 11 and 211.

#### Smyth County

Marion vicinity, Preston House, Herndon, 0.1 mile south of intersection of Routes 645 and 11.

#### Spotsylvania County

Fredericksburg vicinity, Fredericksburg and Spotsylvania County Battlefields Memorial National Military Park, Fredericksburg and the area in Spotsylvania County to the west and southwest.

#### Stafford County

Brooke vicinity, Potomac Creek Site, north bank of Potomac Creek at confluence with Accokeek Creek.

Falmouth, Falmouth Historic District, ex-tending from the intersection of Routes I and 17, 0.3 mile north, 0.6 mile east, 0.2 mile south, and 0.3 mile west.

Falmouth, \*Melchers, Gari, Home (Belmont).

Fredericksburg vicinity, Ferry Farm Site (site of George Washington's Boyhood Home), 712 Kings Highway, east of Fredericksburg. Garrisonville vicinity. Aquia Church, 0.1 mile north of intersection of Routes 1 and 610.

# Staunton (independent city)

Sears House, Sears Hill Road in Woodrow Wilson City Park.

Stuart House, 120 Church Street.

Trinity Episcopal Church, southwest corner of Beverley and Lewis Streets.

Virginia School for the Deaf and Blind, southeast side of intersection of East Beverly Street and Pleasant Terrace. Western State Hospital, Main Building,

southeast corner of Greenville Avenue and Route 250.

Wharf Area Historic District, includes all properties with frontage on Middlebrook Avenue between South New Street and South Lewis Street and on South Augusta Street between Johnson Street and Middlebrook Avenue.

\*Wilson, Woodrow, Birthplace, North Coal-ter Street between Beverly and Frederick

## Surry County

\*Allen, Arthur, House Bacon's Castle, (Bacon's Castle).

Jamestown vicinity, Chippokes Plantation, south bank of James River between College Run on the west and Lower Chippokes Creek on the east, opposite Jamestown Island.

Surry vicinity, Four Mile Tree, 0.2 mile north-east of the intersection of Routes 610 and

Surry vicinity, Smith's Fort, 0.8 mile northeast of the intersection of Routes 31 and 620.

#### Sussex County

Grizzard vicinity, Fortsville, 1.6 miles south-east of the intersection of Routes 612 and 611.

Homeville vicinity, Chester, 0.2 mile north of the intersection of Routes 625 and 35.

# Taxewell County

Maiden Spring vicinity, Indian Paintings, 21/2 miles northwest of Maiden Spring.

Pocahontas, Pocahontas Historic District, boundaries correspond to the corporate boundaries of the town of Pocahontas and the cemetery on the north.

# Virginia Beach (independent city)

"Cape Henry Lighthouse, Atlantic Avenue at

Old Donation Church, 4449 North Witch Duck Road.

Pembroke Manor, 1.5 miles east of intersec-tion of Routes 58, 627, and 647. \*Thoroughgood, Adam, House, 4 miles east of Norfolk on Lynnhaven River.

Wishart-Bousch House, 0.4 mile east of intersection of Route 649 and Absalom Road.

# Warren County

Cedar Creek Battlefield and Belle Grove (see Frederick County).
Milldale, Mount Zion, 0.7 mile northeast of

intersection of Routes 624 and 639.

# Washington County

Abingdon, Abingdon Bank, 225 East Main Street.

Abingdon, Abingdon Historic District, tending 0.1 mile north and south of Main Street (Route 11) and 0.3 mile northeast and southwest of intersection of Main and Cummings Streets.

# Westmoreland County

Fredericksburg vicinity, George Washington Birthplace National Monument, 38 miles east of Fredericksburg via Virginia, 218, 301, and 705.

Montross vicinity, Chantilly, 1.4 miles east of Route 609, 1.5 miles north of the inter-

section with Route 622.
Stratford, \*Stratford Hall.
Tucker Hill vicinity, \*Yeocomico Church, on
Route 606, 0.5 mile southwest of Tucker Hill.

Westmoreland vicinity, \*Spence's Point (John R. Dos Passos Farm), on Route 749, 0.3 mile northeast of junction with Route

# Williamsburg (independent city)

\*Bruton Parish Church, Duke of Gloucester Street

Colonial National Historical Park (see James

City County).
\*Randolph, Peyton, House, intersection of Nicholson and North England Streets. \*Semple, James, House, south side of Fran-

cis Street between Blair and Waller Streets. \*Williamsburg Historic District, bounded by Francis, Waller, Nicholson, North England, Lafayette, and Nassau Streets.

\*Wren Building, College of William and Mary, College of William and Mary campus.

# \*Wythe House, west side of the Palace Green. Winchester (independent city)

Handley Library, northwest corner of Brad-

dock and Piccadilly Streets.

\*Jackson, Thomas J., Headquarters, 415
North Braddock Street.

#### Wythe County

Max Meadows vicinity, Fort Chiswell Mansion, U.S. 11, 0.6 mile east of the Intersec-tion with U.S. 52 and Virginia 121.

Max Meadows vicinity, Shot Tower, 0.1 mile west of intersection of Route 608 and Route 52, 2.3 miles southeast of intersection of Route 52 and Route 619.

Wytheville, Haller-Gibboney Rock House, northwest corner of Monroe and Tazewell Streets.

#### York County

Colonial National Historical Park (see James City County).

Lackey vicinity, Lee House, Kiskiack, 2.4 miles northeast of intersection of Routes 238 and 168.

Yorktown, Grace Church, near intersection of Route 1003 and Main Street.

#### WASHINGTON

#### Asotin County

Asotin, Full Gospel Church, First and Monroe Streets.

## Clallam County

Olympic Peninsula, Tatoosh Island, northwest of Cape Flattery.

#### Clark County

Vancouver, Covington House, 4208 Main Street.

Vancouver, Fort Vancouver National Historic

#### Douglas County

East Wenatchee vicinity, Pangborn-Herndon Memorial, 3 miles northeast of East Wenatchee.

#### Franklin County

Lyons Ferry vicinity, \*Marmes Rockshelter, 1 mile north of Lyons Ferry on west side of Palouse River.

## Jefferson County

Port Townsend, City Hall, Water and Madison Streets.

Port Townsend, Fowler, Captain Enoch S., House, corner of Polk and Washington Streets.

ort Townsend, James, Francis Wilcox, House, corner of Washington and Harrison Streets.

Fort Townsend, Leader Building (Fowler Building), 226 Adams Street. Port Townsend, Manresa Hall (Eisenbeis

Castle), Sheridan Street.

Port Townsend, Old German Consulate (Ol-

son-Hastings House), 313 Walker. Port Townsend, Point Wilson Lighthouse, on a point of land between Juan de Fuca Strait and Admiralty Inlet.

Port Townsend, Rothschild House, Taylor and Franklin Streets.

Port Townsend, St. Paul's Episcopal Church, corner of Jefferson and Tyler Streets. Port Townsend, Starrett House, 744 Clay

Street.

# King County

Redmond vicinity, Marymoor Prehistoric Indian Site, 6946 West Lake Sammamish Parkway NE.

Seattle, Alaska Trade Building (Union Record Building), 1915-1919 First Avenue.

Seattle, Assay Office, 613 Ninth Avenue. Seattle, Building No. 105, Boeing Airplane Co. (E. W. Heath Shippard), 200 Southwest Michigan Street.

Seattle, Butterworth Building, 1921 First Avenue.

Seattle, Colman Building, 811 First Avenue. Seattle, Fire Station No. 23, 18th and Columbia.

Seattle, Fire Station No. 25, 1400 Harvard Avenue.

Seattle, Iron Pergola, First Avenue and Yesler

Seattle, Leary, Eliza Ferry, House, 1551 East 10th Street.

Seattle, Park Department, Division of Playgrounds, 301 Terry Avenue.

Seattle, Pike Place Market Historic District, bounded roughly by First Avenue and Stewart Street on the northeast, News Lane on the east, Union Street on the southeast, Western Avenue on the west, and Virginia Street on the northwest.

Seattle, Pioneer Hall, 1642 43d Avenue East. Seattle, Pioneer Square-Skid Road Historic District, starting at the intersection of Alaskan Way Viaduct and Columbia Street, proceeding east to the midpoint between First and Second Avenues; then south to Cherry Street and east on Cherry to the midpoint between Second and Third Avenues; then south to a point about 75 feet north of Washington Street, then east to Third Avenue South; and south to a point about 75 feet south of Washington Street; proceeding west to Second Avenue South, then south to the midpoint between South Jackson and South King Streets; west to the midpoint between Occidental Avenue South and First Avenue South, then south to South King Street and west to First Avenue South; then south to a point about 125 feet south of South King Street, then west to the Alaskan Way Viaduct and north the intersection with Columbia Street.

Seattle, Wawona (schooner), Seattle Police Harbor Patrol Dock, foot of Densmore Street

Seattle, anagboat W. T. Preston, Lake Washington Ship Canal, Hiram Chittenden Locks.

Seattle, Storey, Ellsworth, and 270 East Dorffel Drive. Ellsworth, Residences, 260

Seattle, Ward Home, 1427 Boren Avenue.

#### Kitsap County

Balnbridge Island, SS San Mateo (ferryboat), Eagle Harbor.

Bremerton, U.S.S. Missouri, Puget Sound Naval Shipyard. Port Gamble, \*Port Gamble Historic District.

# Kittitas County

Ellensburg vicinity, Olmstead Place State Park, 4 miles east of Ellensburg near the Kittitas Highway.

## Klickitat County

The Dalles vicinity, Wishram Indiana Village Site, 5 miles northeast of The Dalles.

## Okanogan County

Winthrop vicinity, Parson Smith Tree, 40 miles north of Winthrop on the Canadian

# Pacific County

Chinook vicinity, \*Chinook Point, 0.5 mile southeast of Fort Columbia Historical State Park on U.S. 101.

# Pierce County

Puvallup, Meeker, Ezra, Mansion, 321 Pioneer,

Steilscoom, Orr, Nathaniel, House and Orchard, 1807 Rainier Street.

Tacoma, \*Fort Nisqually Granary, Point Defiance Park.

# San Juan County

Friday Harbor vicinity, San Juan Island, San Juan Island National Historical Park.

# Snohomish County

Everett, Equator (schooner), 14th Street Yacht Basin.

## Wahkiakum County

Grays River vicinity, Grays River Covered Bridge, 1.5 miles east of Grays River.

#### Walla Walla County

Walla Walla vicinity, Whitman Mission Na-tional Historic Site, 6 miles west of Walla Walla off U.S. 410.

# Whatcom County

Bellingham, Gamwell House, 1001 18th Street

Bellingham, Pickett House, 910 Bancroft Street

Bellingham, Whatcom Museum of History and Art, 121 Prospect Street.

# Whitman County

Colfax, Perkins House, North 623 Perkins,

#### WEST VIRGINIA

#### Barbour County

Philippi, Philippi Covered Bridge, Mala Street, at the junction of U.S. 250 and 119.

# Berkeley County

Martinsburg. Boydville, 601 South Queen Street.

Martinsburg, Stephen, Adam, House, 309 East John Street.

#### Brooke County

Bethany, Old Main, Bethany College, Bethany College campus.
Bethany vicinity, Campbell, Alexander, Man-

sion, east of Bethany on West Virginia 67.

#### Cabell County

Huntington, Harvey House, 1305 Third Avenue.

#### Greenbrier County

Lewisburg, Old Stone Church (Presbyterian). Church and Foster Streets.

Lewisburg, Supreme Court Library Building (Greenbrier County Library and Museum), U.S. 60 west and Courtney Drive.

Harpers Ferry, Harpers Ferry National Historical Park (also in Washington County,

Shepherdstown, Shepherd's Mill, High Street.

# Kanawha County

Charleston, Craik-Patton House (Elm Grove), 1316 Lee Street

Dunbar, Dutch Hollow Wine Cellars, Dutch Hollow Road.

South Charleston, South Charleston Mound (Criel Mound), in a triangle formed by Oakes, MacCorkle, and Seventh Avenues.

## Lewis County

Jackson Mill vicinity, Jackson's Mill, east of Jackson Mill on Route 1 (Route 12).

# Marshall County

Moundsville, \*Grave Creek Mound, Tomlinson and Ninth Streets.

# Mason County

Point Pleasant vicinity, Point Pleasant Baltleground, confluence of the Ohio and Kanawha Rivers.

# Mineral County

Fort Ashby, Fort Ashby, South Street.

Monongalia County

Cheat Neck vicinity, Henry Clay Furnace, southeast of Cheat Neck in Cooper's Rock

Morgantown, The Old Stone House, Chestnut

Morgantown, Wade, Alexander, House, 256 Prairie Street.

# Monroe County

Sweet Springs, Old Sweet Springs, West Virginia 3, 0.5 mile from the Virginia line.

#### Morgan County

Chesapeake and Ohio Canal National Monument (see Allegany County, Md.).

#### Ohio County

Wheeling Independence Hall, 16th and Market Streets.

Wheeling, Wheeling Suspension Brid Monument Place and Kruger Street.

Wheeling Suspension Bridge, wheeling, Wheeling Suspension Bridge, across the Ohio River from 10th Street, Wheeling, to Virginia Street, Wheeling Island.

#### Pocahontas County

Droop vicinity, Droop Mountain Battlefield State Park, west side of U.S. 219 between Droop and Hillsboro.

Green Bank vicinity, Reber Radio Telescope, northeast of Green Bank on West Vir-

Hillsboro vicinity, Buck, Pearl, I northeast of Hillsboro on U.S. 219.

## Putnam County

Buffalo, Buffalo Indian Village Site, south-west of Buffalo off U.S. 35.

#### Raleigh County

Beckley, Wildwood (General Alfred Beckley Home), 117 Laurel Terrace.

#### Randolph County

Elkins, Graceland (Henry Gassaway Davis Home), Davis and Elkins College.

# Taylor County

Grafton, Andrew Methodist Church (Mothers' Day Shrine), East Main Street between St. John and Luzader Streets.

#### Tucker County

Pierce vicinity, Fair/ax Stone Historical Monument, northeast of Pierce.

#### Tuler County

Sistersville, Sistersville City Hall, Main and Diamond Streets.

Sistersville, The Wells Inn, 316 Charles Street.

## Wirt County

Burning Springs, Burning Springs Complex, along the north bank of the Kanawha River from the confluence of Burning Springs Run.

# Wood County

Parkersburg vicinity, Blennerhassett Island Historic District, on the Ohio River, 1.7 miles south of Parkersburg.

## WIRCONSIN

# Brown County

Green Bay, Baird Law Office, 2630 South Webster Avenue.

Green Bay, Cotton House, 2632 South Webster Avenue.

Green Bay, East Moravian Church, 512 Moravian Street.

Green Bay, Fort Howard Hospital, northeast corner of Kellogg Street and North Chestnut Avenue.

Green Bay, Fort Howard Officers Quarters, 402 North Chestnut Avenue.

Green Bay, Fort Howard Ward Building, 402 North Chestnut Avenue

Green Bay, Haslewood, 1008 South Monroe Avenue.

Green Bay, Tank Cottage, 10th Avenue and Fifth Street.

# Columbia County

Columbus, Farmers and Merchants Union Bank, 159 West James Street.

Portage, Old Indian Agency House, northeast end of Old Agency House Road near northeast corporate limits of Portage.

Portage vicinity, Fort Winnebago Surgeon's Quarters, 0.1 mile east of the corporate city limits on Wisconsin 33.

#### Crawford County

Prairie du Chien, \*Astor Fur Warehouse, Water Street, St. Feriole Island. Prairie du Chien, \*Brisbois, Michael, House,

Water Street, St. Feriole Island.

Prairie du Chien, \*Dousman Hotel, Water Street, St. Feriole Island.

Prairie du Chien, Rolette House, northeast corner of North Water and Fisher Streets.

Prairie du Chien, \*Second Fort Crawford, bank of the Mississippi River. Prairie du Chien, \*Villa Louis, St. Ferlole

# Dane County

Island,

Madison, Bradley, Harold C., House, 106 North Prospect Avenue. Madison, Camp Randall, Camp Randall

Memorial Park.

Madison, \*North Hall, University of Wisconsin, University of Wisconsin campus.

Madison, Old Synagogue (Shaare Shomain Synagogue), 214 West Washington Avenue. Madison, Pierce, Carrie, House, 424 North Pinckney Street

Madison, State Historical Society of Wisconsin, 816 State Street.

Madison, Wisconsin State Capitol, Capitol Square.

Maple Bluff, \*La Follette, Robert M., Home, 733 Lakewood Boulevard.

#### Door County

Fish Creek vicinity, Eagle Bluff Lighthouse, 3.5 miles north of Fish Creek on Shore Road in Peninsula State Park.

Washington vicinity, Rock Island Historic District, island at northeast tip of Wisconsin, in Lake Michigan.

## Douglas County

Solon Springs vicinity, Brule-St. Croix Por-tage, about 3 miles northeast of Solon Springs in Brule River State Forest.

## Fond Du Lac County

Fond Du Lac, Octagon House, 276 Linden Street.

# Grant County

Cassville vicinity, Stonefield, 2.5 miles west of Cassville, on County Route VV. Platteville, Mitchell-Rountree House, Jewett

and Lancaster Streets.

## Iowa County

Dodgeville, Iowa County Courthouses, northwest corner of Iowa and Chapel Streets Mineral Point, Mineral Point Hill, on Wis-

consin 23. Mineral Point, Mineral Point Historic District, within a rectangle the coordinates of which are on the northwest latitude 42"-52'22" N., longitude 90"11'29" W.; on the northeast latitude 42"52'22" N., longitude 90°8'44" W; on the southeast 42°51'26" N, longitude 90°9'44" W; on the southwest 42°51'26" N, longitude 90°11'29" W. Mineral Point, Pendarvis, 114 Shake Rag Street.

Jefferson County

Fort Atkinson, May, Eli House (Site of Fort Koshkonong), 407 East Milwaukee Avenue, Fort Atkinson, Panther Intaglio Effigy Mound, on Wisconsin 106 at west corporate

city limits.

Lake Mills vicinity, \*Aztalan, near Lake Mills on Wisconsin 89, Aztalan State Park. Watertown, First Kindergarten, 919 Charles

Street. Watertown, Octagon House, 919 Charles Street.

## La Crosse County

West Salem, \*Garland, Hamlin, House, 357 West Garland Street.

# Lafayette County

Belmont vicinity, First Capitol, 3 miles north and I mile west of Belmont.

New Diggings, St. Augustine Church, just off County Route W.

#### Marinette County

Peshtigo, Peshtigo Fire Cemetery, Oconto Avenue between Peck and Ellis Avenues,

#### Milwaukee County

Greendale, Curtain, Jeremiah, House, 8685

West Grange Avenue.

Milwaukee, Bogk, Frederick C., House, 2420

North Terrace Avenue.

Milwaukee, Church, Benjamin, House, Parkway Drive, Estabrook Park.
Milwaukee, Holy Trinity Roman Catholic Church, 605 South Fourth Street.

Milwaukee, Pabst Theater, 144 East Wells

Wauwatosa, Damon House, 2107 North Wauwatosa Avenue,

#### Oconto County

Oconto, \*Oconto Site, Copper Culture State Park.

#### Outagamie County

Kaukauna, Grignon, Charles A., House, Augustine Street.

#### Rock County

Janesville, Lincoln-Tallman House, 440 North Jackson Street.

Milton, Milton House, 18 South Janesville Street.

#### Sauk County

Baraboo, \*Ringling Brothers Circus Headquarters, Ringlingville, bounded roughly by Water Street on the north, Briar Street on the east, Lynn Street on the south, and East Street on the west,

#### Sheboygan County

Greenbush, Wade, Sylvanus, House, Inter-section of Wisconsin 23 and Kettle Moraine Drive in Old Wade House State Park.

## Walworth County

Elkhorn, Webster, Joseph P., House, 9 East Rockwell Street.

## Washington County

West Bend vicinity, Lizard Mound State Park, 3 miles northeast of West Bend on Wisconsin 144, then 0.33 mile east on County Route A.

## Waukesha County

Delafield, Hawks Inn, 428 Wells Street. Delafield, St. John Chrysostom Church, 1111 Genesee Street.

Nashotah vicinity, Chapel of St. Mary the Virgin, 1 mile south and 1 mile west of Nashotah on Nashotah House Road.

# WYOMING

# Albany County

Laramie, Ivinson Mansion and Grounds, lots 1-8, block 178.

Sherman vicinity, The Ames Monument, north west of Sherman, NE 1/4 NW 1/4 sec. 6, T. 13 N., R. 71 W.

# Big Horn County

Kane vicinity, \*Medicine Wheel (Indian site), just north of U.S. 14 alternate, about 15 miles east of Kane.

# Carbon County

Elk Mountain vicinity, Fort Halleck, NW 1/4 NE 1/4 NE 1/4 sec. 20, T. 20 N., R. 18 W. Rawlins vicinity, Bridger's Pass, SE 1/4 NW 1/4 sec. 8, T. 18 N., R. 89 W.

Fort Fred Steele vicinity, Fort Fred Steele, on North Platte River at point of Union Pacific Railroad crossing.

Independence Rock vicinity. \*Sun, Tom, Ranch, 6 miles west of Independence Rock on Wyoming 220 (also in Natrona County). Saratoga vicinity, Platte River Crossing (Bennett's Crossing), 17 miles west of Saratoga, SE½ sec. 33, T. 19 N., R. 85 W.

#### Converse County

Glenrock vicinity, Glenrock Buffalo Jump, about 2 miles west of Glenrock Interchange on Int. 25.

Douglas vicinity, Fort Fetterman, W\2SE\4 E\2SW\4 sec. 10, and NE\4NE\4 sec. 15, T. 33 N., R. 72 W.

# Fremont County

Ethete, St. Michael's Mission.

Fort Washakie, Fort Washakie, on U.S. 287. Moneta vicinity, Castle Gardens Petroglyph Site, c. 28 miles south of Moneta on U.S. 20-20.

South Pass City, South Pass City, sec. 20, T. 29 N., R. 100 W.

South Pass City vicinity, \*South Pass, 10 miles southwest of South Pass City on Wyoming 28.

Union Pass, on Continental Divide, 12 miles west-southwest of Wind River Ranger Station, Shoshone National Forest; 16 miles north-northeast of Kendall Ranger Station, Bridger National Forest; 20 miles east-southeast of Goose Wing Ranger Station, Teton National Forest.

#### Goshen County

Lusk vicinity, Cheyenne-Black Hills Stage Route and Rawhide Buttes and Running Water Stage Stations, 1 mile west of Lusk to c. 15 miles southwest of Lusk (includes both stage stations)\* (also in Niobrara County).

Fort Laramie vicinity, Fort Laramie National Historic Site, 3 miles southwest of Fort Laramie.

# Hot Springs County

Thermopol vicinity, Woodruff Cabin Site, 26 miles northwest of Thermopolis, 18 miles went on County Route 0900 from intersection with Wyoming 120.

# Johnson County

Story vicinity, \*Fort Phil Kearny and Associated Sites, on secondary road west of U.S. 87.

Sussex vicinity, Fort Reno, SE \SE \NW \\ sec. 33, T. 45 N., R. 78 W.

#### Laramie County

Cheyenne, Baker, Jim, Cabin, Frontier Park. Cheyenne, Governor's Mansion, 300 East 21st Street.

Cheyenne, St. Mark's Episcopal Church, 1908 Central Avenue.

Cheyenne vicinity, Francis E. Warren Air Force Base, bounds against the west side of Cheyenne, the two are roughly separated by Interstate 25.

#### Lincoln County

La Barge vicinity, Names Hill, on the Green River, 5 miles south of La Barge, just west of U.S. 189.

#### Natrona County

Casper, Fort Casper, 14 Fort Casper Road.
Casper vicinity, \*Independence Rock, 60
miles southwest of Casper on Wyoming
220.

Casper vicinity, Pathfinder Dam, 45 miles southwest of Casper.

\*Sun, Tom, Ranch (see Carbon County).

# Niobrara County

Cheyenne-Black Hills State Route and Rawhides Buttes and Running Water Stage Stations (see Goshen County).

Van Tassell, Ferdinand Branstetter Post No. 1, American Legion, lots 1 and 2, block 8, sec. 17, T. 31 N., R. 60 W.

#### Park County

Cody vicinity, Buffalo Bill Dam (Shoshone Dam), 7 miles west of Cody.

Cody vicinity, \*Horner Site, 4 miles northeast of Cody on U.S. 20.

Wapiti vicinity, \*Wapiti Ranger Station, Shoshone National Forest,

## Platte County

Chugwater, \*Swan Land and Cattle Company Headquarters, east side of Chugwater.

Guernsey vicinity, \*Oregon Trail Ruts, south side of the North Platte River, 0.5 mis south of Guernsey.

Guernsey vicinity, Register Cliff, NWWNW, sec. 7, T. 26 N., R. 65 W.

#### Sheridan County

Ranchester, Connor Battlefield (Tonger River Battlefield), City Park on the Tonger River.

Sheridan, \*Sheridan Inn, Broadway and Pifth Street.

Sheridan, Trail End, 400 Clarendon Avenue.

## Sublette County

Big Piney vicinity, Wardell Buffelo Trop, 6 miles east and 2 miles north of Big Piner. Daniel vicinity, Father De Smet's Prairie Mass Site, SigSEig sec. 36, T. 34 N. R. 111 W.

Daniel vicinity, \*Upper Green River Rendezvous Site, on Green River above and below Daniel.

Pinedale vicinity, Fort Bonneville, NEMNEW, sec. 30, T. 34 N., R. 111 W.

Union Pass (see Fremont County).

#### Sweetwater County

Granger, Granger Stage Station, NW\\NW\\ NE\\\\\\_\ sec. 32, T. 19 N., R. 111 W. Green River, \*Expedition Island.

Rock Springs vicinity, Point of Rocks Stap Station, SW1/SW1/4 sec. 27, T. 20 N. 2. 101 W.

#### Teton County

P

Jackson vicinity, Miller Cabin, c. 3 miles est of Jackson's central square, along Main Street; follow northeast fork of road for 1 mile beyond city limits.

Moose, Menor's Ferry, on the Snake River.

#### Uinta County

Fort Bridger vicinity, Fort Bridger, on Black's
Fork of the Green River near town of Fort
Bridger.

Hilliard vicinity, Piedmont Charcoal Kint, 14 miles northeast of Hilliard, NW148W1 sec. 4, T. 14 N., R. 117 W.

## Weston County

Newcastle vicinity, Jenney Stockade, NEW NW 1/4 sec. 7, T. 44 N., R. 60 W.

[FR Doc.73-3477 Filed 2-27-73;8:45 am]

# CUMULATIVE LIST OF PARTS AFFECTED-FEBRUARY

The following numerical guide is a list of parts of each title of the Code of Federal Regulations affected by documents published to date during February.

3 CFR	Page	7 CFR—Continued Pag	te   9 CFR—Continued Page
PROCLAMATIONS:		1043 464	9 PROPOSED RULES:
2929 (see Proc. 4189)	4935	1049 329	9 11 4408
3044 (suspended by Proc.		1062 477	1 113 3987
4188)		1065 525	5 307 3988
3140 (see Proc. 4189)		1120 438	
3279 (amended by EO 11703)_		1421 525	1 10 CFR
(Superseded in part by OI		1800515 1801477	A COST CANADA
Reg. 1, Rev. 5, Admt. 53) _ 3822 (amended by Proc. 4189) _		1804 450	0 503955, 4385
3964 (see Proc. 4189)		18223954, 438	3 733038,5237
4180 (suspended by Proc.	1000	1890s 395	
4188)	4497	PROPOSED RULES:	PROPOSED RULES:
4186	3503	The state of the s	30 4951
4187		52 319	40
4188	4497	210440	
4189	4930	225467	70 3075, 3077, 4351, 5262
EXECUTIVE ORDER:		245 440	0   13 3080, 3082
11703	3579	271 398	9 140 3336
PRESIDENTIAL DOCUMENTS OTHER		711 398	6 170 4272
THAN PROCLAMATIONS AND		719 440	7 12 CFR
EXECUTIVE ORDERS:		722 440	7 2113585, 4571
Memorandum of Feb. 1, 1973	5235	728	
4 CFR		775 440	7 221 5237
331	4000	780 307	303 4571, 4572
400	4237 E210	905 497	9   523 4575
404	5318	929 398	5   584 3039
	0010	947 440	7 7013586, 4749, 5341
5 CFR		980 426	
213	3037,	10363064, 517	
3187, 3584, 4313, 4499, 4569,	5256	1062 434 1079 434	- 1 AV 1 0600
0/4	3390	1099 467	
Proposed Rules:		11033069, 477	200
900	4981	14213607, 440	8 669 9507
6 CFR		1446 440	563b 3527
130 3187,	4000	1464	571 3527
PROPOSED RULES:	, 4238	17003988, 477	7224415
130		17014581, 497 1816351	740
130	3202	1890	13 CFR
7 CFR		1890s 398	
31	2051	Manager Control of the Control of th	
	3951	8 CFR	107 (2 documents) 4518, 4519
50 3390,	4762	204 318	121 3413
54	3188	238 318	14 CFR
70	4381	299 318	37 3587, 4660
301	3188	316a 318	
319 3393,	3396	499 318	43 3587, 4660
34	5340	9 CFR	61 3156
	2051		71 3040.
2202 2206	4900	76 3309, 3397, 4313, 4383, 4937–4938 78 3397, 4938	
The state of the s	2200	82 3585, 431	
		92 450	
811	5340	94 438	3589 4241 4388 4710
857	5254	201 4384	91 3156
9073396,	3604	307 3189	93 4335
307	6005	316 4384	95 3310, 3311
		317	
911 3189, 3298, 3954, 4570,	4941	350 3189	1034389 1354660
		355 3189	
70.	4208	381 3189	310 5152
1940	5151	445	400 4389
	4049	447 3038	1204 4575


14 CED Continued Days	19 CFR Page	22 CED
14 CFR—Continued Page	19 CFR Page	23 CFR Page
PROPOSED RULES:	14507, 4508	21 5242
653410	44750, 5175	24 CFR
71 3200,	63595, 5175	42 5168
3201, 3525, 3610, 3611, 4270, 4348-	9 5175	1914 3404, 3405, 3581, 3582, 4668, 4963
4350, 4414, 4716, 4717, 4775, 4776,	104390, 5175	1915 3583, 4669, 4954
4980, 4981, 5182, 5259, 5260, 5350	11 5175	19304508
75 4981	223192, 4750	19314508
93 4717	23 5175	1932 4568
107 5260	25 4750	1934 3313
141 4046	123 5176	
207 3995	148 5175	25 CFR
212 3995	153 5175	PROPOSED RULES:
378 3995	Decreer Pures	112402
AT AFR	PROPOSED RULES:	
15 CFR	1 3334	26 CFR
PROPOSED RULES:	8 4515	1 3040,
7 3608	12 4261	3189, 3598, 4253, 4255, 4257-4259
304263	133 4515	3
Westerness Anne Control Control 1200	The second secon	533314, 4324, 4577
16 CFR	20 CFR	147 3040
	238 3596	3014258, 5171
13 3398–3400,	4043596, 3597	601 4954
3957, 3958, 4245, 4661, 4944, 5156-	405 3597	PROPOSED RULES:
5160	410 3597	1 3334, 3985, 4337, 4341
425 4896	422 3597	
600 4945	625 5342	28 CFR
Decreer During	A CONTRACTOR OF THE CONTRACTOR	164391, 4952
PROPOSED RULES:	PROPOSED RULES:	17 3566
256 5351	401 3608	NAME OF TAXABLE PARTY OF TAXABLE PARTY.
	4043609, 5182	29 CFR
17 CFR	101 5005, 5102	70 3192
200 3590, 3591, 3959	0.000	102 3961
2403591, 3902, 4315, 4401	21 CFR	4604508
2413391, 3902, 4315, 4401	24512, 4750	1902 4669
2704315	33401, 5168	1910 3598
2754315	194710	1952 3041
210 4310	373959	1977 4577
PROPOSED RULES:	1214390, 5241, 5342, 5343	PROPOSED RULES:
The state of the s	128b 3402, 3961	19104979
14346	130 4249, 4576	19184516
230 4353, 4417, 4993	131 5168	19524412
240 3100, 3339, 4353, 4994	135a3040	1004
270 5194	135b 4318	30 CFR
	135c 3192,	70 4393
18 CFR	3402, 4250, 4251, 4318, 4665, 5168	753406, 3407, 4394, 4974
14245	135e 3309, 3402, 4390, 4665, 5241	Charles and the contract of th
23401	135g3402, 4251, 5242	31 CFR
33401, 4245	138 5343	103 3508
385161	141 4318	205
113401	144 3507	316
323401	148r 4318	Proposed Rules:
333401	149b3402, 4251	514918
34 3401	150g 3403	
353401	191 4666	32 CFR
36 3401	273 3598, 4319	100
453401	295 3403, 3598, 4512	400
1014247, 4948	308 4514	004
104 4949		
141 4248, 4950	PROPOSED RULES:	
159 3401	1 3523	940 3961 4577
201 4248, 4950	18 4347	9404577 14723598
2044952	19 4347	1641 3590
2604245, 4249, 4952	141 4348	December Desemble
306 3591	273 5258	300
801 4662	278 5349	14603413
	295 3989, 3990	
PROPOSED RULES:	301 3195	32A CFR
2 5194		Ch. X: 4050 4711
3 4779	22 CFR	9407 4200, 214
35 4275		OI Reg. 1 359/
154 4415	41 4576	Day of December
201 4415	51 4667	PROPOSED RULES:
260415, 4779	86 4252	Ch. X: 3600, 398
420 4517	207 3507	OI Reg. 1 3600, 398

## 42 

0,

22 CER Page	41 CFR—Continued Page	46 CFR—Continued Page
33 CFR Page 117	60-40	PROPOSED RULES—Continued
127	60-50	5363412, 4779
209	101-4	5444982
Proposed Rules:	101-26 3964	
	101-32 5337	47 CFR
117 4269	101-42 3046	0 4577
401 3087, 4518	101-43 3046	1 3982
35 CFR	101-44 3046	13
61	101-45	3388, 3983, 4331, 4578, 5249, 5251,
101 3963		5252
123 3963.	PROPOSED RULES:	97 4577
36 CFR	3-4 3072	PROPOSED RULES:
	8-35267	1 3336
7	8-16	2 4353
231	60-2 3071	15 5262
	60-3 4413	25 4581
PROPOSED RULES:		63 3995
2	42 CFR	73
4	54b 4715	5263
74405, 5257 2214675	Proposed Rules:	893338, 4353
3273051, 4716	374263, 4268	91 3338
	51a 3991	93 3338
37 CFR	200 3991	49 CFR
201 3045	43 CFR	(400) (50 (50)
3045	18 3385, 4978	1
PROPOSED RULES:		172 5293
1 4581	PUBLIC LAND ORDERS:	1734397, 5307
2	53203194, 5338	174 4332, 4399, 5313
COLUMN ASSESSMENT OF THE PARTY	5328 3601	175 4332, 4399, 5314
38 CFR	PROPOSED RULES	176 5314
3 4511	2070 4403	177 4399, 5314
Proposed Rules:	6250 4403	192 4760
3 3202	6290 4403	3934332 3953984, 4511
21 4522, 5267	45 CFR	5713047, 3331, 3601, 4399, 5338
	185 3450	5754400, 5338
39 CFR	11003981	1003 3389
362 3599	1105 3511	1033 3332,
3001 3510, 4324, 4750, 4753		3333, 3512, 3514, 4401, 4667, 5173,
40 CFR	PROPOSED RULES:	11503389
35 5329	190 3228	1206 3602
9500	220 4608	1207 3602
3045	2214608 2224608	1240 3602
3311, 4330, 4394, 4670, 5245, 5336,	226 4608	1249 3602
5337	233 3200	1311 3389
PROPOSED RULES:		Proposed Rules:
51	46 CFR	172 4270
3085, 3526, 4518	1463981, 4394, 5173	173 4270
00	1605338 206538	178 4270
5038	206	3913364 3933412
A975 A710	548	5713201, 4776, 5261
201	PROPOSED RULES:	SAME THE SECOND STREET, AND ADDRESS OF T
3087		50 CFR
41 CFR	35 4516	28 3047, 3515, 3603, 4512, 5339
1-15 3-1 4753	564516	33 3047, 3390, 4512, 4762, 4978, 5175
3-1 4753 5A-1 4667	74	250 4670
\$\lambda_1 \\ \frac{50}{5246}	111414	PROPOSED RULES:
8-1 5246 15-1 4511	191 4516	28 4405
15-1 4511 3964	5313412	240 3517
FEDERA	I DECISTED PACES AND DATES	DIIADY
Pages	L REGISTER PAGES AND DATES-FEB	KOAKT
White the same of	Pages Date	
3031-3179 Feb. 1	3945-4229 Feb. 9	4643-4701 Feb. 20
3181-3285 Feb. 1 3287-3377 2	4231-430612	4703-4742 21
3287-3377	4307-4373 13	4743-4928
3379-3496	4375-449014	4929-514423
3497-3570 6 3571-3943 7	4404 4400	5145-522826
3571-3943		5229-5322 27
9.1	4563-4641	5323-5447 28

# Invaluable Reference Tool





# 1972/73 Edition

This guidebook provides information about significant programs and functions of the U.S. Government agencies, and identifies key officials in each agency.

Included with most agency statements are "Sources of Information" sections which give helpful information on:

- Employment
- Contracting with the Federal Government
- Environmental programs
- Small business opportunities
- Federal publications
- Speakers and films available to civic and educational groups

This handbook is a "must" for teachers, students, librarians, researchers, businessmen, and lawyers who need current official information about the U.S. Government.

\$3.00 per copy.
Paperbound, with charts

MAIL ORDER FORM To:		
Superintendent of Docume	nts, Government Printing Office, Washington, D.C. 20402	For Use of Supt. Docs.
copies of the	check, money order, or Supt. of Documents coupons). Please send me UNITED STATES GOVERNMENT ORGANIZATION MANUAL, 1972/73, at b. GS 4.109:972) (Stock No. 2203-0035)	Enclosed
Please charge this order to my Deposit Account	Name	Refund
	Street address	Coupon refund
	City and State 7IP Code	Postage